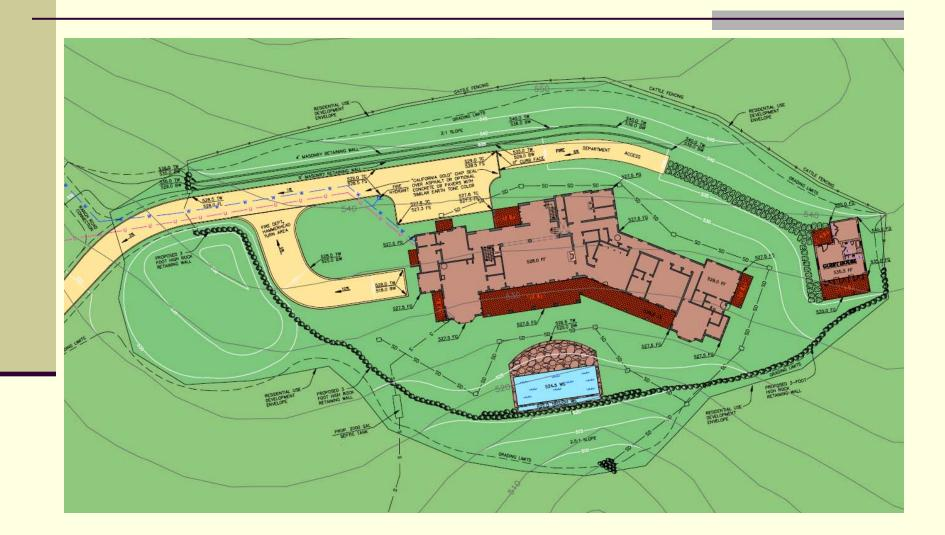


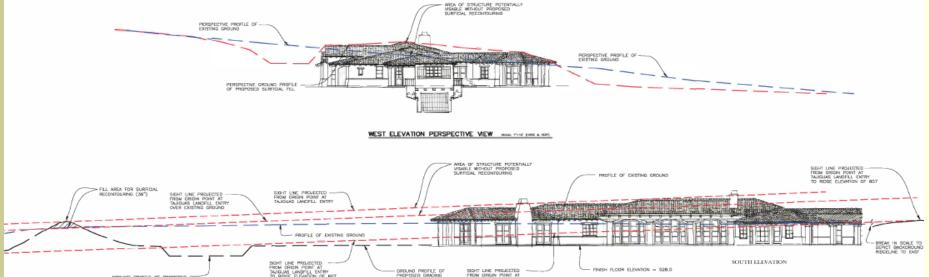
Planning Commission Site Plan



Consensus Project Site Plan



Viewshed Analysis



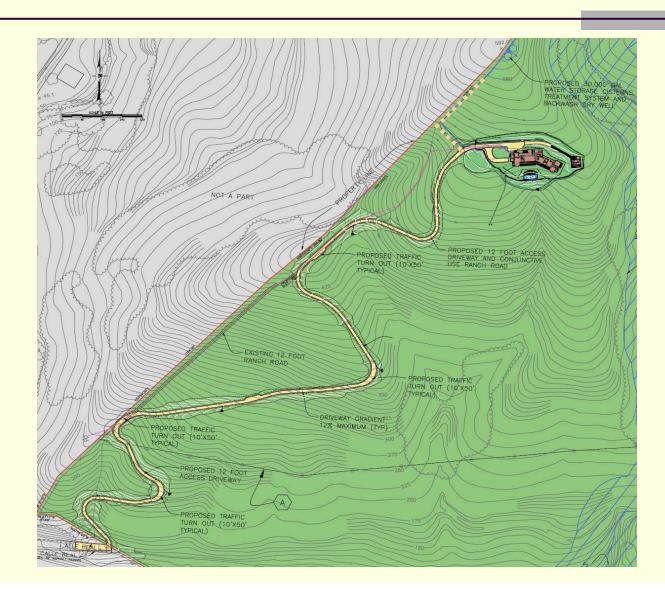
SIGHT LINE PROJECTED -----FROM CIRIGIN POINT AT TAJIGUAS LANDFILL ENTRY TO REDGE ELEVATION OF 807 OROUND PROFILE OF PROPOSED GRADING GROUND PROFILE OF PROPOSED GRADING FOR DRIVEWAY RAMP FOR UNDER-STRUCTURE PARKING SIGHT LINE SECTION 10410 (******* (*042 & *874)



Architectural Elevations

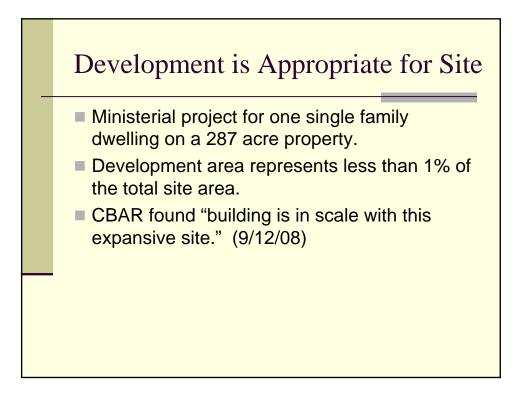


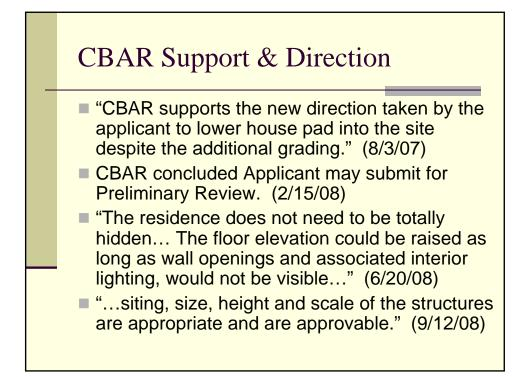
Conjunctive Use Access Road

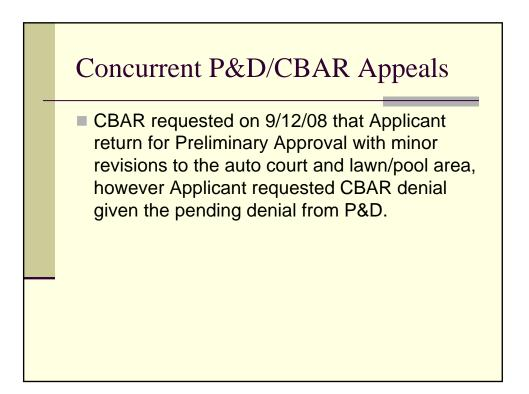


Policy Consistency

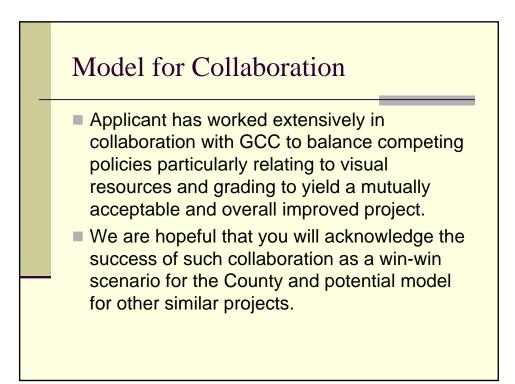
- As currently sited and designed the Consensus Project can be found to be in conformity with all applicable policies of the Coastal Act and Comprehensive Plan relating to visual resources, preservation of natural landforms and minimization of grading.
- Residential development envelope was approved by the APAC on 5-9-08.
- Project is statutorily exempt from CEQA.







	Lot X	Lot H
Residence	8,680	8,761
Garage/Basement	4,389	870
Guest House	800	794
Cabana	N/A	434
Grading House	11,900 cy Cut	12,000 cy Cut
	2,500 cy Fill	8,400 cy Fill
Grading Road	7,000 cy Cut	6,000 cy Cut
	7,500 cy Fill	1,000 cy Fill





- Defer action on requested Appeal.
- Send Consensus Project back to CBAR for potentially further refinements.
- Direct Staff to meaningfully review the Consensus Project.
- Consensus Project to return to Board once the CBAR process is complete.