County of Santa Barbara - Board of Supervisors Item No. 4 ESB02, Case No. 09CDP-0052

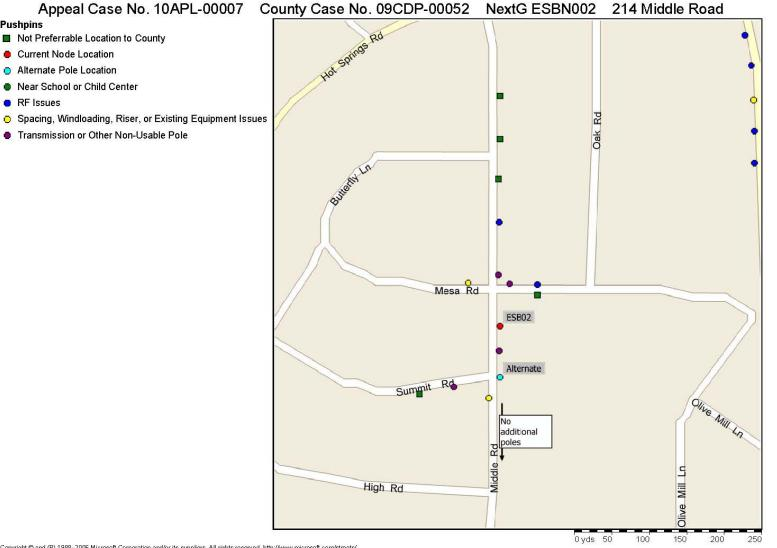
Current Node Location Alternate Pole Location Near School or Child Center

Not Preferrable Location to County

• Transmission or Other Non-Usable Pole

Pushpins

RF Issues



MMM

ESB02

Copyright © and (P) 1988–2006 Microsoft Corporation and/or its suppliers. All rights reserved. http://www.microsoft.com/streets/ Pontons © 1990–2006 InstallShield Software Corporation. All rights reserved. Certain mapping and direction data © 2005 NAVTEQ. All rights reserved. The Data for areas of Canada includes information taken with permission from Canada and untrities, including: © Her Majext the Queen in Right of Canada, © Queen's Printer for Ortario. NAVTEQ on ROATEQ on BOATEQ on Part ademarks of NAVTEQ. © 2005 Tele Atlas North America, Inc. All rights reserved. Tele Atlas and Tele Atlas North America are trademarks of Tele Atlas, Inc.



ESB02 Pictures











County of Santa Barbara - Board of Supervisors Item No. 4 ESB03, Case No. 09LUP-00381

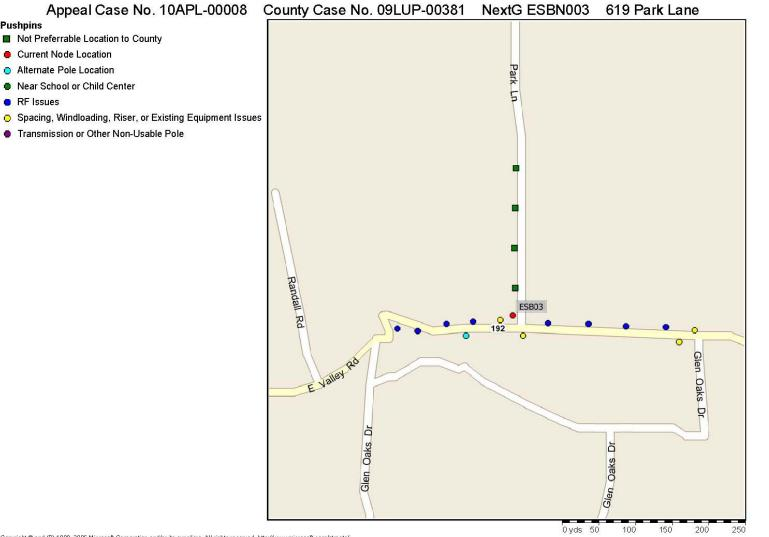


Current Node Location

Alternate Pole Location

Pushpins

RF Issues



ESB03


Copyright © and (P) 1988–2006 Microsoft Corporation and/or its suppliers. All rights reserved. http://www.microsoft.com/streets/ Portions © 1990–2006 InstallShield Software Corporation. All rights reserved. Certain mapping and direction data © 2005 NAVTEQ. All rights reserved. The Data for areas of Canada includes information taken with permission from Canadian authorities, including: © Her Majesty the Queen in Right of Canada, © Queen's Printer for Ontario. NAVTEQ and NAVTEQ ON BOARD are trademarks of NAVTEQ. © 2005 Tele Atlas North America, Inc. All rights reserved. Tele Atlas and Tele Atlas North America are trademarks of Tele Atlas, Inc.



ESB03 Pictures



Alternate is closer to a residence









County of Santa Barbara - Board of Supervisors Item No. 4 ESB06, Case No. 09CDP-00053



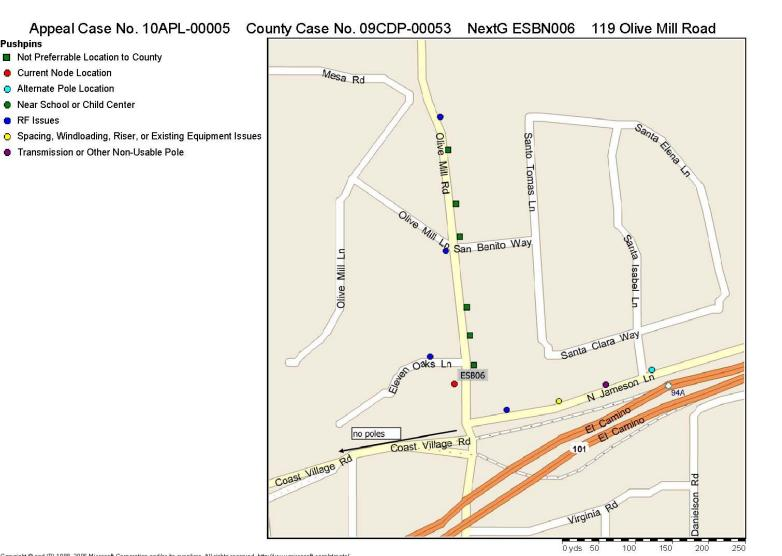
Not Preferrable Location to County

Transmission or Other Non-Usable Pole

Current Node Location Alternate Pole Location Near School or Child Center

Pushpins

RF Issues



ESB06

Copyright © and (P) 1988–2006 Microsoft Corporation and/or its suppliers. All rights reserved. http://www.microsoft.com/streets/ Portions © 1990–2006 InstallShield Software Corporation. All rights reserved. Certain mapping and direction data © 2005 NAVTEQ. All rights reserved. The Data for areas of Canada includes information taken with permission from Canadian authorities, including: © Her Majesty the Queen in Right of Canada, © Queen's Printer for Ortario. NAVTEQ and NAVTEQ ON BOARD are trademarks of NAVTEQ. © 2005 Tele Atlas North America, Inc. All rights reserved. Tele Atlas and Tele Atlas Atlas and Tele Atlas Atlas Atlas Atlas and Tele Atlas Atlas



ESB06 Pictures









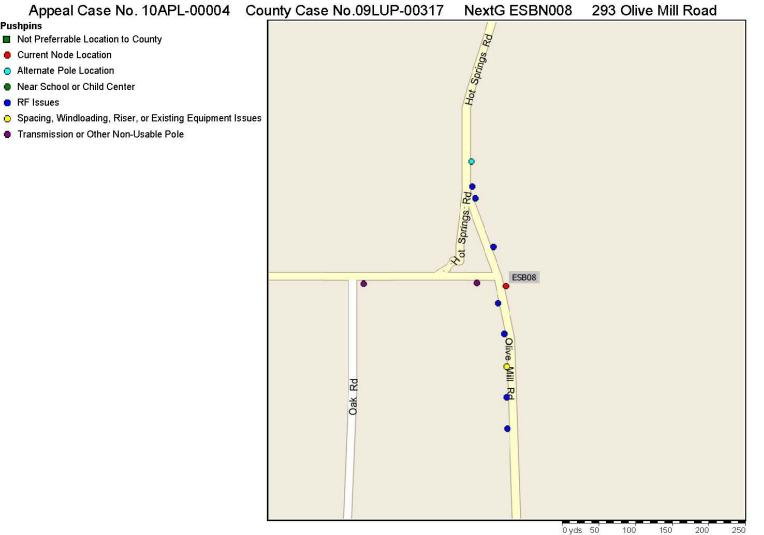
ESB06 Photosim



County of Santa Barbara - Board of Supervisors Item No. 4 ESB08, Case No. 09CDP-00317



Pushpins



W

ESB08

Copyright © and (P) 1988–2006 Microsoft Corporation and/or its suppliers. All rights reserved. http://www.microsoft.com/streets/ Portions © 1990–2006 InstallShield Software Corporation. All rights reserved. Certain mapping and direction data © 2005 NAVTEQ. All rights reserved. The Data for areas of Canada includes information taken with permission from Canadian authorities, including: © Her Majesty the Queen in Right of Canada, © Queen's Printer for Ontario. NAVTEQ and NAVTEQ ON BOARD are trademarks of NAVTEQ. © 2005 Tele Atlas North America, Inc. All rights reserved. Tele Atlas and Tele Atlas North America, Inc.



ESB08 Pictures






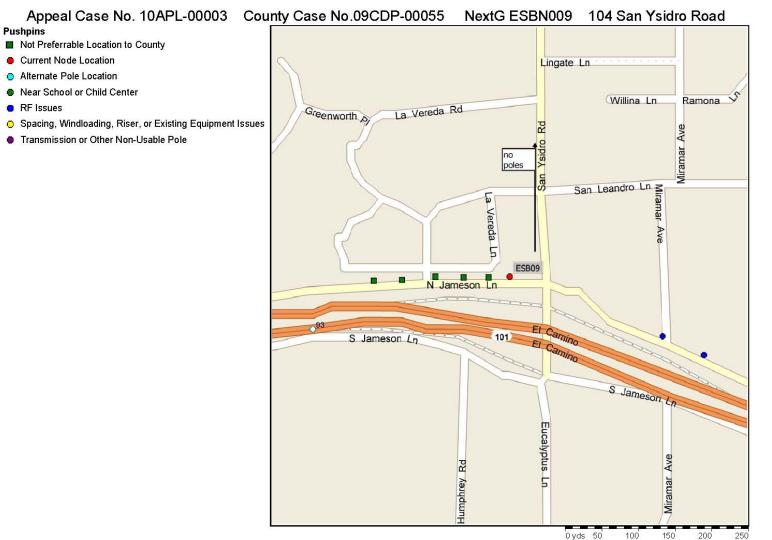
Alternate at front entrance of Casa Dorinda Retirement Residence



ESB08 Photosim



County of Santa Barbara - Board of Supervisors Item No. 4 ESB09, Case No. 09CDP-00055




ESB09


Copyright © and (P) 1986–2006 Microsoft Corporation and/or its suppliers. All rights reserved, http://www.microsoft.com/streets/ Pontions © 1990–2006 InstallShield Software Corporation. All rights reserved. Certain mapping and direction data © 2005 IAVTEO. All rights reserved. The Data for areas of Canada includes information taken with permission from Canadian authorities, and including. @ How is the provide the served. The Data for areas of Canada includes information taken with permission from Canadian authorities, and including. @ How is provided to Oration. ANVTEO and NAVTEO NO NBOARD are trademarks of NAVTEO. © 2005 Tele Atlas North America, Inc. All rights reserved. Tele Atlas and Tele Atlas North America, and trademarks of Tele Atlas, Inc.



ESB09 Pictures



All viable alternatives are closer to residences





ESB09 Photosim

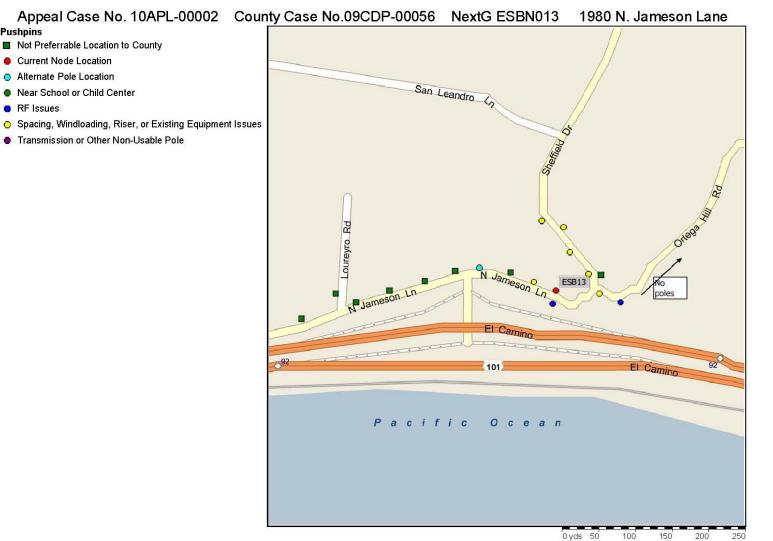


County of Santa Barbara - Board of Supervisors Item No. 4 ESB13, Case No. 09CDP-00056



Pushpins

RF Issues




ESB13

Copyright © and (P) 1988–2006 Microsoft Corporation and/or its suppliers. All rights reserved. http://www.microsoft.com/streets/ Portions © 1990–2006 InstallShield Software Corporation. All rights reserved. Certain mapping and direction data © 2005 NAVTEQ. All rights reserved. The Data for areas of Canada includes information taken with permission from Canadian authorities, including: © Her Majesty the Queen in Right of Canada, © Queen's Printer for Ontario. NAVTEQ and NAVTEQ ON BOARD are trademarks of NAVTEQ. © 2005 Tele Atlas North America, Inc. All rights reserved. Tele Atlas and Tele Atlas North America are trademarks of Tele Atlas, Inc.



ESB13 Pictures







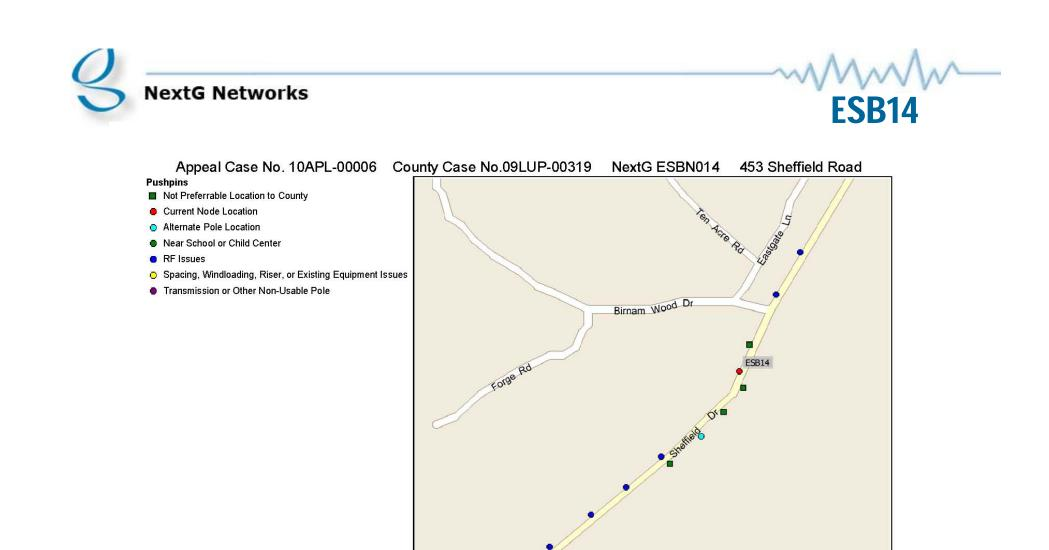
Alternate near entrance to residential community. Vacant area directly behind pole







County of Santa Barbara - Board of Supervisors Item No. 4 ESB14, Case No. 09LUP-00319



Copyright © and (P) 1988–2006 Microsoft Corporation and/or its suppliers. All rights reserved. http://www.microsoft.com/streats/ Portions © 1990–2006 InstalShield Software Corporation. All rights reserved. Certain mapping and direction data © 2005 NAVTEQ. All rights reserved. The Data for areas of Canada includes information taken with permission from Canadian authorities, including: © Her Majesty the Queen in Right of Canada, © Queen's Printer for Ortario. NAVTEQ and NAVTEQ ON BOARD are trademarks of NAVTEQ. © 2005 Tele Atlas North America, Inc. All rights reserved. The Atlas North America, Inc.

0 yds 50







Alternate near equestrian area





