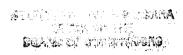


September 4, 2024

RECEIVED

2024 SEP 11 A 8: 50

Santa Barbara Clerk-Recorder PO Box 159 Santa Barbara, CA 93102-0159 Via Certified Mail



. 7

RE: Review and Comment on the Application for Registration of All Saints-by-the-Sea Episcopal Church on the California Register of Historical Resources

To Whom it May Concern,

On behalf of All Saints-by-the-Sea Episcopal Church at 83 Eucalyptus Way, in the community of Montecito, Long Historic Preservation Services, LLC (LHPS) is requesting that the Santa Barbara County (County) Clerk review and comment on the enclosed application package for the California Register of Historical Resources (CRHR), per the instructions provided by the California Office of Historic Preservation (OHP). The church is eligible for listing on the CRHR under Criterion 3 for its architect Arthur B. Benton and his use of the Craftsman style with Gothic Revival elements in ecclesiastical settings. It is also going through the process to be designated a County Historic Landmark. Attached are the California Department of Parks and Recreations (DPR) Series 523 forms for the church with photographs and maps that will comprise part of the application package. Per OHP guidelines we ask for any comments or responses within 90 days. Following 90 days, the package will be forwarded to the OPH for their review. We appreciate your time in reviewing this nomination.

Please reach out with any questions. I can be reached at info@longhps.com or (805) 748-7992.

Sincerely.

Amber Long, M.A.

ambutong

Founder | Principal Architectural Historian Long Historic Preservation Services, LLC

Attachments:

5

All Saints-by-the-Sea Episcopal Church California DPR Forms

State of California — The Resources Agency DEPARTMENT OF PARKS AND RECREATION

Primary # HRI#

PRIMARY RECORD	Trinomial NRHP Status Code					
	Listings v Code	Reviewer	Date			
Page 1 of 6 Resource Name or						
P1. Other Identifiek; 83 Eucalyptus Lane, Monte		Cor	rect address is 80 Eucalyptus			
*P2. Location: a. County: Santa Barbara County b. USGS 7.5' Quad: Santa Barbara D		Lan ☐ Not for Publ	e, Santa Barbara, CA 93108 ication 🛮 Unrestricted ned Santa Barbara Pueblo Lands B.M.			
San Bernardine c. Address: 83 Eucalyptus Lane, Montecite d. UTM: NAD 83, Zone VIII, 358 88 05 e. Other Locational Data: 009-332-011	mEX 3811975.43 I	mN Lane, S	t address is 80 Eucalyptus Santa Barbara, CA 93108			
*P3a. Description: The church is rectangular and the narthex and baptistery. The narthex open south side by the vestry and a small chapel. masonry bell tower set at the northwest corn building. The building's exterior employs a windows, wrought metal, and massive wood elevation is the entrance façade of the building the main front gable roof flanked on its north a recessed entry porch at its base and a belfrechurch and the two recessed wings set off the cross. Wide wood plank fascias sheath the sleaptistery at the centerpoint of the façade is	aligned on a west to s into the nave which The church's picture er of the building, is range of materials, is timbers finished to ng. Its picturesque in by a masonry bell y. A series of steeple e south side of the e- ightly projecting ro	ch extends east to esque massing, co s designed to emplaincluding wood si emulate the appearance is defined tower composed y pitched front gas elevation. The cert of eaves. A semi-	the vestibule at its west end, opening into the sanctuary, which is flanked on its omposed of steeply pitched roofs and a phasize the domestic scale of the hingles, dressed masonry, stained glass earance of hand-hewn beams. The west d by the asymmetry of the elevation with of rectangular sandstone blocks housing able roofs cap the main block of the ntral gable is capped by a Celtic style-circular apse-like projection housing the			
*P3b. Resource Attributes: HP16 (religious build	ing), HP29 (landsca	ape architecture)				
*P4. Resources Present: ⊠ Building □ Structu	re 🗆 Object 🗀 Sit	e 🗆 District 🗆 I	Element of District			
*P5a. Photograph or Drawing:			Description of Photo: All Saints-by- the-Sea Episcopal Church, west elevation, view northeast.			
			Date Constructed/Age and Sources: ☐ Prehistoric ☒ Historic ☐ Both 1900, church and County records			
			Owner and Address: All Saints-by-the-Sea Episcopal Church, 83 Eucalyptus Lane, Santa Barbara, California 93108			
			Recorded By: Post/Hazeltine Associates 2607 Orella Street Santa Barbara, CA 93105			
Historia ror	port door not fi	*P9.	Date Recorded: August 27, 2015			
•	oort does not fi to be historica	Ily "P10."	Survey Type: ⊠ Intensive □ Reconnaissance □ Other be:			
*P11. Report Citation: Post/Hazeltine Associates. 2015. Phase 1-2 Cultural Resources Study, Historic Resources for 83 Eucalyptus Lane (All Saints-By-the-Sea Church), Montecito, California (APN 009-332-009). Prepared for All Saints-By-the-Sea Episcopal Church, Montecito, California.						
	eological Record Station Record	☑ Sketch Map☑ District Reco☑ Rock Art Rec				

12

State of California — The Resources Agency DEPARTMENT OF PARKS AND RECREATION

Primary # HRI #/Trinomial

BUILDING, STRUCTURE, AND OBJECT RECORD

*NRHP Status Code

Page 2 of 6

Resource Name or #: All Saints-By-The-Sea Episcopal Church

B1. Historic Name: All Saints-By-The-Sea Episcopal Church

B2. Common Name: All Saints-By-The-Sea Episcopal Church

B3. Original Use: Church

B4. Present Use: Church

*B5. Architectural Style: Craftsman style with Gothic Revival elements

*B6. Construction History (construction date, alterations, and dates of alterations): Built in 1900.

1900-1910: stained glass windows added

1901: bell added to bell tower

1913: leaded glass windows installed

1914: chancel added to east elevation

1916: wing added to south and east elevations

1921: nave extended with a front facing gable roof and circular stained glass window on north elevation

1941: St. Michael's Chapel built on north elevation 1958/59: building enlarged on north elevation

1987: room was added behind alter on east elevation

⋈ No □ Yes □ Unknown

Original Location:

Historic report does not find the landscape to 'B8. Related Features: designed landscape

be historically significant

By. a. Architect: Arthur B. Benton, later additions by E. Russel Ray, Winsor Soule and Carleton Winslow

b. Builder:

*B10. Significance: Theme: Ecclesiastical Architecture of Arthur Benton Period of Significance: 1900 to 1930 Property Type: Church

Area: Montecito, Santa Barbara County Applicable Criteria: 3/C and Santa

Barbara County Landmark Criteria 2, 3, and 4.

NRHP/CRHR: Criterion 3/C: Arthur Burnett Benton was a renowned architect noted for his stylistic eclecticism that included commissions in the Mission Revival, Craftsman, and Gothic Revival styles. He was noted for his hotel and ecclesiastical projects, most of them completed between his arrival in California in 1891 and his death in Los Angeles in 1927. In contrast to his commercial and residential work, much of it designed in the Mission Revival style, his ecclesiastical projects were conceived primarily in the Craftsman style combined with Gothic Revival style elements; these included, among others, All Saints Episcopal Church in Duarte (1897); All Saints By-the-Sea in Montecito (1900); St. John the Evangelist in Chico ((1904); Holy Trinity in Covina (1910-1911); and Church of the Advent in West Adams (1925-1926). The design of All Saints By-the-Sea Church employs the full range of Craftsman motifs, combined with Gothic Revival style elements exhibited in the best of Benton's ecclesiastical work. The church is an outstanding exemplar of its stylistic type, which combines characteristics of both the Craftsman style and Gothic Revival style. Therefore, as the work of the renowned architect Arthur B. Benton, as well an outstanding example of its stylistic type, the church at 83 Eucalyptus Lane is eligible for listing to the NRHPS under Criterion 3, and the CRHR under Criterion C. (Continued).

B11. Additional Resource Attributes (list attributes and codes): HP16 (religious building), HP29 (landscape architecture)

*B12. References: See continuation sheets.

B13. Remarks: Forms prepared by Long Historic Preservation Services using the evaluation report prepared by Post/Hazeltine Associates. APN in report is incorrect. The correct APN is 009-332-011.

*B14. Evaluator: Pamela Post, Ph.D. and Timothy Hazeltine

Date of Evaluation: August 27, 2015

Correct APN is 009-333-011

Historic report does not find the landscape to be historically significant

State of California — The Resources Agency DEPARTMENT OF PARKS AND RECREATION CONTINUATION SHEET

	Primary #
HRI	#/Trinomial

∇	^~	ntine	uation
\triangle	-0	HUHR	nonsi

U	рd	а	te

Page 3 of 6

Resource Name or #: All Saints-By-The-Sea Episcopal Church

*P3a. Description (continued):

windows. Three narrow lancet-style stained glass windows are set below the apex of the elevation's main front-facing gable. The bell tower is composed of a rectangular masonry base with flared corners, capped by two masonry piers with pyramidal caps that support a Gothic style woof belfry. Set atop a short flight of sandstone steps, the porch's arched opening is sheltered beneath a shallow front-facing gable roof featuring Gothic style wood trusses, supported by timber braces. On the recessed wing, flanking the central gable, a slightly simplified version of this roof type shelters a secondary entrance into the church. This wing is flanked on its south by a shingle-clad recessed wing capped by a front-facing gable roof with a centrally-placed brick chimney. The fenestration includes twelve-over-one wood sash windows.

The north elevation is L-shaped in configuration, with the entry porch and belfry flanked on their east by an extension to the nave added in 1921 that has a front facing gable roof. At its east end the addition is flanked by the remaining section of the original exterior wall of the church, which is capped by a side gable roof. This part of the elevation features a base of sandstone blocks capped by a shingled wall. Fenestration includes a series of stained-glass windows set in arched openings. A circular stained-glass window is set in the gable end of the wing. The east elevation has an irregular footprint composed of the centrally placed sanctuary at the end of the church, flanked on its south by the recessed end of the vestry and on its north by the slightly recessed end of the 1921 addition to church. The entire east elevation is clad in wood shingles. Fenestration is confined to a small entry door accessed through a Gothic style ogee arch opening; set in a slight projection, it comprises the east end of the sanctuary The south elevation is L-shaped and is flanked on its east by a projecting wing built in 1916 housing a study for the rector and a choir room. The nave and aisles of the church are capped by a steeply pitched side-gable roof with stained glass windows set in arched reveals. The choir room and study are capped by a steeply pitched side-gable roof. A porch, capped by a front facing gable roof supported by corbelled wood timbers, shelters a glazed wood paneled door that provides access to the choir room.

In addition to the church the property has several buildings, including the Centennial/Parish House (built 1934; renovated 1998-1999) to the south of the church, the Parish Hall (1929) to the rear (east) of the church and a Sunday School/classroom building (1949) located to the southeast of the church. An asphalt-paved parking area is north of the church, while another paved parking lot is at the southwest corner of the property. The street frontage on Eucalyptus Lane is landscaped with shrubs and lawn. A semi-circular concrete walkway leads from the front of the church to the entry porch. On the north side the walkway is flanked by brick paving that provides access to a parking lot. Informal brick-paved walkways set into expanses of lawn lead around all four sides of the building. A more formal terrace of brick and concrete paving with shallow sandstone walls, extends from the south side of the church to the Parish House. A concrete walkway at the west end of the terrace extends to the sidewalk fronting Eucalyptus Lane. The landscaping off the rear of the property is more informal with expanses of lawn transected by walkways and planter beds. Most of this area is set aside as a recreation area for the church's Sunday School/classroom building. The original landscape, as documented on period postcards and photographs on file in the parish archive and the Montecito History Committee, was very informal in nature with turf, planter beds and stands of eucalyptus trees. Gradually, as the parish's facilities were expanded with the construction of a Rectory, Parish Hall, classrooms and paved parking lots, the grounds' informal landscaping was replaced with a more formal layout featuring walkways, turf, planter beds, and paved terraces. Many of these alterations took place when significant renovations to the church property took place in 1998-1999.

*B10. Significance (continued): County Landmark:

Correct address is 80 Eucalyptus Lane, Santa Barbara, CA 93108

Criterion 2: As an outstanding example of Arthur B. Benton's ecclesiastical designs, the church at 83 Eucalyptus Lane is eligible for listing as a County of Santa Barbara Landmark under Criterion 2.

Criterion 3: The church at 83 Eucalyptus Lane is an example of Craftsman style, designed by an architect of state-wide importance; therefore, it is eligible for listing as a County of Santa Barbara Landmark under Criterion 3.

Criterion 4: The church at 83 Eucalyptus Lane, which exhibits a high level of design and workmanship, is eligible for listing as a County of Santa Barbara Landmark under Criterion 4.

*B12. References (continued)

Published Sources and Professional Reports Consulted:

Andree, Herb and Noel Young. 1975 Santa Barbara Architecture: From Spanish Colonial to Modern, Santa Barbara, Capra Press.

State of California — The Resources Agency DEPARTMENT OF PARKS AND RECREATION CONTINUATION SHEET

Primary # HRI #/Trinomial

□ Continuation

□ Update

Page 4 of 6

Resource Name or #: All Saints-By-The-Sea Episcopal Church

References (continued)

Gebhard, David and Robert Winter. 1977 A Guide to Architecture in Los Angeles & Southern California. Peregrine Smith, Salt Lake City.

Griscom Elaine. 2000 Behind the Hedgerows of Montecito. Fithian Press, Santa Barbara.

Massey, James & Shirley Maxwell. 1998 Arts & Crafts Design in America: A State-By-State Guide. Chronicle Books, San Francisco.

McGee, Marnie, editor. 2000 One Hundred Years: A History of All Saints By-the-Sea Episcopal Church, 1900-2000. Ventura Printing, Montecito.

Myrick, David.

1987 The Days of the Great Estates of Montecito and Santa Barbara: Volume I: From Farms to Estates. 2001, Glendale, California.

1991 The Days of the Great Estates of Montecito and Santa Barbara: Volume II: The Days of the Great Estates. 2001, Glendale, California.

National Park Service.

1995 The Secretary of the Interior's Standards for the Treatment of Historic Properties. Brochure, Preservation Assistance Division, Washington D.C.

1995 Preservation Brief 41: The Seismic Retrofit of Historic Buildings, Keeping Preservation in the Forefront, David W. Look, AIA, Terry Wong, PE, and Sylvia Rose Augustus. In: National Park Service, Preservation Brief Series.

Staats, Phillip H. 1990 California Architecture in Santa Barbara. Architectural Book Publishing Company, Stamford, Connecticut. Reprint of 1929 publication.

The following archives were used in the preparation of this report:

County of Santa Barbara, Hall of Records; County of Santa Barbara Tax Assessor's Office; Montecito Association; Montecito History Committee; Santa Barbara Historical Society, Gledhill Library; University of California, Santa Barbara, University Art Museum, Architecture and Design Collection; University of California, Santa Barbara, Main Library, Map and Imagery Room; University of California, Santa Barbara, Main Library, Special Collections

Maps

Flood Plain Information-Montecito Streams, Vicinity of Montecito, prepared for Santa Barbara County Flood Control and Water Conservation District by the Department of Army, Los Angeles District, Corps of Engineers, Los Angeles County, June 1974.

Sanborn Fire Insurance Maps for Montecito, 1918-1958 U. S. Geodetic Survey Maps, 1870, 1878.

U.S.G.S. Map of Montecito, Quad, 1903.

U. S. Land Commission Map, 1855.

Web Sources Ancestry.com www.missioninnmuseum.com nps.gov

Other Sources

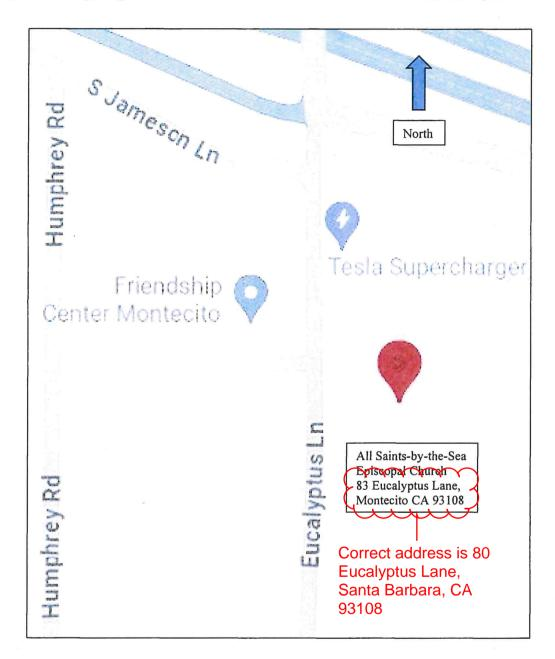
All Saints By-the-Sea Episcopal Parish Archive, 83 Eucalyptus Lane, Montecito, California.

Page 5 of 6

*Resource Name or #: All Saints-By-The-Sea Episcopal Church

*Drawn By: Amber Long, Long Historic Preservation Services

*Date: June 7, 2024



Page 6 of 6

Resource Name or #: All Saints-By-The-Sea Episcopal Church

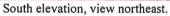


Primary (west) elevation on Eucalyptus Lane, view northeast.




North elevation, view south.








Interior, alter with wood trusses and stained-glass windows.





Interior, stained-glass windows.