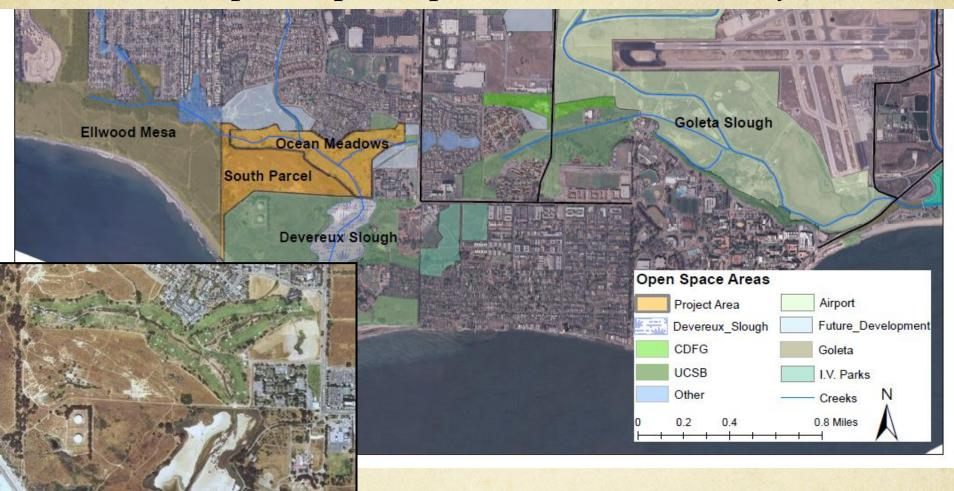
Upper Devereux Slough: North Campus Open Space Restoration Project

Lisa Stratton UCSB- CCBER



North Campus Open Space Restoration Project Site



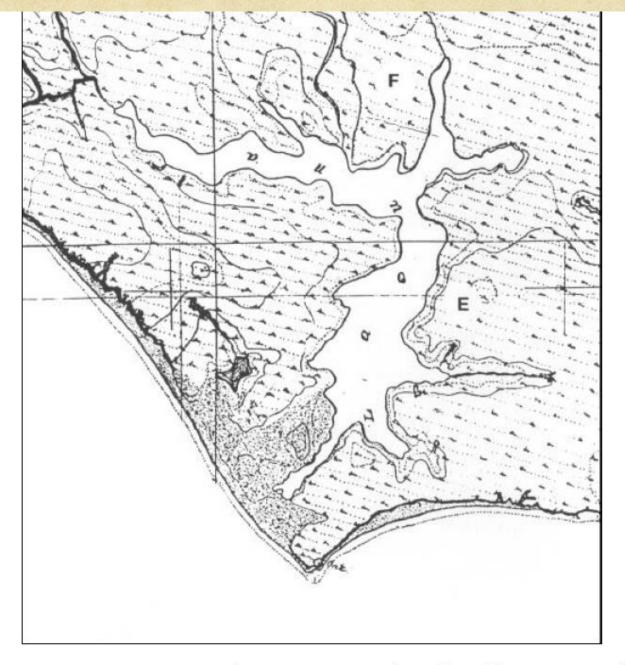
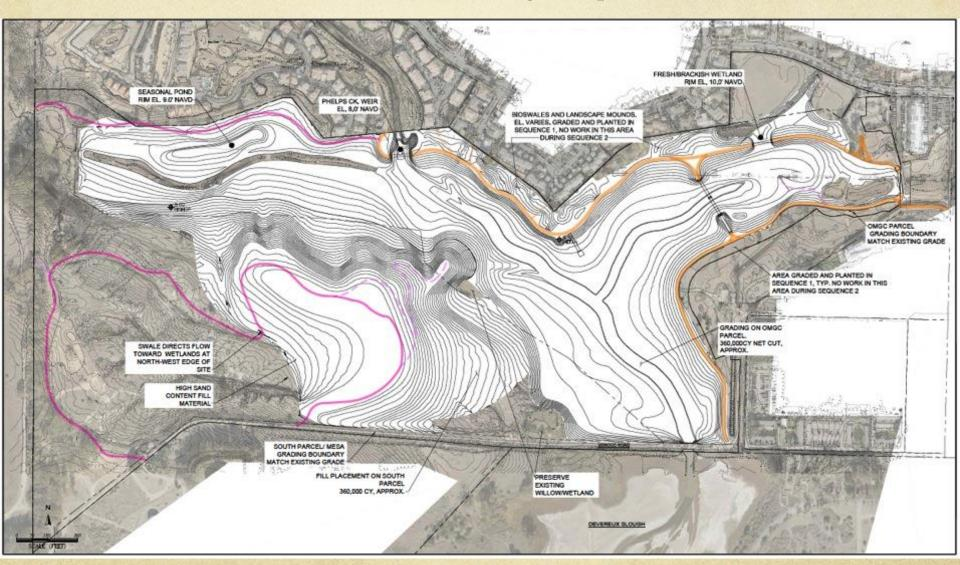


Figure A-2 U.S. Coastal Survey Map, 1871/73. Adapted from Ferren and Thomas 1995.



1967: Large scale soil movement for golf course

NCOS Grading Plan 350,000 cy of fill removal and placement on site NCOS = 136.4 acres overall; Grading footprint = 90 acres



North Campus Open Space Restoration Plan



NCOS Restoration Time line and key activities

CEQA 6

specifications

Permit Mar.201 completion

Feb- May; June-Aug. Sept. - Dec.

Mar. - ---- October

2016------2018 Construction

Construction

Final design, Season 1 engineering &

Season 2

Restoration integrated with grading

Preliminary Design, Environmental work and studies: \$900,000 Funded by USFWS, State Coastal Conservancy, County of SB, UCSB, GVLT, DWR, CNRA

Final Design and Engineering Contract: \$738,069

Committed Funds: \$720,069

SCC & City of	SB: \$650,000
DWR:	\$33,569
GWSD	\$25,000
Coastal Fund	\$ 7,500
CNRA:	\$ 4,000
Total secure	\$720,069


Potential Funds: \$18,000

CREF









CONSERVING LAND FOR PEOPLE

















Outhwaite Fdn. GVLT

