

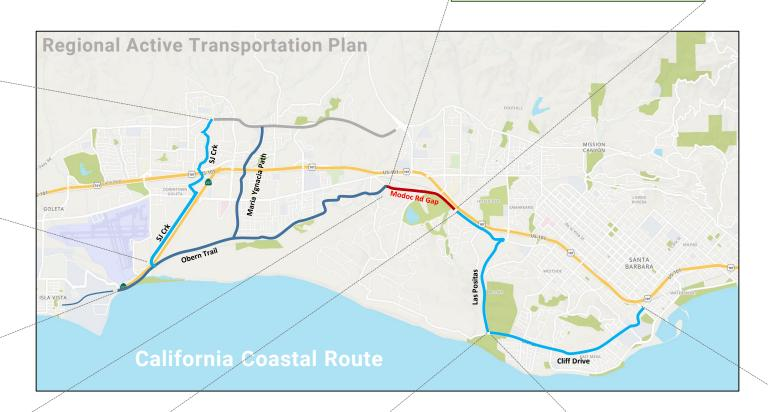
# MODOC RD MULTI-USE PATH - PHASE 2



# **Context: A partnership to create a regional network**

Modoc Multiuse Path County of Santa Barbara \$8M 2022/2023

San Jose Creek Bike Path City of Goleta \$18M 2023




Obern Trail
County of SB
\$1M+ in rehabilitation
Completed

Modoc Las Positas City of Santa Barbara \$18M Completed Cliff Drive to Downtown City of Santa Barbara \$27M



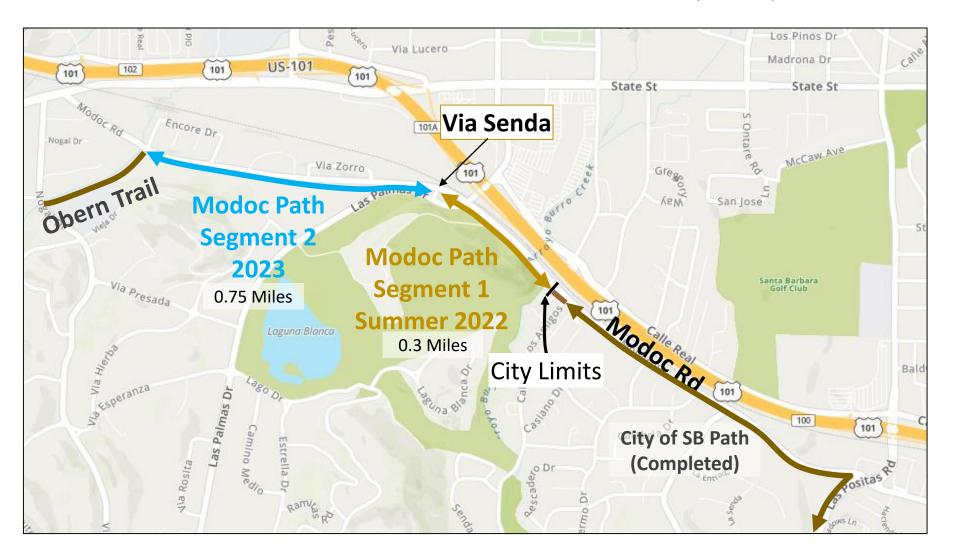




#### THE MODOC MULTIUSE PATH PROJECT

Phase 1: City Limits to Via Senda (2022)

Phase 2: Via Senda to Obern Trail (2023)



#### **State ATP Funding: \$5.4M**



#### **Status**

- Preliminary Engineering ✓
- Environmental Document ✓
- Detailed Design and Right or Way
- Construction

**Preliminary Engineering** 

- → Evaluation of Alternatives
- → Preferred Alignment

Environmental Document – Mitigated Negative Declaration

- → Analyzes *maximum* project impacts
- → Determines *minimum* mitigation requirements
- → Circulated for public comment
- → First Draft: released 5/14/22
- → Modified based on community feedback
- → Revised Draft: released 9/13/22

approval required before funding available for the next phase

**COUNTY OF SANTA BARBARA** 

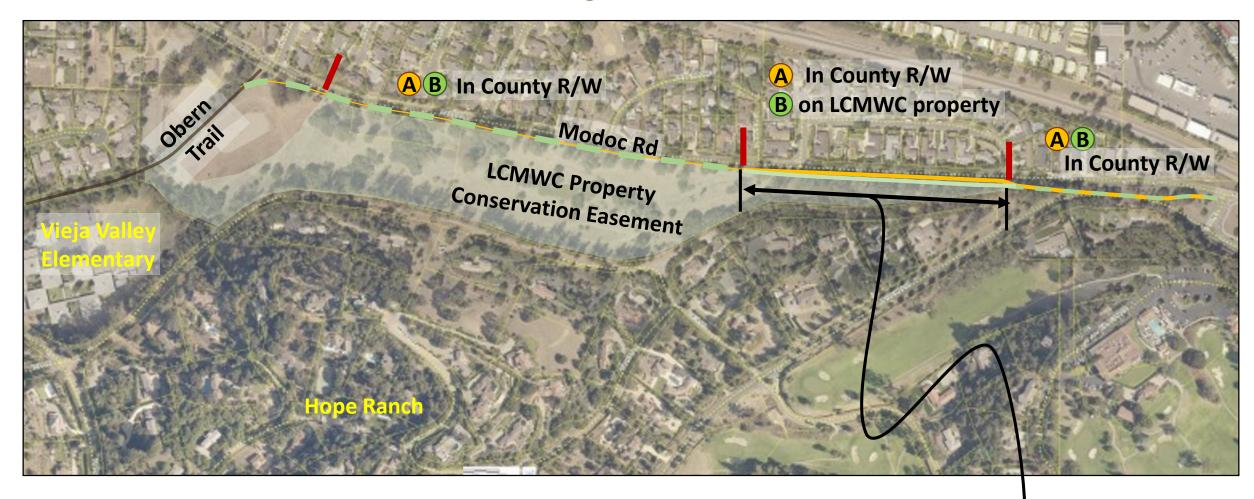
**Department of Public Works, Transportation** 

**Draft Revised Mitigated Negative Declaration** 

**Modoc Road Multi-Use Path** 

22NGD-00000-00003 State Clearinghouse # 2022090230 **September 8, 2022** 





A: entirely in road right of way

B: middle segment on La Cumbre Water Company (LCMWC) property

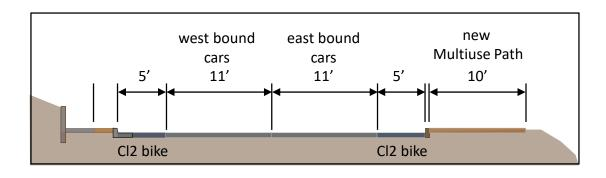






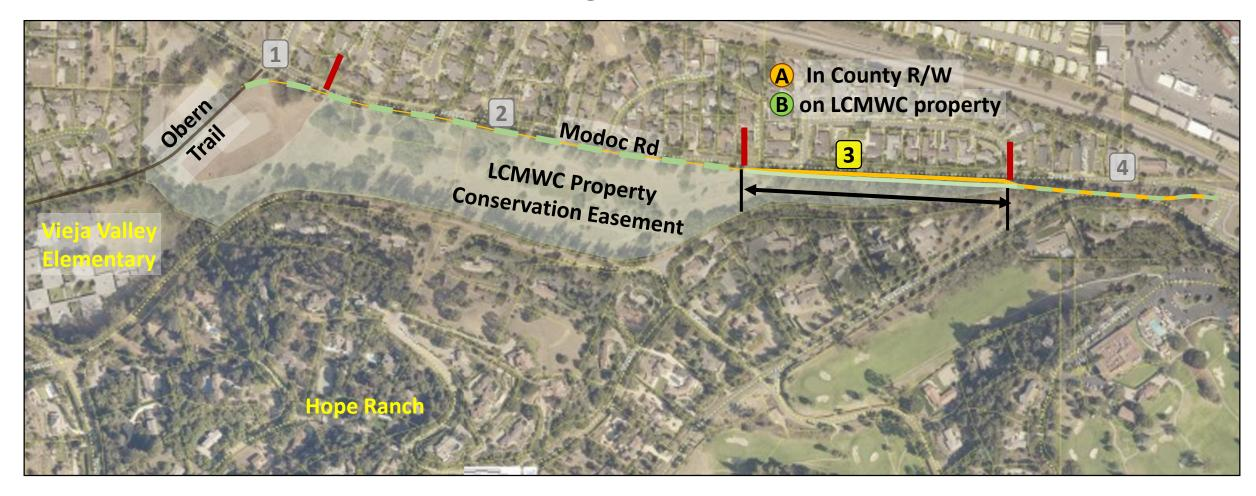












# **Existing Conditions**



## **Alternative A - Entirely in County Right of Way**



## **Alternative B (preferred) – Segment on Modoc Preserve**





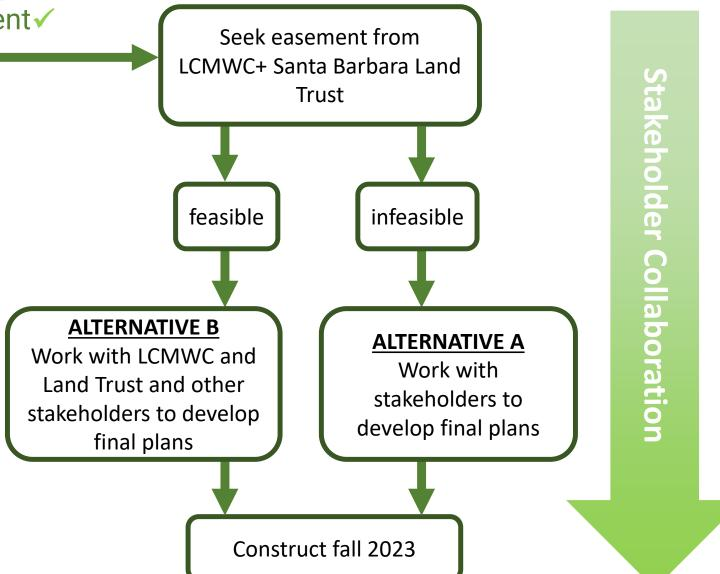




### **Next Steps**

- Preliminary Engineering ✓
- Environmental Document
- Detailed Design
- Construction

LCMWC + Santa Barbara Land Trust would determine within their organizations if they approve



## **Design Considerations**

#### **Users**

- ADA Complaint
- Pedestrians
- Bicycles all levels of experience
- Motorized vehicles prohibited
- Equestrians (if Alt B)\*
- maintain existing trail network (Alt B)\*

#### **Materials**

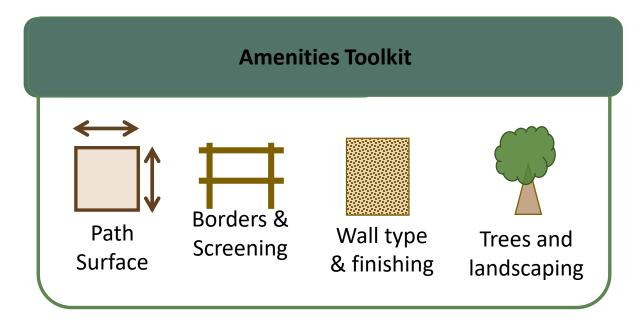
- low retaining walls and curbs
- borders/screening/buffers (Alt B)\*
- railing and barriers (Alt A+B)\*
- path surface (permeable asphalt or concrete)

## **Planting**

- work with preserve/LCMWC/Land Trust/community to enhance restoration efforts (Alt B)\*
- work with stakeholders and community (Alt A)

## **Additional Safety Enhancements**

- crossings from neighborhood points
- traffic calming
- speed studies



\*Alternative B would allow for enhancements to the Conservation Easement area consistent with their goals for the preserve

#### Recommendations

- a) Certify that the Board has reviewed and considered the information contained in the Final Mitigated Negative Declaration (22NGD-00000-00003) and make the California Environmental Quality Act (CEQA) Findings required to adopt the Final Mitigated Negative Declaration (22NGD-00000-00003);
- b) Adopt the Final Mitigated Negative Declaration (22NGD-00000-00003) and adopt the Mitigation Monitoring Plan included in the Final Mitigated Negative Declaration (22NGD-00000-00003);
- c) Approve the Project and authorize the Director of Public Works to advertise for bids to construct Phase II of the Modoc Multi-use Trail; Project No. 862416; Second Supervisorial District; and
- d) Authorize the Director of Public Works to proceed with right-of-way acquisition negotiations, including in fee, right-of-way easements or licenses, and/or temporary construction easements, as required for the construction of the Modoc Road Bike Path.
- e) Approve a Budget Revision Request No. 0008603. Increase appropriations of \$500,000 in General County Programs General Fund for Other Financing Uses funded by release of Committed Cannabis fund balance. Establish appropriations of \$500,000 in Public Works Roads Capital Infrastructure Fund for Services and Supplies funded by an operating transfer from the General Fund in the amount of \$500,000.



# MODOC RD MULTI-USE PATH - PHASE 2

