Dear Chair Wolf and Board Members,

I am concerned about the impacts of the Las Varas Ranch development on coastal trails and access. I respectfully request that the Board of Supervisors:

- Support your Planning Commission and ensure that the project Environmental Impact Report is revised to fully address project impacts.
- Protect historic informal public coastal access to Edwards Point.
- Support the County's Coastal Plan that identifies Edwards Point as a Coastal Park. Require dedication of an easement for a nearshore California Coastal Trail.

Please do everything possible to acquire a nearshore California Coastal Trail and protect blufftop open space on Las Varas Ranch!

5 Sen kins 60 Santa Barbara

Santa Barbara, CA 93101 123 East Anapamu Street **Board of Supervisors** Santa Barbara County Ms. Janet Wolf, Chair

Dear Chair Wolf and Board Members,

I am concerned about the impacts of the Las Varas Ranch development on coastal trails and access. I respectfully request that the Board of Supervisors:

- Support your Planning Commission and ensure that the project Environmental Impact Report is revised to fully address project impacts.
- Protect historic informal public coastal access to Edwards Point.
- Require dedication of an easement for a nearshore California Coastal Trail.
- Support the County's Coastal Plan that identifies Edwards Point as a Coastal Park.

Please do everything possible to acquire a nearshore California Coastal Trail and protect plufftop open space on Las Varas Ranch!

Print Nan with Aesthetic F (viv) 2 5 7 Have Ŧ reesons should. nmunity of Reside Vista

Dear Chair Wolf and Board Members,

I am concerned about the impacts of the Las Varas Ranch development on coastal trails and access. I respectfully request that the Board of Supervisors:

- Support your Planning Commission and ensure that the project Environmental Impact Report is revised to fully address project impacts.
- Protect historic informal public coastal access to Edwards Point.
- Require dedication of an easement for a nearshore California Coastal Trail.

Support the County's Coastal Plan that identifies Edwards Point as a Coastal Park

Please do everything possible to acquire a nearshore California Coastal Trail and protect blufftop open space on Las Varas Ranch!



Santa Barbara, CA 93101 123 East Anapamu Street **Board of Supervisors** Santa Barbara County Ms. Janet Wolf, Chair

Santa Barbara, CA 93101 **Board of Supervisors** Santa Barbara County 123 East Anapamu Street Ms. Janet Wolf, Chair

NICHD AS I am concerned about the impacts of the Las Varas Ranch development on coastal trails and access. I respectfully request that the Board of Supervisors: Dear Chair Wolf and Board Members, ase do everything possible to acquire a nearshore California Coastal Trail and stect blufftop open space on Las Varas Ranch! Support the County's Coastal Plan that identifies Edwards Point as a Coastal Park Protect historic informal public coastal access to Edwards Point. Support your Planning Commission and ensure that the project Environmental Impact Report is revised to fully address project impacts. Require dedication of an easement for a nearshore California Coastal Trail antitaria would be very intersted 0 OKien 200 Grastil frailin the Spore Col Community of I in seen Santa Barbara, CA 93101

**Board of Supervisors** 123 East Anapamu Street Santa Barbara County Ms. Janet Wolf, Chair

I am concerned about the impacts of the Las Varas Ranch development on coastal trails and access. I respectfully request that the Board of Supervisors:

- Support your Planning Commission and ensure that the project Environmental Impact Report is revised to fully address project impacts.
- Protect historic informal public coastal access to Edwards Point.
- Support the County's Coastal Plan that identifies Edwards Point as a Coastal Park Require dedication of an easement for a nearshore California Coastal Trail.
- Please do everything possible to acquire a nearshore California Coastal Trail and protect blufftop open space on Las Varas Ranch!



Santa Barbara, CA 93101 123 East Anapamu Street **Board of Supervisors** Santa Barbara County Ms. Janet Wolf, Chair



I am concerned about the impacts of the Las Varas Ranch development on coastal trails and access. I respectfully request that the Board of Supervisors:

- Support your Planning Commission and ensure that the project Environmental Impact Report is revised to fully address project impacts.
- Protect historic informal public coastal access to Edwards Point.
- Require dedication of an easement for a nearshore California Coastal<sup>®</sup>Trail.
- Support the County's Coastal Plan that identifies Edwards Point as a Coastal Park.

Please do everything possible to acquire a nearshore California Coastal Trail and protect blufftop open space on Las Varas Ranch! Nature Conservation

Marta Evolutioner advan 005 Community of Residence



Santa Barbara, CA 93101 **Board of Supervisors** Santa Barbara County 123 East Anapamu Street Ms. Janet Wolf, Chair

Dear Chair Wolf and Board Members,

- I am concerned about the impacts of the Las Varas Ranch development on coastal trails and access. I respectfully request that the Board of Supervisors:
- Support your Planning Commission and ensure that the project Environmental Impact Report is revised to fully address project impacts.
- Protect historic informal public coastal access to Edwards Point.
- Require dedication of an easement for a nearshore California Coastal Trail.

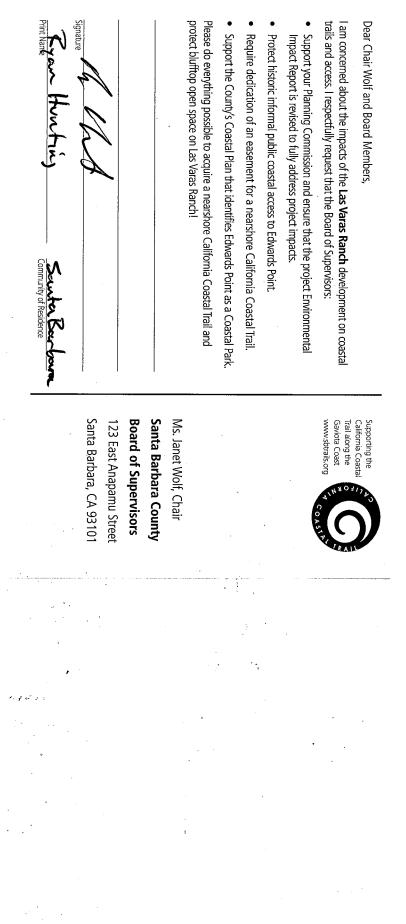
Please do everything possible to acquire a nearshore California Coastal Trail and protect blufftop open space on Las Varas Ranch!

ISIN Hanthu

Savity bin bang

Santa Barbara, CA 93101 123 East Anapamu Street Board of Supervisors Santa Barbara County Ms. Janet Wolf, Chair

Support the County's Coastal Plan that identifies Edwards Point as a Coastal Park



I am concerned about the impacts of the Las Varias Ranch development on coastal trails and access. I respectfully request that the Board of Supervisors:

- Support your Planning Commission and ensure that the project Environmental Impact Report is revised to fully address project impacts.
- Protect historic informal public coastal access to Edwards Point.
- Support the County's Coastal Plan that identifies Edwards Point as a Coastal Park Require dedication of an easement for a nearshore California Coastal Trail.
- Please do everything possible to acquire a nearshore California Coastal Trail and protect blufftop open space on Las Varas Ranch!

Poure Ç relity a Bry the cos,

Santa Barbara, CA 93101 **Board of Supervisors** Santa Barbara County Ms. Janet Wolf, Chair 123 Eašt Anapamu Street

## Dear Chair Wolf and Board Members,

Print Name


hie le

Community of Resi

I am concerned about the impacts of the Las Varas Ranch development on coastal trails and access. I respectfully request that the Board of Supervisors:

- Support your Planning Commission and ensure that the project Environmental Impact Report is revised to fully address project impacts.
- Protect historic informal public coastal access to Edwards Point
- Require dedication of an easement for a nearshore California Coastal Trail.
- Support the County's Coastal Plan that identifies Edwards Point as a Coastal Park.

Please do everything possible to acquire a nearshore California Coastal Trail and protect blufftop open space on Las Varas Ranch!





Santa Barbara, CA 93101 **Board of Supervisors** 123 East Anapamu Street Santa Barbara County Ms. Janet Wolf, Chair

Dear Chair Wolf and Board Members,

l am concerned about the impacts of the Las Varas Ranch development on coastal trails and access. I respectfully request that the Board of Supervisors:

- Support your Planning Commission and ensure that the project Environmental Impact Report is revised to fully address project impacts.

- Protect historic informal public coastal access to Edwards Point.
- Require dedication of an easement for a nearshore California Coastal Trail.
- Support the County's Coastal Plan that identifies Edwards Point as a Coastal Park.

- Please do everything possible to acquire a nearshore California Coastal Trail and protect blufftop open space on Las Varas Ranch!

8


S

) V V

Santa Barbara, CA 93101 123 East Anapamu Street **Board of Supervisors** Santa Barbara County Ms. Janet Wolf, Chair

Scott Brueller

Community of Residen



John Print Name Please do everything possible to acquire a nearshore California Coastal Trail and protect blufftop open space on Las Varas Ranch! I am concerned about the impacts of the Las Varas Ranch development on coastal trails and access. I respectfully request that the Board of Supervisors: Dear Chair Wolf and Board Members, Support the County's Coastal Plan that identifies Edwards Point as a Coastal Park. Require dedication of an easement for a nearshore California Coastal Trail. Protect historic informal public coastal access to Edwards Point Support your Planning Commission and ensure that the project Environmental Impact Report is revised to fully address project impacts. MANU Murtfeldt nity of Residence Santa Barbara, CA 93101 123 East Anapamu Street **Board of Supervisors** Santa Barbara County Ms. Janet Wolf, Chair

Dear Chair Wolf and Board Members,	

I am concerned about the impacts of the Las Vara's Ranch development on coastal trails and access. I respectfully request that the Board of Supervisors:

Support your Planning Commission and ensure that the project Environmental Impact Report is revised to fully address project impacts.

- Protect historic informal public coastal access to Edwards Point
- Support the County's Coastal Plan that identifies Edwards Point as a Coastal Park. Require dedication of an easement for a nearshore California Coastal Trail.

Please do everything possible to acquire a nearshore California Coastal Trail and protect blufftop open space on Las Varas Ranch!

Port AS Perenc J Vas 160 50 1 vari ANN. G V Dant ONG time 4 Community of Residence esident No. h ne Coast. 202

Santa Barbara, CA 93101 123 East Anapamu Street **Board of Supervisors** Santa Barbara County Ms. Janet Wolf, Chair

Dear Chair Wolf and Board Members,

I am concerned about the impacts of the Las Varas Ranch development on coastal trails and access. I respectfully request that the Board of Supervisors:

- Support your Planning Commission and ensure that the project Environmental Impact Report is revised to fully address project impacts.
- Protect historic informal public coastal access to Edwards Point.
- Require dedication of an easement for a nearshore California Coastal Trail.

Please do everything possible to acquire a nearshore California Coastal Trail and protect blufftop open space on Las Varas Ranch! Support the County's Coastal Plan that identifies Edwards Point as a Coastal Park. alsoluted

( Wis Per sind 6 s. M02852)

Print Nan

Community of Residen



Santa Barbara, CA 93101 **Board of Supervisors** Santa Barbara County Ms. Janet Wolf, Chair 123 East Anapamu Street

Dear Chair Wolf and Board Members,

I am concerned about the impacts of the Las Varas Ranch development on coastal trails and access. I respectfully request that the Board of Supervisors:


- Support your Planning Commission and ensure that the project Environmental Impact Report is revised to fully address project impacts.
- Protect historic informal public coastal access to Edwards Point.
- Require dedication of an easement for a nearshore California Coastal Trail.
- Support the County's Coastal Plan that identifies Edwards Point as a Coastal Park

Please do everything possible to acquire a nearshore California Coastal Trail and protect blufftop open space on Las Varas Ranch!

ity of Residence

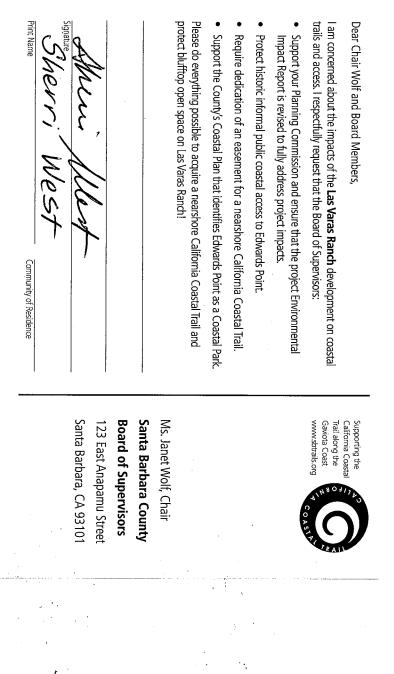
Santa Barbara, CA 93101 123 East Anapamu Street **Board of Supervisors** Santa Barbara County Ms. Janet Wolf, Chair







<ul> <li>Dear Chair Wolf and Board Members,</li> <li>Iam concerned about the impacts of the Las Varas Ranch development on coastal trails and access. I respectfully request that the Board of Supervisors:</li> <li>Protect historic informal public coastal access to Edwards Point.</li> <li>Require dedication of an easement for a nearshore California Coastal Trail.</li> <li>Support the County's Coastal Plan that identifies Edwards Point as a Coastal Park.</li> <li>Please do everything possible to acquire a nearshore California Coastal Trail and protect bufftop open space on Las Varas Ranch!</li> <li>WMAN WARD WARD WARD WARD WARD WARD WARD WARD</li></ul>	<ul> <li>I am concerned about the impacts of the Las Varas Ranch development on coastal trails and access. I respectfully request that the Board of Supervisors:</li> <li>Support your Planning Commission and ensure that the project Environmental Impact Report is revised to fully address project impacts.</li> <li>Protect historic informal public coastal access to Edwards Point.</li> <li>Require dedication of an easement for a nearshore California Coastal Trail.</li> <li>Support the County's Coastal Plan that identifies Edwards Point as a Coastal Trail and protect blufftop open space on Las Varas Ranch!</li> <li>Planning T e neve here ended was the Uncertified coastal, a cuells for the the the the the the the the the the</li></ul>	<ul> <li>Dear Chair Wolf and Board Members,</li> <li>Iam concerned about the impacts of the Las Varas Ranch development on coastal trails and access. I respectfully request that the Board of Supervisors:</li> <li>Support your Planning Commission and ensure that the project Environmental Impact Report is revised to fully address project Impacts.</li> <li>Require dedication of an easement for a nearshore California Coastal Trail.</li> <li>Support the County's Coastal Plan that identifies Edwards Point as a Coastal Park.</li> <li>Please do everything possible to acquire a nearshore California Coastal Trail and protect blufftop open space on Las Varas Ranch!</li> <li>Signature</li> <li>Signature</li> <li>Signature</li> <li>Surat Accessing A</li></ul>
Supporting the California Coastai Trail along the Gaviete Coast www.sbtrails.org Ms. Janet Wolf, Chair Santa Barbara County Board of Supervisors 123 East Anapamu Street Santa Barbara, CA 93101	California Coastal Trail along the Gaviota Coast www.sbtrails.org MS. Janet Wolf, Chair Santa Barbara County Board of Supervisors 123 East Anapamu Street Santa Barbara, CA 93101	Supporting the California Coastal Trail along the Gaviota Coast www.sbtrails.org Ms. Janet Wolf, Chair Santa Barbara County Board of Supervisors 123 East Anapamu Street Santa Barbara, CA 93101
· · · · · · · · · · · · · · · · · · ·	L	
۰.		



,

1 4 414 6 13

· . '

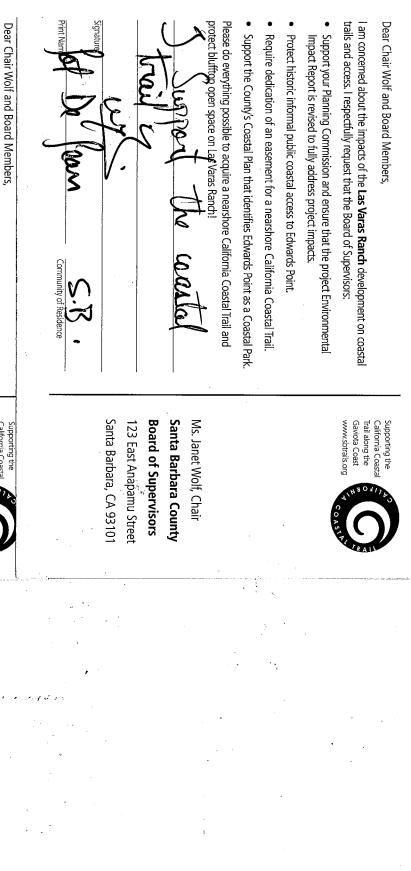
<ul> <li>Dear Chair Wolf and Board Members,</li> <li>Iam concerned about the impacts of the Las Varas Ranch development on coastal trails and access. I respectfully request that the Board of Supervisors:</li> <li>Protect historic informal public coastal access to Edwards Point.</li> <li>Require dedication of an easement for a nearshore California Coastal Trail.</li> <li>Support the County's Coastal Plan that identifies Edwards Point as a Coastal Plan.</li> <li>Please do everything possible to acquire a nearshore California Coastal Trail and protect blufftop open space on Las Varas Ranch!</li> <li>Signature</li> <li>Signature</li> <li>Signature</li> <li>Hint Name</li> <li>Ref. T. A. D. S. D. D. D. L. C. M. Community at hesithere</li> <li>Fignature</li> <li>Fignatu</li></ul>	<ul> <li>Require dedication of an easement for a nearshore California Coastal Irail.</li> <li>Support the County's Coastal Plan that identifies Edwards Point as a Coastal Park.</li> <li>Please do everything possible to acquire a nearshore California Coastal Trail and protect blufftop open space on Las Varas Ranch!</li> <li>A. Life Long End Barber Costal Trail and protect blufftop open space on Las Varas Ranch!</li> <li>A. Life Long End Barber Costal Trail and protect blufftop open space on Las Varas Ranch!</li> <li>Signature</li> <li>Figure Figure Figure S. S. Community of Residence</li> </ul>	<ul> <li>Dear Chair Wolf and Board Members,</li> <li>I am concerned about the impacts of the Las Varas Ranch development on coastal trails and access. I respectfully request that the Board of Supervisors:</li> <li>Support your Planning Commission and ensure that the project Environmental Impact Report is revised to fully address project impacts.</li> <li>Protect historic informal public coastal access to Edwards Point.</li> </ul>	<ul> <li>Impact Report Is revised to truly address project impacts.</li> <li>Protect historic informal public coastal access to Edwards Point.</li> <li>Require dedication of an easement for a nearshore California Coastal Trail.</li> <li>Support the County's Coastal Plan that identifies Edwards Point as a Coastal Park.</li> <li>Please do everything possible to acquire a nearshore California Coastal Park.</li> <li>Please do everything possible to acquire a nearshore California Coastal Park.</li> <li>Please do everything possible to acquire a nearshore California Coastal Park.</li> <li>Please do everything possible to acquire a nearshore California Coastal Trail and protect blufftop open space on Las Varas Ranch!</li> <li>ATT, LARK WHARSH</li> <li>ATT, LARK WHARSH&lt;</li></ul>	Tam concerned about the mpace or the the Board of Supervisors: Support your Planning Commission and ensure that the project Environmental based to fully reduce the project Environmental
Supporting the California Coastal Tail along the Gavieta Coast www.sbrails.org Ms. Janet Wolf, Chair Santa Barbara County Board of Supervisors 123 East Anapamu Street Santa Barbara, CA 93101	Ms. Janet Wolf, Chair <b>Santa Barbara County</b> <b>Board of Supervisors</b> 123 East Anapamu Street Santa Barbara, CA 93101	Supporting the California Coastal Trail along the Gaviota Coast www.sbtrails.org	Ms. Janet Wolf, Chair <b>Santa Barbara County</b> <b>Board of Supervisors</b> 123 East Anapamu Street Santa Barbara, CA 93101	www.sbrails.org

Protect bluttop open space on Las Varas Kanch! PATT, LARKINS 3435 CAUPAROSA	<ul> <li>Require dedication of an easement for a nearshore California Coastal Trail.</li> <li>Support the County's Coastal Plan that identifies Edwards Point as a Coastal Park.</li> <li>Please do everything possible to acquire a nearshore California Coastal Trail and</li> </ul>	<ul> <li>Support your Planning Commission and ensure that the project Environmental Impact Report is revised to fully address project impacts.</li> <li>Protect historic informal public coastal access to Edwards Point.</li> </ul>	Tam concerned about the impact of supervisors:	Print Nate G. Long SB.	trail.	our (o	<ul> <li>Support the County's Coastal Plan that identifies Edwards Point as a Coastal Park.</li> <li>Please do everything possible to acquire a nearshore California Coastal Trail and protect blufftop open space on Las Varas Ranch!</li> </ul>	<ul> <li>Protect historic informal public coastal access to Edwards Point.</li> <li>Require dedication of an easement for a nearshore California Coastal Trail.</li> </ul>	<ul> <li>I am concerned about the impacts of the Las Varas Ranch development on coastal trails and access. I respectfully request that the Board of Supervisors:</li> <li>Support your Planning Commission and ensure that the project Environmental Impact Report is revised to fully address project impacts.</li> </ul>
Ms. Janet Wolf, Chair Santa Barbara County Board of Supervisors			www.sbrails.org	. •	123 East Anapamu Street Santa Barbara, CA 93101	Ms. Janet Wolf, Chair Santa Barbara County Board of Supervisors			Tail along the Gaviota Coast www.sbtrails.org
,			•. <b>, ,</b>	,		. '	7 - 13 		
	•	· · ·							

<ul> <li>Dear Chair Wolf and Board Members,</li> <li>Iam concerned about the impacts of the Las Varas Ranch development on coastal trails and access. I respectfully request that the Board of Supervisors:</li> <li>Protect historic informal public coastal access to Edwards Point.</li> <li>Require dedication of an easement for a nearshore California Coastal Trail.</li> <li>Support the County's Coastal Plan that identifies Edwards Point as a Coastal Plan.</li> <li>Please do everything possible to acquire a nearshore California Coastal Trail and protect bufftop open space on Las Varas Ranch!</li> <li>Ac Wordfington V Coastal Trail Access Varas Ranch.</li> <li>Support the County's Coastal Trail Access Varas Ranch!</li> <li>Ac Wordfington V Coastal Trail Access Varas Ranch.</li> <li>Support Trail Access Varas Ranch.</li> <li>Ac Wordfington V Coastal Trail Access Varas Ranch.</li> <li>Support Manual V Coastal Trail Access Trail Access Actionation of Access Actionation Access Access</li></ul>	<ul> <li>Support your Planning Commission and ensure that the project Environmental Impact Report is revised to fully address project impacts.</li> <li>Protect historic informal public coastal access to Edwards Point.</li> <li>Require dedication of an easement for a nearshore California Coastal Trail.</li> <li>Support the County's Coastal Plan that identifies Edwards Point as a Coastal Plant and protect blufftop open space on Las Varas Ranch!</li> <li>Surfex Y Tve biked form Guwsta</li> <li>A times in the past 2 years or the form of the second that the project bufftop open space on Las Varas Ranch!</li> <li>Signature The Source State State</li></ul>	Signature Signature Print Name Print Name Dear Chair Wolf and Board Members, I am concerned about the impacts of the Las Varas Ranch development on coastal trails and access. I respectfully request that the Board of Supervisors:	<ul> <li>Dear Chair Wolf and Board Members.</li> <li>I am concerned about the impacts of the Las Varas Ranch development on coastal trails and access. I respectfully request that the Board of Supervisors:</li> <li>Support your Planning Commission and ensure that the project Environmental Impact Report is revised to fully address project impacts.</li> <li>Protect historic informal public coastal access to Edwards Point.</li> <li>Require dedication of an easement for a nearshore California Coastal Trail.</li> <li>Support the County's Coastal Plan that identifies Edwards Point as a Coastal Park.</li> <li>Please do everything possible to acquire a nearshore California Coastal Trail and protect blufftop open space on Las Varas Ranch!</li> </ul>	Lise Carr BER Rest DelSol Signature Signature HT lo 19-5104-0013 MT lo 19-5104-0013 Community of Residence Skylled HH2 yeshoo.com	<ul> <li>Dear Chair Wolf and Board Members,</li> <li>I am concerned about the impacts of the Las Varas Ranch development on coastal trails and access. I respectfully request that the Board of Supervisors:</li> <li>Support your Planning Commission and ensure that the project Environmental Impact Report is revised to fully address project impacts.</li> <li>Protect historic informal public coastal access to Edwards Point.</li> <li>Require dedication of an easement for a nearshore California Coastal Trail.</li> <li>Support the County's Coastal Plan that identifies Edwards Point as a Coastal Park.</li> <li>Please do everything possible to acquire a nearshore California Coastal Trail and protect blufftop open space on Las Varas Ranch!</li> </ul>
Supporting the Galitornia Coastal Trail along the Galorica Coast www.sbrails.org Ms. Janet Wolf, Chair Santa Barbara County Board of Supervisors 123 East Anapamu Street Santa Barbara, CA 93101	Ms. Janet Wolf, Chair Santa Barbara County Board of Supervisors 123 East Anapamu Street Santa Barbara, CA 93101	123 East Anapamu Street Santa Barbara, CA 93101 Supporting the California Coastal Trail along the Gaviera Coast	Supporting the Galicaria Coastal Trail along the Galvieta Coast www.sbtrails.org	Mis. Janet Wort, Chair Santa Barbara County Board of Supervisors 123 East Anapamu Street Santa Barbara, CA 93101	Supporting the California Coastal Gaviota Coast www.sbtrails.org

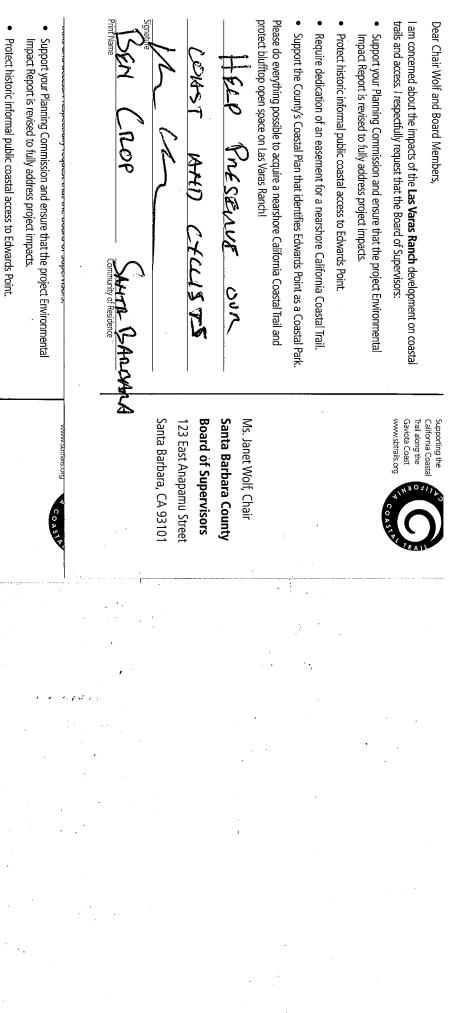
Dear Chair Wolf and Board Members, I am concerned about the impacts of the Las Varas Ranch development on coastal	Print Name # 1019-564-0013 Skyled 442 yelves.com	Signature SB, CA 93105	2589 Puesta DelSol	Lise Carr	Please do everything possible to acquire a nearshore California Coastal Trail and protect blufftop open space on Las Varas Ranch!	<ul> <li>Support the County's Coastal Plan that identifies Edwards Point as a Coastal Park.</li> </ul>	<ul> <li>Protect historic informal public coastal access to Edwards Point.</li> <li>Require dedication of an easement for a nearshore California Coastal Trail</li> </ul>	<ul> <li>Support your Planning Commission and ensure that the project Environmental Impact Report is revised to fully address project impacts.</li> </ul>	I am concerned about the impacts of the Las Varas Ranch development on coastal trails and access. I respectfully request that the Board of Supervisors:	Dear Chair Wolf and Board Members,
Supporting the California Coastal		123 East Anapamu Street Santa Barbara, CA 93101	Board of Supervisors	Ms. Janet Wolf, Chair Santa Barbara County				0 4 5	AINROA	Supporting the California Costral
·	*. <b>; :</b> ; ; ;			•	. •				· .	
	•								、 ·	

Dear Chair Wolf and Board Members,       Califor         I am concerned about the impacts of the Las Varas Ranch development on coastal trails and access. I respectfully request that the Board of Supervisors.       Califor         Support your Planning Commission and ensure that the project Environmental impact Report is revised to fully address project impacts.       Trail Sand Sand Sand Sand Sand Sand Sand Sand	If and Board Members, about the impacts of the Las Varas Ranch development on coastal . I respectfully request that the Board of Supervisors: Planning Commission and ensure that the project Environmental rt is revised to fully address project impacts. ic informal public coastal access to Edwards Point. Cation of an easement for a nearshore California Coastal Trail. County's Coastal Plan that identifies Edwards Point as a Coastal Park. hing possible to acquire a nearshore California Coastal Park. pen space on Las Varas Ranch! Community of Nesidence	<ul> <li>Require dedication of an easement for a nearshore California Coastal Trail.</li> <li>Support the County's Coastal Plan that identifies Edwards Point as a Coastal Park.</li> <li>Please do everything possible to acquire a nearshore California Coastal Trail and protect blufftop open space on Las Varas Ranch!</li> <li><i>Machine Machine Resolution</i></li> <li><i>Machine Resolution</i></li> <li><i>Ma</i></li></ul>	<ul> <li>Lam concerned about the impacts of the Las Varas Ranch development on coastal trails and access. I respectfully request that the Board of Supervisors:</li> <li>Support your Planning Commission and ensure that the project Environmental Impact Report is revised to fully address project impacts.</li> <li>Protect historic informal public coastal access to Edwards Point.</li> </ul>
California Coastal Trail along the Gaviota Coast www.sbtrails.org Ms. Janet Wolf, Chair Santa Barbara County Board of Supervisors 123 East Anapamu Street Santa Barbara, CA 93101	Supporting the California Coastal Trail along the Gavica Coast www.sbtrails.org	Ms. Janet Wolf, Chair Santa Barbara County Board of Supervisors 123 East Anapamu Street Santa Barbara, CA 93101	California Coastal Trail along the Gaviota Coast www.sbtrails.org
			, * * * * * * * * * * * * * * * * * * *

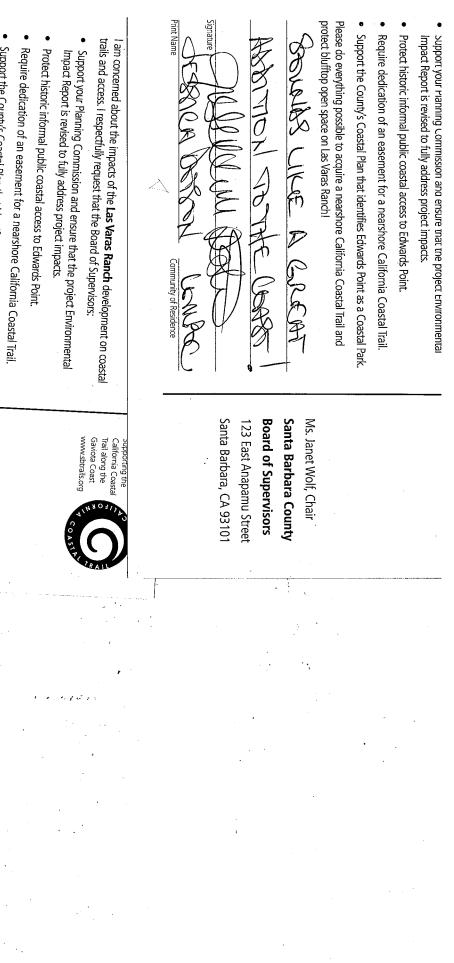


	Signature S B Kon Edddem S B Print Name Community of Residence	<ul> <li>Lear Chain Woh and body the impacts of the Las Varas Ranch development on coastal trails and access. I respectfully request that the Board of Supervisors: Impact Report your Planning Commission and ensure that the project Environmental Impact Report is revised to fully address project impacts.</li> <li>Protect historic informal public coastal access to Edwards Point.</li> <li>Require dedication of an easement for a nearshore California Coastal Trail.</li> <li>Please do everything possible to acquire a nearshore California Coastal Trail and protect bluffup open space on Las Varas Ranch!</li> </ul>	protect blufftop open space on Las Varas Ranch! Keep it om the Cocst! Signature Matthe May Print Name Matthe May Community of Residence	<ul> <li>trails and access. I respectfully request that the Board of Supervisors:</li> <li>Support your Planning Commission and ensure that the project Environmental Impact Report is revised to fully address project impacts.</li> <li>Protect historic informal public coastal access to Edwards Point.</li> <li>Require dedication of an easement for a nearshore California Coastal Trail.</li> <li>Support the County's Coastal Plan that identifies Edwards Point as a Coastal Park.</li> <li>Please do everything possible to acquire a nearshore California Coastal Trail and</li> </ul>	Impact Report is revised to fully address project impacts.  • Protect historic informal public coastal access to Edwards Point.  • Require dedication of an easement for a nearshore California Coastal Trail.  • Support the County's Coastal Plan that identifies Edwards Point as a Coastal Park.  Please do everything possible to acquire a nearshore California Coastal Trail and protect blufftop open space on Las Varas Ranch!  • Granum Address Varas Anch Address A	Signature Signature Community of Residence Community of Residence	<ul> <li>I am concerned about the impacts of the Las Varas Ranch development on coastal trails and access. I respectfully request that the Board of Supervisors:</li> <li>Support your Planning Commission and ensure that the project Environmental Impact Report is revised to fully address project impacts.</li> <li>Protect historic informal public coastal access to Edwards Point.</li> <li>Require dedication of an easement for a nearshore California Coastal Trail.</li> <li>Support the County's Coastal Plan that identifies Edwards Point as a Coastal Park.</li> <li>Please do everything possible to acquire a nearshore California Coastal Trail and protect blufftop open space on Las Varas Ranch!</li> </ul>
	<b>Board of Supervisors</b> 123 East Anapamu Street Santa Barbara, CA 93101	Trail along the Gaviota Coast www.sbtrails.org	Ms. Janet Wolf, Chair Santa Barbara County Board of Supervisors 123 East Anapamu Street Santa Barbara, CA 93101	www.sbtrall.org	Ms. Janet Wolf, Chair <sup>-</sup> Santa Barbara County Board of Supervisors 123 East Anapamu Street Santa Barbara, CA 93101	Ms. Janet Wolf, Chair Santa Barbara County Board of Supervisors 123 East Anapamu Street Santa Barbara, CA 93101	Trail along the Gaviota Coast www.sbrails.org
	)				, , , , , , , , , , , , , , , , , , ,	,	
. ق	5					•	

Please do everything possible to acquire?a nearshore California Coastal Trail and protect blufftop poen space on Las Yaras Ranch! Print Name Den Tanet please Please do everything possible to acquire a nearshore California Coastal Trail and protect blufftop open space on Las Varas Ranch! Tam concerned about the impacts of the Las Varas Ranch development on coasta trails and access. I respectfully request that the Board of Supervisors: Print Nan Please do everything possible to acquire a nearshore California Coastal Trail and protect blufftop open space on Las Varas Ranch! We are a let congrition Support The Protect historic informal public coastal access to Edwards Point. Support the County's Coastal Plan that identifies Edwards Point as a Coastal Park. Require dedication of an easement for a nearshore California Coastal Trail. Support the County's Coastal Plan that identifies Edwards Point as a Coastal Park. Support your Planning Commission and ensure that the project Environmental Impact Report is revised to fully address project impacts. Require dedication of an easement for a nearshore California Coastal Trail. Protect historic informal public coastal access to Edwards Point. Support the County's Coastal Plan that identifies Edwards Point as a Coastal Park. Support your Planning Commission and ensure that the project Environmental Impact Report is revised to fully address project impacts. Require dedication of an easement for a nearshore California Coastal Trail. Marc ) ive Wang bile iliy request that the board PUSON R Just- $\nabla^{2}$ SIR Mall! adac Community of Residence Shut Bortera Medice 2 Barbana Buelton J AM Lugh Santa Barbara, CA 93101 123 East Anapamu Street **Board of Supervisors** Santa Barbara County Ms. Janet Wolf, Chair Santa Barbara, CA 93101 Santa Barbara County Ms. Janet Wolf, Chair Santa Barbara, CA 93101 123 East Anapamu Street **Board of Supervisors** 123 East Anapamu Street **Board of Supervisors** Santa Barbara County Ms. Janet Wolf, Chair



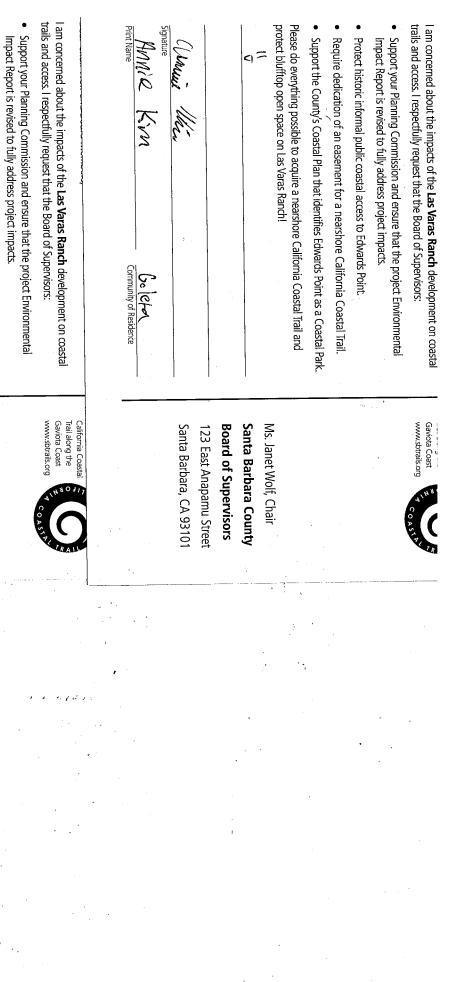
ease do everything possible to acquire a nearshore California Coastal Trail and otect blufftop open space on Las Varas Ranch! Isla i views by We be being am concerned about the impacts of the Las Varas Ranch development on coastation and access. I respectfully request that the Board of Supervisors: Support your Planning Commission and ensure that the project Environmental Impact Report is revised to fully address project impacts. Protect historic informal public coastal access to Edwards Point. Support the County's Coastal Plan that identifies Edwards Point as a Coastal Park. Require dedication of an easement for a nearshore California Coastal Trail. trails and access. I respectfully request that the Board or Supen J Og Please do everything possible to acquire a nearshore California Coastal Trail and protect blufftop open space on Las Varas Ranch! are B.K. ease do everything possible to acquire a nearshore California Coastal Trail and otect blufftop open space on Las Varas Ranch! Support your Planning Commission and ensure that the project Environmental Impact Report is revised to fully address project impacts. Support the County's Coastal Plan that identifies Edwards Point as a Coastal Park. Require dedication of an easement for a nearshore California Coastal Trail Protect historic informal public coastal access to Edwards Point Support the County's Coastal Plan that identifies Edwards Point as a Coastal Park P Lal 7 Mand Om ۵ Jaran Violes of 515 Brow 0 Q  $\alpha$ 120 hiking along able to enjoy antura Est South Community of Ę running Ś 10 5 Ket. 001 8 H Sam the Karber Community of Residence , clastar trai [ VE/S workbar the 53(47 5 A È Santa Barbara, CA 93101 **Board of Supervisors** Santa Barbara County Ms. Janet Wolf, Chair 123 East Anapamu Street Santa Barbara, CA 93101 123 East Anapamu Street **Board of Supervisors** Santa Barbara County Ms. Janet Wolf, Chair Santa Barbara, CA 93101 123 East Anapamu Street **Board of Supervisors** Santa Barbara County Ms. Janet Wolf, Chair



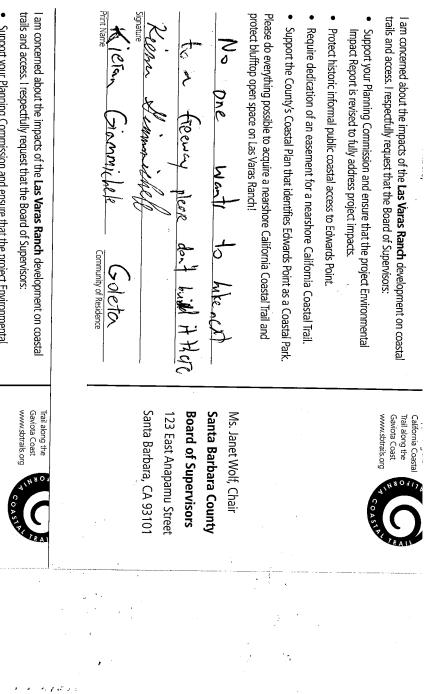
	Ms. Janet Wolf, Chair Santa Barbara County Board of Supervisors 123 East Anapamu Street Santa Barbara County Board of Supervisors 123 East Anapamu Street Santa Barbara, CA 93101	<ul> <li>Support the County's Coastal Plan that identifies Edwards Point as a Coastal Plant.</li> <li>Plant and access I respectively request that the Board of Supervisors.</li> <li>Plant Tures</li> <li>Wurst Report by Planning Commission and ensure that the project Environmental Impact Report is revised to fully address project Invironmental Impact Report is revised to fully address project Invironmental Impact Report is revised to fully address project Environmental Impact Report is revised to fully address project Environmental Impact Report is revised to fully address project Environmental Impact Report is revised to fully address point.</li> <li>Support the County's Coastal Plant that identifies Edwards Point.</li> <li>Support the County's Coastal Plant that identifies Edwards Point as a Coastal Trail and protect builting open space on Las Varas Ranch!</li> <li>Wursteine</li> <li>Wurstein</li></ul>
	www.sbtrails.org	Krish       String       Lai       Go left         Print Name       Community of Residence         trails and access. I respectfully request that the Board of Supervisors:       Community of Residence         Support your Planning Commission and ensure that the project Environmental Impact Report is revised to fully address project impacts.         Protect historic informal public coastal access to Edwards Point.         Require dedication of an easement for a nearshore California Coastal Trail.
	Ms. Janet Wolf, Chair Santa Barbara County Board of Supervisors 123 East Anapamu Street Santa Barbara, CA 93101	<ul> <li>Impact Report is revised to fully address project impacts.</li> <li>Protect historic informal public coastal access to Edwards Point.</li> <li>Require dedication of an easement for a nearshore California Coastal Trail.</li> <li>Support the County's Coastal Plan that identifies Edwards Point as a Coastal Park.</li> <li>Please do everything possible to acquire a nearshore California Coastal Trail and protect blufftop open space on Las Varas Ranch!</li> </ul>
,	Ms. Janet Wolf, Chair <b>Santa Barbara County</b> <b>Board of Supervisors</b> 123 East Anapamu Street Santa Barbara, CA 93101	Print Name

	<ul> <li>Support the County's Coastal Plan that identifies Edwards Point as a Coastal Plane to acquire a nearshore California Coastal Trail and protect blufftop open space on Las Varas Ranch!</li> </ul>	<ul> <li>support your Planning Commission and ensure that the project Environmental Impact Report is revised to fully address project impacts.</li> <li>Protect historic informal public coastal access to Edwards Point.</li> <li>Require dedication of an easement for a nearshore California Coastal Trail.</li> <li>Support the County's Coastal Plan that identifies Edwards Point as a Coastal Park.</li> </ul>		<ul> <li>Protect historic informal public coastal access to Edwards Point.</li> <li>Require dedication of an easement for a nearshore California Coastal Trail.</li> <li>Support the County's Coastal Plan that identifies Edwards Point as a Coastal Park.</li> <li>Please do everything possible to acquire a nearshore California Coastal Trail and protect blufftop open space on Las Varas Ranch!</li> <li>T. ドレー・サルー・ディー・シーン・ジューン・シーン・ジューン・シーン・シーン・シーン・シーン・シーン・シーン・シーン・シーン・シーン・シ</li></ul>	Frint Name     Community of Residence     trails and access. I respectfully request that the Board of Supervisors:     Support your Planning Commission and ensure that the project Environmental     Impact Report is revised to fully address project impacts.	Signature Kristino Lai Goleta	<ul> <li>Impact Report is revised to tully address project impacts.</li> <li>Protect historic informal public coastal access to Edwards Point.</li> <li>Require dedication of an easement for a nearshore California Coastal Trail.</li> <li>Support the County's Coastal Plan that identifies Edwards Point as a Coastal Park.</li> <li>Please do everything possible to acquire a nearshore California Coastal Trail and protect blufftop open space on Las Varas Ranch!</li> </ul>	Signake Add Add Add Add Add Add Add Add Add Ad	<ul> <li>Require dedication of an easement for a nearshore California Coastal Trail.</li> <li>Support the County's Coastal Plan that identifies Edwards Point as a Coastal Park.</li> <li>Please do everything possible to acquire a nearshore California Coastal Trail and protect blufftop open space on Las Varas Ranch!</li> <li>Coustal Trail 1</li> </ul>	<ul> <li>I am concerned about the impacts of the Las Varas Ranch development on coastal trails and access. I respectfully request that the Board of Supervisors:</li> <li>Support your Planning Commission and ensure that the project Environmental Impact Report is revised to fully address project impacts.</li> <li>Protect historic informal public coastal access to Edwards Point.</li> </ul>
	Ms. Janet Wolf, Chair Santa Barbara County Board of Supervisors 123 East Anapamu Street Santa Barbara, CA 93101	Gaviota Coast www.sbtraiis.org	<b>Board of Supervisors</b> 123 East Anapamu Street Santa Barbara, CA 93101	Ms. Janet Wolf, Chair Santa Barbara County	www.sbtraiis.org	Santa Barbara County Board of Supervisors 123 East Anapamu Street Santa Barbara, CA 93101	Ms. Janet Wolf, Chair	123 East Anapamu Street Santa Barbara, CA 93101	Ms. Janet Wolf, Chair Santa Barbara County Board of Supervisors	Trai along the Gaviota Coast www.sbtrails.org
					, , ,		•	· · · · · · · · · · · · · · · · · · ·		
، ۲										•

<ul> <li>Tant concerned about the impacts of the Las Varas Ranch development on coastal trails and access. I respectfully request that the Board of Supervisors:</li> <li>Support your Planning Commission and ensure that the project Environmental Impact Report is revised to fully address project impacts.</li> <li>Protect historic informal public coastal access to Edwards Point.</li> <li>Support the County's Coastal Plan that identifies Edwards Point as a Coastal Trail and protect blufftop open space on Las Varas Ranch!</li> <li>Support the County's Coastal Plan that identifies Edwards Point as a Coastal Plan.</li> <li>Plant and access to Edwards Point as a Coastal Varas Ranch!</li> <li>Support the County's Coastal Ranch!</li> <li>Support the County's Coa</li></ul>	<ul> <li>Iran concerned about the impacts of the Board of Supervisors:</li> <li>Support your Planning Commission and ensure that the Board of Supervisors:</li> <li>Protect historic informal public coastal access to Edwards Point.</li> <li>Require dedication of an easement for a nearshore California Coastal Trail.</li> <li>Support the County's Coastal Plan that identifies Edwards Point as a Coastal Park.</li> <li>Please do everything possible to acquire a nearshore California Coastal Park.</li> <li>Marka Marka Marka Marka Strategy and Strategy an</li></ul>	<ul> <li>Protect historic informal public coastal access to Edwards Point.</li> <li>Require dedication of an easement for a nearshore California Coastal Trail.</li> <li>Support the County's Coastal Plan that identifies Edwards Point as a Coastal Trail and protect blufftop open space on Las Varas Ranch!         <ul> <li>Aldfelie</li> <li>Support Area access to Edwards Point.</li> </ul> </li> <li>Goastal Plan that identifies Edwards Point as a Coastal Trail and protect blufftop open space on Las Varas Ranch!         <ul> <li>Aldfelie</li> <li>Muis e</li> <li>Support Area access to Edwards Point.</li> </ul> </li> <li>Signature, I Mu benefits. Thus project discontence for more than the transformation of t</li></ul>
Trail along the Gaviota Coast www.sbtrails.org Ms. Janet Wolf, Chair Santa Barbara County Board of Supervisors 123 East Anapamu Street Santa Barbara, CA 93101	Ms. Janet Wolf, Chair Santa Barbara County Board of Supervisors 123 East Anapamu Street Santa Barbara, CA 93101	Ms. Janet Wolf, Chair Santa Barbara County Board of Supervisors 123 East Anapamu Street Santa Barbara, CA 93101
Δ		
		, , ,



And Salen Biston, MA	<ul> <li>Require dedication of an easement for a nearshore California Coastal Trail.</li> <li>Support the County's Coastal Plan that identifies Edwards Point as a Coastal Park.</li> <li>Please do everything possible to acquire a nearshore California Coastal Trail and protect blufftop open space on Las Varas Ranch!</li> </ul>	<ul> <li>I am concerned about the impacts of the Las Varas Ranch development on coastal trails and access. I respectfully request that the Board of Supervisors:</li> <li>Support your Planning Commission and ensure that the project Environmental Impact Report is revised to fully address project impacts.</li> <li>Protect historic informal public coastal access to Edwards Point.</li> </ul>	Chizabeth McGee Los Angeles	Sinnature	<ul> <li>Protect historic informal public coastal access to Edwards Point.</li> <li>Require dedication of an easement for a nearshore California Coastal Trail.</li> <li>Support the County's Coastal Plan that identifies Edwards Point as a Coastal Park.</li> <li>Please do everything possible to acquire a nearshore California Coastal Trail and protect blufftop open space on Las Varas Ranch!</li> </ul>	<ul> <li>I am concerned about the impacts of the Las Varas Ranch development on coastal trails and access. I respectfully request that the Board of Supervisors:</li> <li>Support your Planning Commission and ensure that the project Environmental Impact Report is revised to fully address project impacts.</li> </ul>	Waydinke Trigiter Hope Rouch Annox	allow the trail to be in a favorable location	Allow for development with restrictions that	<ul> <li>Support your remining Commission and ensure that the project Environmental Impact Report is revised to fully address project impacts.</li> <li>Protect historic informal public coastal access to Edwards Point.</li> <li>Require dedication of an easement for a nearshore California Coastal Irail.</li> <li>Support the County's Coastal Plan that identifies Edwards Point as a Coastal Park.</li> <li>Please do everything possible to acquire a nearshore California Coastal Trail and</li> </ul>
<b>Board of Supervisors</b> 123 East Anapamu Street Santa Barbara, CA 93101	Ms. Janet Wolf, Chair Santa Barbara County	Gaviota Coast www.sbtrails.org		Santa barbara County Board of Supervisors 123 East Anapamu Street Santa Barbara, CA 93101	Ms. Janet Wolf, Chair	Gaviota Coast	· · ·	<b>Ex. Board of Supervisors</b> 123 East Anapamu Street Santa Barbara, CA 93101	Ms. Janet Wolf, Chair <b>Santa Barbara County</b>	•
I		I				<u> </u>				
				•		•			۰.	•
۵.			· · ·			· , •	· ·			



· .

.

Shamion May	<ul> <li>Protect historic informal public coastal access to Edwards Point.</li> <li>Require dedication of an easement for a nearshore California Coastal Trail.</li> <li>Support the County's Coastal Plan that identifies Edwards Point as a Coastal Plan.</li> <li>Please do everything possible to acquire a nearshore California Coastal Trail and protect blufftop open space on Las Varas Ranch!</li> <li>A Cacestal Han Net in Support of Two Ject</li> <li>Grouestal Varas Ranch</li> <li>Signature</li> <li>Signature</li> <li>Point Name</li> </ul>	<ul> <li>Dear Chair Wolf and Board Members,</li> <li>I am concerned about the impacts of the Las Varas Ranch development on coastal trails and access. I respectfully request that the Board of Supervisors:</li> <li>Support your Planning Commission and ensure that the project Environmental Impact Report is revised to fully address project Impacts.</li> </ul>	<ul> <li>Support your Planning Commission and ensure that the project Environmental Impact Report is revised to fully address project impacts.</li> <li>Protect historic informal public coastal access to Edwards Point.</li> <li>Require dedication of an easement for a nearshore California Coastal Trail.</li> <li>Support the County's Coastal Plan that identifies Edwards Point as a Coastal Park.</li> <li>Please do everything possible to acquire a nearshore California Coastal Park.</li> <li>Please do everything possible to acquire a nearshore California Coastal Trail and protect blufftop open space on Las Varas Ranch!</li> <li>Chartse A. A. W. K. A. W. K. A. Support Support Support Support A. Support A. Support A. Support Support Support Support A. Support A. Support A. Support Support Support Support A. Support A. Support A. Support A. Support Support</li></ul>	Impact Report is revised to tuly address project impacts. Protect historic informal public coastal access to Edwards Point. Require dedication of an easement for a nearshore California Coastal Trail. Support the County's Coastal Plan that identifies Edwards Point as a Coastal Park. Please do everything possible to acquire a nearshore California Coastal Trail and protect blufflop open space on Las Varas Ranch! <u>May May La U</u> <u>Signature</u> <u>Signature</u> <u>Fint Name</u> Trails and access. I respectfully request that the Board of Supervisors.	AWINI MANJER BUNEWA
	Ms. Janet Wolf, Chair Santa Barbara County Board of Supervisors 123 East Anapamu Street Santa Barbara, CA 93101	Supporting the Galifornia Coastal Trail along the Gaviora Coast Www.sbtrails.org	Ms. Janet Wolf, Chair <b>Santa Barbara County</b> <b>Board of Supervisors</b> 123 <sup>-</sup> East Anapamu Street Santa Bárbara, CA 93101	Ms. Janet Wolf, Chair Santa Barbara County Board of Supervisors 123 East Anapamu Street Santa Barbara, CA 93101	
		· · · · · · · · · · · · · · · · ·			· · · ·
			· · ·		
ه	<b>3</b>				

Impact Report is revised to thilly address project impacts	Amilia Julia Jonatule Amanda Caswell UCSB Print Name	Please do everything possible to acquire a nearshore California Coastal Trail and protect bluftop open space on Las Varas Ranch!	<ul> <li>Support the County's Coastal Plan that identifies Edwards Point as a Coastal Park.</li> </ul>	<ul> <li>Require dedication of an easement for a nearshore California Coastal Trail.</li> </ul>	<ul> <li>Protect historic informal public coastal access to Edwards Point.</li> </ul>	<ul> <li>Support your Planning Commission and ensure that the project Environmental Impact Report is revised to fully address project impacts.</li> </ul>	I am concerned about the impacts of the Las Varas Ranch development on coastal trails and access. I respectfully request that the Board of Supervisors:	Dear Chair Wolf and Board Members,
	Santa Barbara County Board of Supervisors 123 East Anapamu Street Santa Barbara, CA 93101	Ms. Janet Wolf, Chair					Trail along the Gaviota Coast	Supporting the California Coastal

•

. 1

÷

•

¥ .

~...

	ACLESS FOR PLATE ENTRy TH'S wown PAN FUL PLACE. Signature White White NEIL WHITE community of Residence	<ul> <li>I am concerned about the impacts of the Las Varas Ranch development on coastal trails and access. I respectfully request that the Board of Supervisors:</li> <li>Support your Planning Commission and ensure that the project Environmental Impact Report is revised to fully address project impacts.</li> <li>Protect historic informal public coastal access to Edwards Point.</li> <li>Require dedication of an easement for a nearshore California Coastal Trail.</li> <li>Support the County's Coastal Plan that identifies Edwards Point as a Coastal Park.</li> <li>Please do everything possible to acquire a nearshore California Coastal Trail and protect blufftop open space on Las Varas Ranch!</li> <li>LEMASE KREW TH'S AREA OVER</li> </ul>	well-being of eitiesa the well-being of eitiesa the Weltayut North Weltayut North	<ul> <li>Support your Planning Commission and ensure that the project Environmental Impact Report is revised to fully address project impacts.</li> <li>Protect historic informal public coastal access to Edwards Point.</li> <li>Require dedication of an easement for a nearshore California Coastal Trail.</li> <li>Support the County's Coastal Plan that identifies Edwards Point as a Coastal Park.</li> <li>Please do everything possible to acquire a nearshore California Coastal Trail and protect blufftop open space on Las Varas Ranch!</li> </ul>	Signature Signat	<ul> <li>Train concerned about the Impacts or the Las Varas Kanch development on coastal trails and access. I respectfully request that the Board of Supervisors:</li> <li>Support your Planning Commission and ensure that the project Environmental Impact Report is revised to fully address project impacts.</li> <li>Protect historic informal public coastal access to Edwards Point.</li> <li>Require dedication of an easement for a nearshore California Coastal Trail.</li> <li>Support the County's Coastal Plan that identifies Edwards Point as a Coastal Park.</li> </ul>	Servare Sam White Sam White Community of Residence	<ul> <li>I am concerned about the impacts of the Las Varas Kanch development on coastal trails and access. I respectfully request that the Board of Supervisors:</li> <li>Support your Planning Commission and ensure that the project Environmental Impact Report is revised to fully address project impacts.</li> <li>Protect historic informal public coastal access to Edwards Point.</li> <li>Require dedication of an easement for a nearshore California Coastal Trail.</li> <li>Support the County's Coastal Plan that identifies Edwards Point as a Coastal Park.</li> <li>Please do everything possible to acquire a nearshore California Coastal Trail and protect blufftop open space on Las Varas Ranch!</li> </ul>
	<b>Board of Supervisors</b> 123 East Anapamu Street Santa Barbara, CA 93101	Trail along the Gaviota Coast www.sbtrails.org	<b>Board of Supervisors</b> 123 East Anapamu Street Santa Barbara, CA 93101 Calfornia Coastal	Ms. Janet Wolf, Chair Santa Barbara County	Ms. Janet Wolf, Chair <b>Santa Barbara County</b> <b>Board of Supervisors</b> 123 East Anapamu Street Santa Barbara, CA 93101	Gaviota Coast www.sbtrails.org	Santa Barbara County Board of Supervisors 123 East Anapamu Street Santa Barbara, CA 93101	Gaviota Coast www.sbrails.org
, <b>د</b>		· · ·						

MAINAAN access	15 1/21 11 m 300	Sty a to a	Please do everything possible to acquire a nearshore California Coastal Trail and protect blufftop open space on Las Varas Ranch!	<ul> <li>Support the County's Coastal Plan that identifies Edwards Point as a Coastal Park.</li> </ul>	<ul> <li>Require dedication of an easement for a nearshore California Coastal Trail.</li> </ul>	<ul> <li>Protect historic informal public coastal access to Edwards Point.</li> </ul>	<ul> <li>Support your Planning Commission and ensure that the project Environmental Impact Report is revised to fully address project impacts.</li> </ul>	trails and access. I respectfully request that the Board of Supervisors:	Tam concerned apolit the impacts of the Las Varas Kanch development on coastal	Jam         WINTC         Janta Date           Print Name         Community of Residence						Please do everything possible to acquire a nearshore California Coastal Trail and protect blufftop open space on Las Varas Ranch!	<ul> <li>Support the County's Coastal Plan that identifies Edwards Point as a Coastal Park.</li> </ul>	<ul> <li>Require dedication of an easement for a nearshore California Coastal Trail.</li> </ul>	<ul> <li>Protect historic informal public coastal access to Edwards Point.</li> </ul>	<ul> <li>Support your Planning Commission and ensure that the project Environmental Impact Report is revised to fully address project impacts.</li> </ul>	i am concerned about the impacts of the Las Varas Kanch development on coastal trails and access. I respectfully request that the Board of Supervisors:
<b>Board of Supervisors</b>	Santa Barbara County	Ms. Janet Wolf, Chair	3			-		Gaviota Loast www.sbtrails.org			-	Santa Barbara, CA 93101	123 East Anapamu Street	Santa Barbara County Board of Supervisors	Ms. Janet Wolf, Chair	· · ·					Gaviota Coast
	•				•	•		4. <b>4</b>			· · · · · · · · · · · · · · · · · · ·			. <b>.</b>	•						
			ı	•	•															×	

Please do everything possible to acquire a nearshore California Coastal Trail and protect blufftop open space on Las Varas Ranch! trails and access. I respectfully request that the Board of Supervisors Please do everything possible to acquire a nearshore California Coastal Trail and protect blufftop open space on Las Varas Ranch! ease do everything possible to acquire a nearshore California Coastal Trail and otect.blufftop open space on Las Varas Ranch! Support the County's Coastal Plan that identifies Edwards Point as a Coastal Park Require dedication of an easement for a nearshore California Coastal Trail Protect historic informal public coastal access to Edwards Point. Support your Planning Commission and ensure that the project Environmental Impact Report is revised to fully address project impacts. Support the County's Coastal Plan that identifies Edwards Point as a Coastal Park. Require dedication of an easement for a nearshore California Coastal Trail. Protect historic informal public coastal access to Edwards Point. Support your Planning Commission and ensure that the project Environmental Impact Report is revised to fully address project impacts. Mei Li Support the County's Coastal Plan that identifies Edwards Point as a Coastal Park Require dedication of an easement for a nearshore California Coastal Trail. 1 really 2010 2 ନ lease. Strongly volue Gan iota Me Ð 200 the tran I very prouch R DWA Veally Support 2 S thur -The 6 the project! CORD really Constal LS (N/1/15th Consta pr x Par Santa Barbara, CA 93101 123 East Anapamu Street **Board of Supervisors** Santa Barbara County Ms. Janet Wolf, Chair Santa Barbara, CA 93101 **Board of Supervisors** Santa Barbara County Ms. Janet Wolf, Chair 123 East Anapamu Street Santa Barbara, CA 93101 **Board of Supervisors** Santa Barbara County Ms. Janet Wolf, Chair 123 East Anapamu Street

Fi

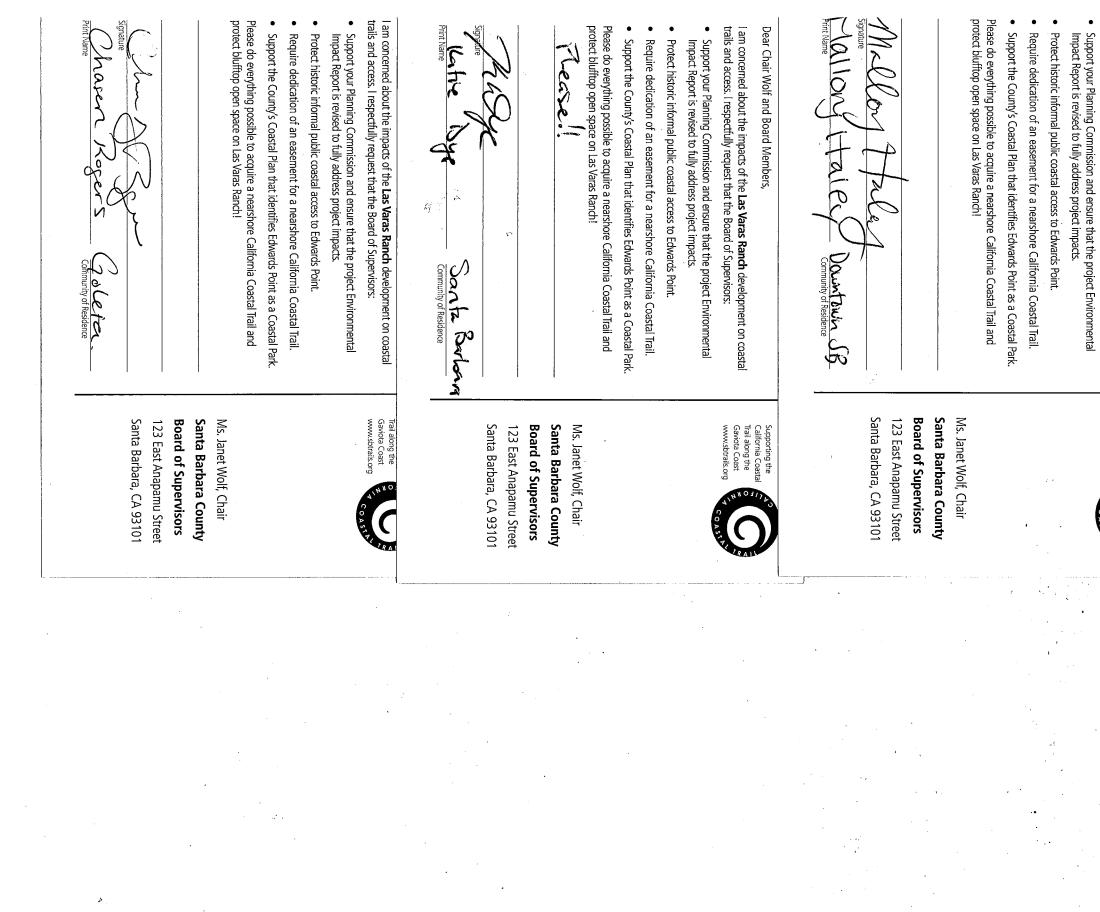
Mm B

Pluse support access to a catalynia cauged with and notection to the invitancent for any any appoint. I am concerned about the impacts of the Las Varas Ranch development on coastal trails and access. I respectfully request that the Board of Supervisors: Therese Soon Please do everything possible to acquire a nearshore California Coastal Trail and protect blufftop open space on Las Varas Ranch! trails and access. I respectfulity request that the Board of Supervisors: Support the County's Coastal Plan that identifies Edwards Point as a Coastal Park. Require dedication of an easement for a nearshore California Coastal Trail. Protect historic informal public coastal access to Edwards Point. Support your Planning Commission and ensure that the project Environmental Impact Report is revised to fully address project impacts. Support your Planning Commission and ensure that the project Environmental Impact Report is revised to fully address project impacts. Maciones Community of Residence Santa Barbara, CA 93101 123-East Anapamu Street **Board of Supervisors** Santa Barbara County Ms. Janet Wolf, Chair

Protect historic informal public coastal access to Edwards Point.

DAC; Print Name Signatur r an concerned about the impacts of the **cas varies mancin** develop trails and access. I respectfully request that the Board of Supervisors Please do everything possible to acquire a nearshore California Coastal Trail and protect blufftop open space on Las Varas Ranch! Please do everything possible to acquire a nearshore California Coastal Trail and protect blufftop open space on Las Varas Ranch! Please do everything possible to acquire a nearshore California Coastal Trail and protect blufftop open space on Las Varas Ranch! The hat's who Support the County's Coastal Plan that identifies Edwards Point as a Coastal Park. Require dedication of an easement for a nearshore California Coastal Trail. Protect historic informal public coastal access to Edwards Point. Support your Planning Commission and ensure that the project Environmental Impact Report is revised to fully address project impacts. Support the County's Coastal Plan that identifies Edwards Point as a Coastal Park Require dedication of an easement for a nearshore California Coastal Trail Protect historic informal public coastal access to Edwards Point. Support your Planning Commission and ensure that the project Environmental Impact Report is revised to fully address project impacts. leuse the J 1.521 P Q Cast 202 Johnson preserve Garb of for walking. Icomp ナイタ the share access to Community of Resi coasta ( Mosvare Co 7 S. alcess 123 East Anapamu Street Santa Barbara, CA 93101 **Board of Supervisors** Santa Barbara County Ms. Janet Wolf, Chair Santa Barbara, CA 93101 123 East Anapamu Street **Board of Supervisors** Santa Barbara County Ms. Janet Wolf, Chair Santa Barbara, CA 93101 **Board of Supervisors** Santa Barbara County Ms. Janet Wolf, Chair 123 East Anapamu Street aviota Coast www.sbtrails.org


٠ Print Name Please do everything possible to acquire a nearshore California Coastal Trail and protect blufftop open space on Las Varas Ranch! trails and access. I respectfully request that the Board of Supervisors: Support the County's Coastal Plan that identifies Edwards Point as a Coastal Park. Require dedication of an easement for a nearshore California Coastal Trail. Protect historic informal public coastal access to Edwards Point. Support the County's Coastal Plan that identifies Edwards Point as a Coastal Park Protect historic informal public coastal access to Edwards Point. Support your Planning Commission and ensure that the project Environmental Impact Report is revised to fully address project impacts. Require dedication of an easement for a nearshore California Coastal Trail. Z SANTIA BARBARD Z Santa Barbara, CA 93101 **Board of Supervisors** Gaviota Coast www.sbtrails.org 123 East Anapamu Street Santa Barbara County Ms. Janet Wolf, Chair

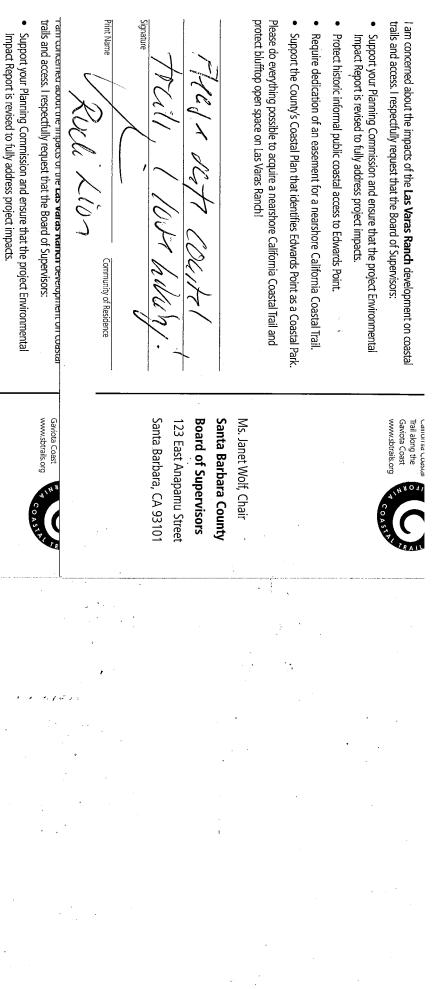


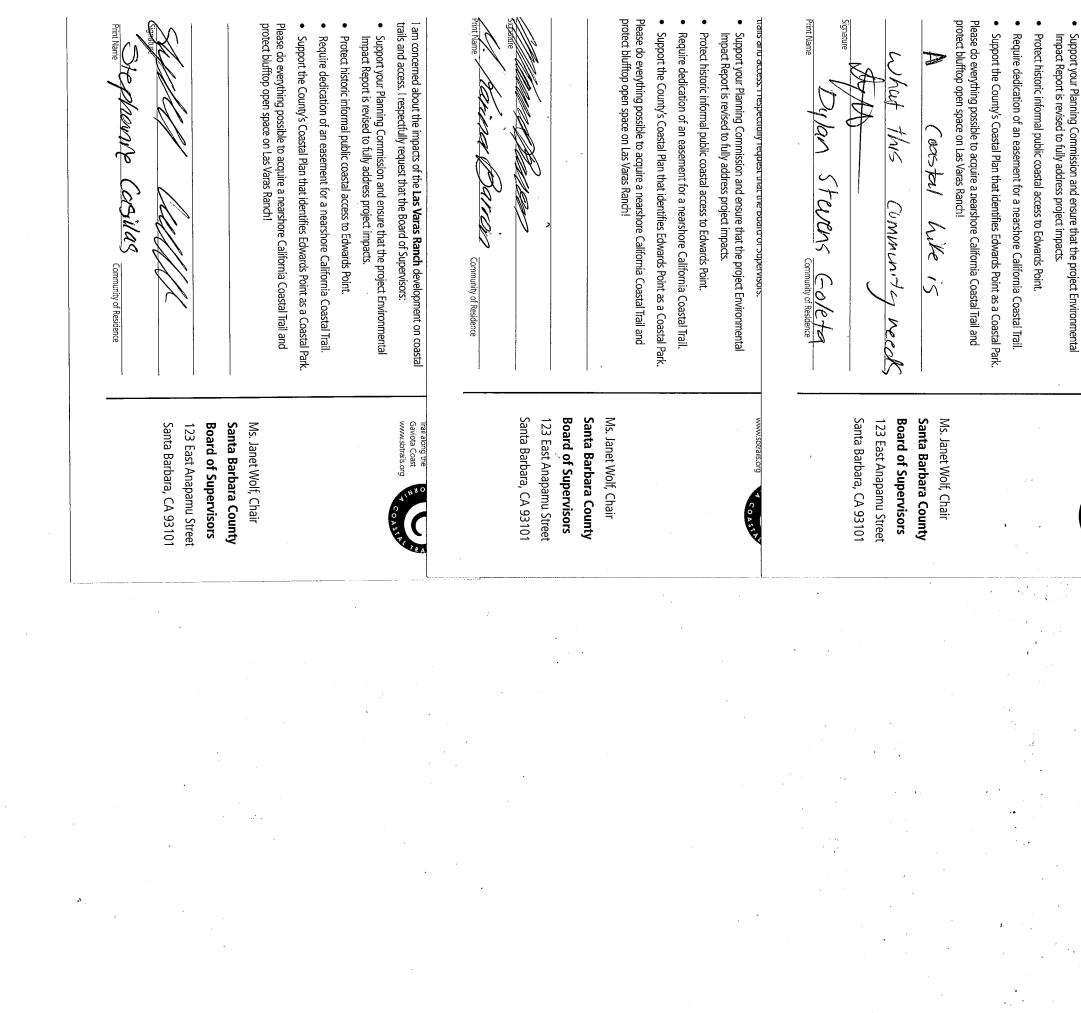
Tear criain wonr and board members, I am concerned about the impacts of the Las Varas Ranch development on coastal trails and access. I respectfully request that the Board of Supervisors:	Sertine Reites Santa Bertinera			protect blufftop open space on Las Varas Ranch!	<ul> <li>Support the County's Coastal Plan that identifies Edwards Point as a Coastal Park.</li> </ul>	<ul> <li>Require dedication of an easement for a nearshore California Coastal Trail.</li> </ul>	<ul> <li>Protect historic informal public coastal access to Edwards Point.</li> </ul>	<ul> <li>Support your Planning Commission and ensure that the project Environmental Impact Bonnet is revised to fully address project impacts</li> </ul>	I am concerned about the impacts of the Las Varas Ranch development on coastal trails and access. I respectfully request that the Board of Supervisors:
California Coastal		123 East Anapamu Street Santa Barbara, CA 93101	Santa Barbara County Board of Supervisors	Ms. Janet Wolf, Chair				CAN PARTY	California Coastal Trail along the Gaviota Coast www.sbtrails.org
	· · · · · · · · · · · · · · · · · · ·				2. . 1				
				•					
	•		: 2						•

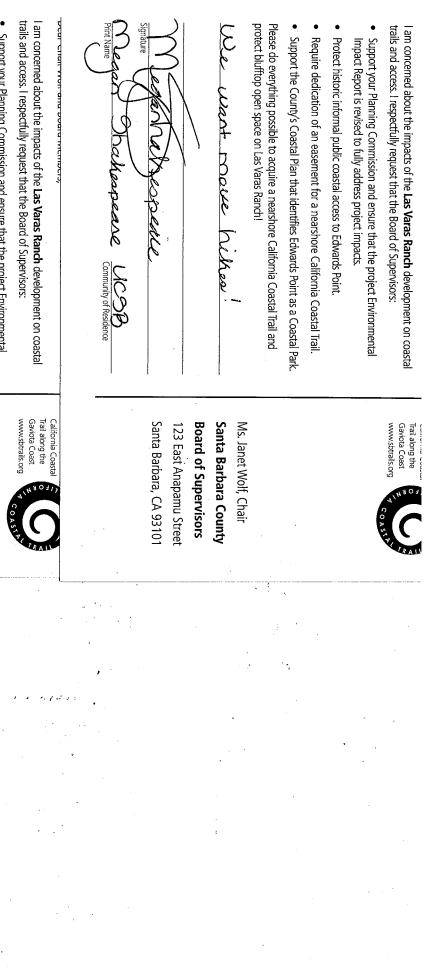
Please do everything possible to acquire a nearshore California Coastal Trail and protect blufftop open space on Las Varas Ranch!	<ul> <li>I am concerned about the impacts of the Las Varas Ranch development on coastal trails and access. I respectfully request that the Board of Supervisors:</li> <li>Support your Planning Commission and ensure that the project Environmental Impact Report is revised to fully address project impacts.</li> <li>Protect historic informal public coastal access to Edwards Point.</li> <li>Require dedication of an easement for a nearshore California Coastal Trail.</li> <li>Support the County's Coastal Plan that identifies Edwards Point as a Coastal Park.</li> </ul>	When any an taba	<ul> <li>Require dedication of an easement for a nearshore California Coastal Trail.</li> <li>Support the County's Coastal Plan that identifies Edwards Point as a Coastal Park.</li> <li>Please do everything possible to acquire a nearshore California Coastal Trail and protect blufftop open space on Las Varas Ranch!</li> <li><i>Elise Behbeharmicanscore acquises Shore acquest Strail Strail Coastal Trail and Please and Plan that Ital Coastal Plan that identifies Edwards Point as a Coastal Park.</i></li> </ul>	<ul> <li>T am concerned about the Impacts of the Las Varas Kanch development on coastal trails and access. I respectfully request that the Board of Supervisors:</li> <li>Support your Planning Commission and ensure that the project Environmental Impact Report is revised to fully address project impacts.</li> <li>Protect historic informal public coastal access to Edwards Point</li> </ul>	Signeture Aliua Douash AH Print Name	Please do everything possible to acquire a nearshore California Coastal Trail and protect blufftop open space on Las Varas Ranch!	<ul> <li>Support your Planning Commission and ensure that the project Environmental Impact Report is revised to fully address project impacts.</li> <li>Protect historic informal public coastal access to Edwards Point.</li> <li>Require dedication of an easement for a nearshore California Coastal Trail.</li> <li>Support the County's Coastal Plan that identifies Edwards Point as a Coastal Park.</li> </ul>
Ms. Janet Wolf, Chair <b>Santa Barbara County</b> <b>Board of Supervisors</b> 123 East Anapamu Street Santa Barbara, CA 93101	California Coastal Trail along the Gaviota Coast www.sbtrails.org	123 East Anapamu Street Santa Barbara, CA 93101	Ms. Janet Wolf, Chair Santa Barbara County Board of Supervisors	Gaviota Coast www.sbtrails.org	<b>Board of Supervisors</b> 123 East Anapamu Street Santa Barbara, CA 93101	Ms. Janet Wolf, Chair Santa Barbara County	
				[			
						<b>v</b> .	•
٨		· · ·					


I am concerned about the impacts of the Las Varas Ranch development on coastal trails and access. I respectfully request that the Board of Supervisors: Print Name Buy Benschury Signature Please do everything possible to acquire a nearshore California Coastal Trail and protect blufftop open space on Las Varas Ranch! Protect historic informal public coastal access to Edwards Point. Support your Planning Commission and ensure that the project Environmental Impact Report is revised to fully address project impacts. I am concerned about the impacts of the Las Varas Ranch development on coastal trails and access. I respectfully request that the Board of Supervisors: Support the County's Coastal Plan that identifies Edwards Point as a Coastal Park. est. bos Require dedication of an easement for a nearshore California Coastal Trail. 7 the area SUS (m) Just Mouril Community of Resider Very excit Cairornia Coastai Trail along the Gaviota Coast www.sbtrails.org California Coastal Trail along the Gaviota Coast www.sbtrails.org 123 East Anapamu Street Santa Barbara, CA 93101 **Board of Supervisors** Santa Barbara County Ms. Janet Wolf, Chair ч. , ч • ×. 15 1 1 1.1200












I am concerned about the impacts of the Las Varas Ranch development on coastal trails and access. I respectfully request that the Board of Supervisors:  Support your Planning Commission and ensure that the project Environmental Impact Report is revised to fully address project impacts.	<ul> <li>trails and access. I respectfully request that the Board of Supervisors:</li> <li>Support your Planning Commission and ensure that the project Environmental Impact Report is revised to fully address project impacts.</li> <li>Protect historic informal public coastal access to Edwards Point.</li> <li>Require dedication of an easement for a nearshore California Coastal Trail.</li> <li>Support the County's Coastal Plan that identifies Edwards Point as a Coastal Park.</li> <li>Please do everything possible to acquire a nearshore California Coastal Trail and protect blufftop open space on Las Varas Ranch!</li> </ul>
Gaviota Coasti www.sbtrails.org	Ms. Janet Wolf, Chair Santa Barbara County Board of Supervisors 123 East Anapamu Street Santa Barbara, CA 93101
• • • • • • • • • • • • • • • • • • •	
•	

	Vi Aria Lardan SB. Print Name Community of Residence	Mr fund	673 Parklyine 1	Please do everything possible to acquire a nearshore California Coastal Trail and protect blufftop open space on Las Varas Ranch! Victoria (Lioudan)	<ul> <li>Require dedication of an easement for a nearshore California Coastal Trail.</li> <li>Support the County's Coastal Plan that identifies Edwards Point as a Coastal Park.</li> </ul>	<ul> <li>Impact Report is revised to fully address project impacts.</li> <li>Protect historic informal public coastal access to Edwards Point.</li> </ul>	<ul> <li>I am concerned about the impacts of the Las varias kanch development on coastal trails and access. I respectfully request that the Board of Supervisors:</li> <li>Support your Planning Commission and ensure that the project Environmental</li> </ul>	I am concerned shout the impacts of the I as Varas Banch development on coastal	Community of Residence	And Lerman G.B.		1721 W MUMATANEN QUY.	/ MAN / CLEMMEN	ett blufftop open space on I	<ul> <li>Support the County's Coastal Plan that identifies Edwards Point as a Coastal Park.</li> <li>Please do eventhing nostible to acquire a poarchore California Coastal Table and</li> </ul>	<ul> <li>Protect historic informal public coastal access to Edwards Point.</li> <li>Require dedication of an easement for a nearshore California Coastal Trail</li> </ul>	<ul> <li>Support your Planning Commission and ensure that the project Environmental Impact Report is revised to fully address project impacts.</li> </ul>	l am concerned about the impacts of the <b>Las Varas Ranch</b> development on coastal trails and access. I respectfully request that the Board of Supervisors:	Dear Chair Wolf and Board Members,	MK	Lever, Dy on & Kaley Juhn!	SM Clayton			protect blufftop open space on Las Varas Ranch!	<u></u>	<ul> <li>Require dedication of an easement for a nearshore California Coastal Trail.</li> <li>Support the County's Coastal Plan that identifies Edwards Doint as a Coastal Dark</li> </ul>	<ul> <li>Impact Report is revised to fully address project impacts.</li> <li>Protect historic informal public coastal access to Edwards Point.</li> </ul>
		123 East Anapamu Street Santa Barbara, CA 93101	Board of Supervisors	Ms. Janet Wolf, Chair			Gaviota Coast www.sbtrails.org	Tail along the			Santa Barbara, CA 93101	Board of Supervisors 123 East Anapamu Street	Santa Barbara County	Ms. Janet Wolf. Chair				Tail along the Gaviota Coast	Supporting the	es/ P		Santa Barbara, CA 93101	Board of Supervisors 123 East Anapamu Street	Santa Barbara County	Ms. Janet Wolf, Chair		•	
					······································			<u>L.</u>					••••••••••••••••••••••••••••••••••••••						1.		•		· · · · ·		· · · · · · · · · · · · · · · · · · ·		•	
	. ه			•																				•••			· · · · · · · · · · · · · · · · · · ·	

I am concerned about the impacts of the Las Varas Ranch development on coastar trails and access. I respectfully request that the Board of Supervisors: the coast & Britiney + Amanda Please do everything possible to acquire a nearshore California Coastal Trail and protect bluffop open space on Las Varas Ranch! Support your Planning Commission and ensure that the project Environmental Support your Planning Commission and ensure that the project Environmental Impact Report is revised to fully address project impacts. I am concerned about the impacts of the Las Varas Ranch development on coastal trails and access. I respectfully request that the Board of Supervisors: Protect historic informal public coastal access to Edwards Point. anie Sample Support the County's Coastal Plan that identifies Edwards Point as a Coastal Park. Require dedication of an easement for a nearshore California Coastal Trail. -מו כוומוו אאחוו פוות פתפות ואופוווטפולי We want to hike by ANS Gempie Gouta Continunity of Residence Gaviota Coast www.sbtrails.org Santa Barbara, CA 93101 123 East Anapamu Street **Board of Supervisors** Santa Barbara County Ms. Janet Wolf, Chair Supporting the California Coastal Trail along the Gaviota Coast www.sbtrails.org · •, 



Cors • Please do everything possible to acquire a nearshore California Coastal Trail and protect blufftop open space on Las Varas Ranch! T and concerned about the Impacts of the Las varas Kanch development on coasts trails and access. I respectfully request that the Board of Supervisors: をして trails and access. I respectfully request that the Board of Supervisors: Protect historic informal public coastal access to Edwards Point. Support your Planning Commission and ensure that the project Environmental Impact Report is revised to fully address project impacts. Support the County's Coastal Plan that identifies Edwards Point as a Coastal Park. Require dedication of an easement for a nearshore California Coastal Trail. Protect historic informal public coastal access to Edwards Point. Support your Planning Commission and ensure that the project Environmental Impact Report is revised to fully address project impacts. 101 25 Nedo Sanja of a the states for the Composit Santa Barbara, CA 93101 123 East Anapamu Street **Board of Supervisors** Santa Barbara County Ms. Janet Wolf, Chair Gaviota Coast www.sbtrails.org

- Require dedication of an easement for a nearshore California Coastal Trail. Protect historic informal public coastal access to Ed
- Please do everything possible to acquire a nearshore California Coastal Trail and protect blufftop open space on Las Varas Ranch! Support the County's Coastal Plan that identifies Edwards Point as a Coastal Park

Janine Richard hidulu Sandara

> Santa Barbara, CA 93101 Ms. Janet Wolf, Chair **Board of Supervisors** Santa Barbara County 123 East Anapamu Street



I am concerned about the impacts of the Las Varas Ranch development on coastal trails and access. I respectfully request that the Board of Supervisors:

- Support your Planning Commission and ensure that the project Environmental Impact Report is revised to fully address project impacts.
- Protect historic informal public coastal access to Edwards Point.
- Require dedication of an easement for a nearshore California Coastal Trail.
- Support the County's Coastal Plan that identifies Edwards Point as a Coastal Park.

Please do everything possible to acquire a nearshore California Coastal Trail and protect blufftop open space on Las Varas Ranch!



Santa Barbara, CA 93101

123 East Anapamu Street **Board of Supervisors** Santa Barbara County Ms. Janet Wolf, Chair

I am concerned about the impacts of the Las Varas Ranch development on coastal trails and access. I respectfully request that the Board of Supervisors:

T VUDIT ALLA DUALU IVIE

**Board of Supervisors** 123 East Anapamu Street Santa Barbara County Ms. Janet Wolf, Chair

Pease do everything possible to acquire a nearshore California Coastal Trail and protect blufftop open space on Las Varas Ranch!

Support the County's Coastal Plan that identifies Edwards Point as a Coastal Park

Require dedication of an easement for a nearshore California Coastal Irail.

Protect historic informal public coastal access to Edwards Point

Support your Planning Commission and ensure that the project Environmental Impact Report is revised to fully address project impacts.

Santa Barbara, CA 93101

<u>ralyanayi</u>

Senesac

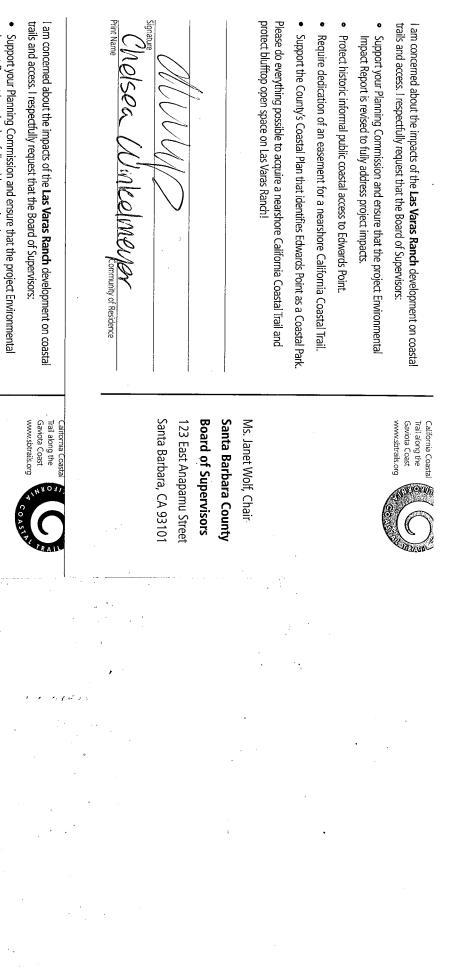
Saula Bauhanton

App as tasia I am concerned about the impacts of the Las Varas Ranch development on coastal trails and access. I respectfully request that the Board of Supervisors: Please do everything possible to acquire a nearshore California Coastal Trail and protect blufftop open space on Las Varas Ranch! I am concerned about the impacts of the Las Varas Ranch development on coastal trails and access. I respectfully request that the Board of Supervisors: Support your Planning Commission and ensure that the project Environmental Impact Report is revised to fully address project impacts. Support the County's Coastal Plan that identifies Edwards Point as a Coastal Park. Protect historic informal public coastal access to Edwards Point. Require dedication of an easement for a nearshore California Coastal Trail Support your Planning Commission and ensure that the project Environmental Impact Report is revised to fully address project impacts. No. Huner Luch Show & Old for community of Residence Santa Barbara, CA 93101 **Board of Supervisors** Santa Barbara County Ms. Janet Wolf, Chair Trail along the Gaviota Coast www.sbtrails.org 123 East Anapamu Street

Impact Report is revised to fully address project impacts. Protect historic informal public coastal access to Edwards Point. Require dedication of an easement for a nearshore California Coastal Trail. Support the County's Coastal Plan that identifies Edwards Point as a Coastal Park. Please do everything possible to acquire a nearshore California Coastal Trail and protect blufftop open space on Las Varas Ranch! CA about KHAA EVERY One Signature Signature Frint Name Print Name Print Name	And which when the provide the project Environmental	<ul> <li>Tam concerned about the Impacts of the Las varias Kanch development on coastal trails and access. I respectfully request that the Board of Supervisors:</li> <li>Support your Planning Commission and ensure that the project Environmental Impact Report is revised to fully address project impacts.</li> <li>Protect historic informal public coastal access to Edwards Point.</li> <li>Require dedication of an easement for a nearshore California Coastal Trail.</li> <li>Support the County's Coastal Plan that identifies Edwards Point as a Coastal Park.</li> <li>Please do everything possible to acquire a nearshore California Coastal Trail and protect blufftop open space on Las Varias Ranch!</li> </ul>	Signature Lina Balance Print Name Community of Residence	<ul> <li>Dear Chair Wolf and Board Members,</li> <li>I am concerned about the impacts of the Las Varas Ranch development on coastal trails and access. I respectfully request that the Board of Supervisors:</li> <li>Support your Planning Commission and ensure that the project Environmental Impact Report is revised to fully address project impacts.</li> <li>Protect historic informal public coastal access to Edwards Point.</li> <li>Require dedication of an easement for a nearshore California Coastal Trail.</li> <li>Support the County's Coastal Plan that identifies Edwards Point as a Coastal Park.</li> <li>Please do everything possible to acquire a nearshore California Coastal Trail and protect blufftop open space on Las Varas Ranch!</li> </ul>	Supported builting possible to acquire a nearsnore California Coastal Trail and protect bluffiop open space on Las Varas Ranch!
Ms. Janet Wolf, Chair <b>Santa Barbara County</b> <b>Board of Supervisors</b> 123 East Anapamu Street Santa Barbara, CA 93101	Santa Barbara County Board of Supervisors 123 East Anapamu Street Santa Barbara, CA 93101 Gavota Coast	Gaviota Coast www.sbtrails.org	Ms. Janet Wolf, Chair Santa Barbara County Board of Supervisors 123 East Anapamu Street Santa Barbara, CA 93101	Supporting the California Coasta Gavicat Coast www.sbtrails.org	Ms. Janet Wolf, Chair Santa Barbara County Board of Supervisors 123 East Anapamu Street Santa Barbara, CA 93101
۵.					

		<ul> <li>Support the County's Coastal Plan that locatines Edwards Point as a Coastal Park.</li> <li>Please do everything possible to acquire a nearshore California Coastal Trail and protect blufftop open space on Las Varas Ranch!</li> </ul>	<ul> <li>Require dedication of an easement for a nearshore California Coastal Trail.</li> </ul>	<ul> <li>Protect historic informal public coastal access to Edwards Point.</li> </ul>	<ul> <li>Support your Planning Commission and ensure that the project Environmental Impact Report is revised to fully address project impacts.</li> </ul>	I am concerned about the impacts of the Las Varas Ranch development on coastal trails and access. I respectfully request that the Board of Supervisors:	Dear Chair Wolf and Board Members,	Print Name Whit Arror SB . Community of Residence	Signature			Please do everything possible to acquire a nearshore California Coastal Trail and protect blufftop open space on Las Varas Ranch!	<ul> <li>Support the County's Coastal Plan that identifies Edwards Point as a Coastal Park.</li> </ul>	<ul> <li>Require dedication of an easement for a nearshore California Coastal Trail.</li> </ul>	<ul> <li>Protect historic informal public coastal access to Edwards Point.</li> </ul>	<ul> <li>Support your Planning Commission and ensure that the project Environmental Impact Report is revised to fully address project impacts.</li> </ul>	trails and access. I respectfully request that the Board of Supervisors:
Board of Supervisors	Ms. Janet Wolf, Chair Santa Barbara County		, ,	, -		Trail along the Gavora Coast	California Coastal		Santa Barbara, CA 93101	Board of Supervisors	Ms. Janet Wolf, Chair			-		60.54	Gaviota Coast www.sbtraik.org
				* *		,	· · · · · ·	 <u> </u>			•						
			·:			į.									~		

		- Support your Planning Commission and ensure that the project Environmental Impact Report is revised to fully address project impacts Protect historic informal public coastal access to Edwards Point.	<ul> <li>Require dedication of an easement for a nearshore California Coastal Trail.</li> <li>Support the County's Coastal Plan that identifies Edwards Point as a Coastal Park.</li> <li>Please do everything possible to acquire a nearshore California Coastal Trail and protect blufftop open space on Las Varas Ranch!</li> <li>Please o. N. Hur Yull used - It</li> <li>S. E. Much included - Will walk accurate of the second se</li></ul>	<ul> <li>I am concerned about the impacts of the Las Varas Ranch development on coastal trails and access. I respectfully request that the Board of Supervisors:</li> <li>Support your Planning Commission and ensure that the project Environmental Impact Report is revised to fully address project impacts.</li> <li>Protect historic informal public coastal access to Edwards Point.</li> </ul>	Impact Report is revised to tuly address project Impacts. Protect historic informal public coastal access to Edwards Point. Require dedication of an easement for a nearshore California Coastal Trail. Support the County's Coastal Plan that identifies Edwards Point as a Coastal Park. Please do everything possible to acquire a meanshore California Coastal Park. Please do everything possible to acquire a meanshore California Coastal Park. Please do everything possible to acquire a meanshore California Coastal Trail and protect blufftop open space on Las Varas Ranch! Tama Coastal Plan that identifies Edwards Point as a Coastal Park. Loand Dye to have access along human a coastal Park. Max Winkelmeyer Community of Residence Phrit Name
	Ms. Janet Wolf, Chair <b>Santa Barbara County</b> <b>Board of Supervisors</b> 123 East Anapamu Street Santa Barbara, CA 93101	COAS	Ms. Janet Wolf, Chair <b>Santa Barbara County</b> <b>Board of Supervisors</b> 123 East Anapamu Street Santa Barbara, CA 93101	Trail along the Gaviota Coast www.sbtrails.org	Ms. Janet Wolf, Chair Santa Barbara County Board of Supervisors 9,7 123 East Anapamu Street N Santa Barbara, CA 93101
		, _ , , _ , , _ , _ , _ , , _ , , _ , , _ , , _ , , _ , , _ , , _ , , _ , , _ , , _ , , , _ ,		l.	
. <b>د</b>	• • • •				



<ul> <li>Support your Planning Commission and ensure that the project Environmental Impact Report is revised to fully address project Impacts.</li> <li>Protect historic informal public coastal access to Edwards Point.</li> <li>Require dedication of an easement for a nearshore California Coastal Trail.</li> <li>Support the County's Coastal Plan that identifies Edwards Point as a Coastal Park.</li> <li>Please do everything possible to acquire a nearshore California Coastal Trail and protect bufftop open space on Las Varas Ranch!</li> <li>Mike and Jan Based deal Realing and the County of the Standard S</li></ul>	<ul> <li>Support the County's Coastal Hart the true county is a coastal Frank.</li> <li>Please do everything possible to acquire a nearshore California Coastal Trail and protect blufftop open space on Las Varas Ranch!</li> <li>Signature</li> <li>Signature<th><ul> <li>I am concerned about the impacts of the Las Varas Ranch development on coastal trails and access. I respectfully request that the Board of Supervisors:</li> <li>Support your Planning Commission and ensure that the project Environmental Impact Report is revised to fully address project impacts.</li> <li>Protect historic informal public coastal access to Edwards Point.</li> <li>Support the County's Coastal Plan that identifies Edwards Point as a Coastal Park.</li> <li>Please do everything possible to acquire a nearshore California Coastal Park.</li> <li>Please do everything possible to acquire a nearshore California Coastal Park.</li> <li>Please do everything possible to acquire a nearshore California Coastal Park.</li> <li>Please do everything possible to acquire a nearshore California Coastal Park.</li> <li>Please do everything possible to acquire a nearshore California Coastal Park.</li> <li>Please do everything possible to acquire a nearshore California Coastal Park.</li> <li>Please do everything possible to acquire a nearshore California Coastal Park.</li> <li>Please do everything possible to acquire a nearshore California Coastal Park.</li> <li>A HIQA LA LA</li></ul></th><th>רומו אטון מוע טעמע ואפוווטפו<u>ל</u></th></li></ul>	<ul> <li>I am concerned about the impacts of the Las Varas Ranch development on coastal trails and access. I respectfully request that the Board of Supervisors:</li> <li>Support your Planning Commission and ensure that the project Environmental Impact Report is revised to fully address project impacts.</li> <li>Protect historic informal public coastal access to Edwards Point.</li> <li>Support the County's Coastal Plan that identifies Edwards Point as a Coastal Park.</li> <li>Please do everything possible to acquire a nearshore California Coastal Park.</li> <li>Please do everything possible to acquire a nearshore California Coastal Park.</li> <li>Please do everything possible to acquire a nearshore California Coastal Park.</li> <li>Please do everything possible to acquire a nearshore California Coastal Park.</li> <li>Please do everything possible to acquire a nearshore California Coastal Park.</li> <li>Please do everything possible to acquire a nearshore California Coastal Park.</li> <li>Please do everything possible to acquire a nearshore California Coastal Park.</li> <li>Please do everything possible to acquire a nearshore California Coastal Park.</li> <li>A HIQA LA LA</li></ul>	רומו אטון מוע טעמע ואפוווטפו <u>ל</u>
Ms. Janet Wolf, Chair Santa Barbara County Board of Supervisors 123 East Anapamu Street Santa Barbara, CA 93101	Ms. Janet Wolf, Chair Santa Barbara County Board of Supervisors 123 East Anapamu Street Santa Barbara, CA 93101 Supporting the California Coasta Tail along the Gaviota Coast	Ms. Janet Wolf, Chair Santa Barbara County Board of Supervisors 123 East Anapamu Street Santa Barbara, CA 93101	California Coastal
			• • • • • • • •

I am concerned about the impacts of the Las Varas Ranch development on coastal flow and is the figue to Please do everything possible to acquire a nearshore California Coastal Trail and protect blufftop open space on Las Varas Ranch! 5 I am concerned about the impacts of the Las Varas Ranch development on coastal trails and access. I respectfully request that the Board of Supervisors: Dear Chair Wolt and Board Members, NU KATAW Support the County's Coastal Plan that identifies Edwards Point as a Coastal Park. Require dedication of an easement for a nearshore California Coastal Trail. Protect historic informal public coastal access to Edwards Point. Support your Planning Commission and ensure that the project Environmental Impact Report is revised to fully address project impacts. כוומוו עעטוו מווע מטמוע ועופוווטפוצ 2 INT & BACK TO GANOTA 1AS  $\sim$ SANT & SHULKULA California Coastal Supporting the California Coastal Trail along the Gaviota Coast www.sbtrails.org Santa Barbara, CA 93101 **Board of Supervisors** Santa Barbara County Ms. Janet Wolf, Chair 123 East Anapamu Street 

	1 F. Schapel JANHA BARDAR	Lets Keep the Santa Barbora County Ceastling Pristing For EVERYBODY	<ul> <li>Protect historic informal public coastal access to Edwards Point.</li> <li>Protect historic informal public coastal access to Edwards Point.</li> <li>Require dedication of an easement for a nearshore California Coastal Trail.</li> <li>Support the County's Coastal Plan that identifies Edwards Point as a Coastal Park.</li> <li>Please do everything possible to acquire a nearshore California Coastal Trail and protect blufftop open space on Las Varas Ranch!</li> </ul>	<ul> <li>I am concerned about the impacts of the Las Varas Ranch development on coastal trails and access. I respectfully request that the Board of Supervisors:</li> <li>Support your Planning Commission and ensure that the project Environmental</li> </ul>	Signature Signature BRODLE KICIN Sumburger Community of Residence	<ul> <li>Support the County's Coastal Plan that identifies Edwards Point as a Coastal Trail.</li> <li>Please do everything possible to acquire a nearshore California Coastal Trail and protect blufftop open space on Las Varas Ranch!</li> </ul>	<ul> <li>Trails and access. I respectfully request that the Board of Supervisors:</li> <li>Support your Planning Commission and ensure that the project Environmental Impact Report is revised to fully address project impacts.</li> <li>Protect historic informal public coastal access to Edwards Point.</li> <li>Require dedication of an occomment for a protect for the project for the</li></ul>	Please do everything possible to acquire a nearshore California Coastal Trail and protect blufftop open space on Las Varas Ranch! THE WARE AND	<ul> <li>Dear Chair Wolf and Board Members,</li> <li>I am concerned about the impacts of the Las Varas Ranch development on coastal trails and access. I respectfully request that the Board of Supervisors:</li> <li>Support your Planning Commission and ensure that the project Environmental Impact Report is revised to fully address project impacts.</li> <li>Protect historic informal public coastal access to Edwards Point.</li> <li>Require dedication of an easement for a nearshore California Coastal Trail.</li> <li>Support the County's Coastal Plan that identifies Edwards Point as a Coastal Park.</li> </ul>
	Ð	Ms. Janet Wolt, Chair Santa Barbara County Board of Supervisors 123 East Anapamu Street Santa Barbara, CA 93101		Tail along the Gaviota Coast www.sbtails.org	Santa Barbara County Board of Supervisors 123 East Anapamu Street Santa Barbara, CA 93101	Ms. Janet Wolf, Chair	Trail along the Gaviota Coast www.sbtrails.org	Ms. Janet Wolf, Chair Santa Barbara County Board of Supervisors 123 East Anapamu Street Santa Barbara, CA 93101	Californi Coasta Trail along the Gaviota Coast www.sbtrails.org
(			· · · · ·			•			
	۰. ه.						· · ·		

Please do everything possible to acquire a nearshore California Coastal Trail and protect blufftop open space on Las Varag Ranch! , Support Space on Las Varag Ranch! , Support Space on Construction of the space of I am concerned about the impacts of the Las Varas Ranch development on coastal trails and access. I respectfully request that the Board of Supervisors: Dear Chair Wolf and Board Members, Protect historic informal public coastal access to Edwards Point. Support the County's Coastal Plan that identifies Edwards Point as a Coastal Park. Require dedication of an easement for a nearshore California Coastal Trail. Support your Planning Commission and ensure that the project Environmental Impact Report is revised to fully address project impacts. alethe B Mel tong larson Community of Benderice lh Hay  $\mathcal{L}$ P Budaha hay -Pila Figg 123 East Anapamu Street Santa Barbara, CA 93101 WWM WWW WWW WWW WWW E **Board of Supervisors** Santa Barbara County Ms. Janet Wolf, Chair Supporting the California Coestal Trail along the Gaviota Coast www.sbtrails.org

1.162

• . •

<ul> <li>Protect historic informal public coastal access to Edwards Point.</li> <li>Require dedication of an easement for a nearshore California Coastal Trail.</li> <li>Support the County's Coastal Plan that identifies Edwards Point as a Coastal Park.</li> <li>Please do everything possible to acquire a nearshore California Coastal Trail and protect blufftop open space on Las Varas Ranch!</li> <li>Drue Ling Ling Ling Ling Ling Ling Ling Ling</li></ul>	Vame	Please do everything possible to acquire a nearshore California Coastal Trail and protect blufftop open space on Las Varas Ranch! J Support and Luce intervention of a great day. (Init and Luce intervention of a great day. Signature	<ul> <li>I am concerned about the impacts of the Las Varas Ranch development on coastal trails and access. I respectfully request that the Board of Supervisors:</li> <li>Support your Planning Commission and ensure that the project Environmental Impact Report is revised to fully address project impacts.</li> <li>Protect historic informal public coastal access to Edwards Point.</li> <li>Require dedication of an easement for a nearshore California Coastal Trail.</li> <li>Support the County's Coastal Plan that identifies Edwards Point as a Coastal Park.</li> </ul>	Please do everything possible to acquire a nearshore California Coastal Trail and protect blufftop open space on Las Varas Rapchi.	<ul> <li>Support your Planning Commission and ensure that the project Environmental Impact Report is revised to fully address project impacts.</li> <li>Protect historic informal public coastal access to Edwards Point.</li> <li>Require dedication of an easement for a nearshore California Coastal Trail.</li> <li>Support the County's Coastal Plan that identifies Edwards Point as a Coastal Park.</li> </ul>
Ms. Janet Wolf, Chair <b>Santa Barbara County</b> <b>Board of Supervisors</b> 123 East Anapamu Street Santa Barbara, CA 93101	Trail along the Gaviota Coast www.sbtrails.org	Ms. Janet Wolf, Chair Santa Barbara County Board of Supervisors 123 East Anapamu Street Santa Barbara, CA 93101	Trail along the Gaviota Coast www.sbtrails.org	Ms. Janet Wolf, Chair <b>Santa Barbara County</b> <b>Board of Supervisors</b> 123. East Anapamu Street Santa Barbara, CA 93101	
	•				
۵.					

Please do everything possible to acquire a nearshore California Coastal Trail and protect blufftop open space on Las Varas Ranch! I am concerned about the impacts of the Las Varas Ranch development on coastal trails and access. I respectfully request that the Board of Supervisors: Print Name Vik berg Santa Barlianta Protect historic informal public coastal access to Edwards Point. nunne and it would be an loss in the Las Varas Paren development appesting vear chair your and board mempers, I am concerned about the impacts of the Las Varas Ranch development on coastal trails and access. I respectfully request that the Board of Supervisors: Dear Chair Wolf and Board Members, Support the County's Coastal Plan that identifies Edwards Point as a Coastal Park. Require dedication of an easement for a nearshore California Coastal Trail. Support your Planning Commission and ensure that the project Environmental Impact Report is revised to fully address project impacts. love Willing and berry out in 123 East Anapamu Street Moc Santa Barbara, CA 93101 Santa Barbara County Board of Supervisors California Coestal Trail along the Gaviota Coast www.sbtrails.org Ms. Janet Wolf, Chair Supporting the California Coastal Trail along the Gaviota Coast 1 1 1.151812

· . '

trails and access. I respectivity request unar unc Protect historic informal public coastal access to Edwards Point. trails and access. I respectfully request that the Board of Supervisors: Please do everything possible to acquire a nearshore California Coastal Trail and protect blufftop open space on Las Varas Ranch! Require dedication of an easement for a nearshore California Coastal Trail. Please do everything possible to acquire a nearshore California Coastal Trail and protect blufftop open space on Las Varas Ranch! Please do everything possible to acquire a nearshore California Coastal Trail and protect plufftop open space  $\wp$ n Las Varas Ranch! / Require dedication of an easement for a nearshore California Coastal Trail. Print Nam Support the County's Coastal Plan that identifies Edwards Point as a Coastal Park. C. Support your Planning Commission and ensure that the project Environmental Impact Report is revised to fully address project impacts. Support the County's Coastal Plan that identifies Edwards Point as a Coastal Park. Require dedication of an easement for a nearshore California Coastal Trail. Support the County's Coastal Plan that identifies Edwards Point as a Coastal Park. Protect historic informal public coastal access to Edwards Point. Support your Planning Commission and ensure that the project Environmental Impact Report is revised to fully address project impacts. Inven W. Barrinser 200 Der would 22 Montond 2 D تە Lori WR CMRides the second AND -Some Marsardon M on thase J 6 h X ļ SB, County Community of Residence DURNO whethers . Thank you mah Dire ١ J Je Ø Santa Barbara County Board of Supervisors Q Trail along the Gaviota Coast www.sbtrails.org Santa Barbara, CA 93101 123 East Anapamu Street Ms. Janet Wolf, Chair Ms. Janet Wolf, Chair **Board of Supervisors** Santa Barbara County Santa Barbara, CA 93101 **Board of Supervisors** Ms. Janet Wolf, Chair Santa Barbara, CA 93101 123 East Anapamu Street Santa Barbara County 123 East Anapamu Street , •

Hand ele ne Vest Lund Sourta Barbone I am concerned about the impacts of the Las Varas Ranch development on coastal trails and access. I respectfully request that the Board of Supervisors: • Support your Planning Commission and ensure that the project Environmental Impact Report is revised to fully address project impacts. • Protect historic informal public coastal access to Edwards Point.	<ul> <li>trails and access. I respectfully request that the Board of Supervisors:</li> <li>Support your Planning Commission and ensure that the project Environmental Impact Report is revised to fully address project impacts.</li> <li>Protect historic informal public coastal access to Edwards Point.</li> <li>Require dedication of an easement for a nearshore California Coastal Trail.</li> <li>Support the County's Coastal Plan that identifies Edwards Point as a Coastal Park.</li> <li>Please do everything possible to acquire a nearshore California Coastal Trail and protect blufftop open space on Las Varas Ranch!</li> <li>LOVE MIKING WWA be fully the fully address of the fully address of the fully address for the fully address.</li> </ul>	-
Gavota Coast www.sbrails.org	Ms. Janet Wolf, Chair Santa Barbara County Board of Supervisors 123 East Anapamu Street Santa Barbara, CA 93101	
,		
· · · · · · · · · · · · · · · · · · ·		

<ul> <li>Support the County's Coastal Plan that identifies Edwards Point as a Coastal Park.</li> <li>Please do everything possible to acquire a nearshore California Coastal Trail and protect blufftop open space on Las Varas Ranch!</li> <li>Signaure</li> <li>Finit Name</li> <li>Finit Name</li> <li>Community of Residence</li> </ul>	<ul> <li>I am concerned about the impacts of the Las Varas Ranch development on coastal trails and access. I respectfully request that the Board of Supervisors:</li> <li>Support your Planning Commission and ensure that the project Environmental Impact Report is revised to fully address project impacts.</li> <li>Protect historic informal public coastal access to Edwards Point.</li> <li>Require dedication of an easement for a nearshore California Coastal Trail.</li> </ul>	Print Name	<ul> <li>Impact Report is revised to tully address project impacts.</li> <li>Protect historic informal public coastal access to Edwards Point.</li> <li>Require dedication of an easement for a nearshore California Coastal Trail.</li> <li>Support the County's Coastal Plan that identifies Edwards Point as a Coastal Park.</li> <li>Please do everything possible to acquire a nearshore California Coastal Trail and protect blufftop open space on Las Varas Ranch!</li> </ul>	<ul> <li>I am concerned about the impacts of the Las Varas Ranch development on coastal trails and access. I respectfully request that the Board of Supervisors:</li> <li>Support your Planning Commission and ensure that the project Environmental</li> </ul>	SANTA BARBARA RESIDENT	<ul> <li>Impact Report is revised to tuly address project impacts.</li> <li>Protect historic informal public coastal access to Edwards Point.</li> <li>Require dedication of an easement for a nearshore California Coastal Trail.</li> <li>Support the County's Coastal Plan that identifies Edwards Point as a Coastal Park.</li> <li>Please do everything possible to acquire a nearshore California Coastal Trail and protect blufftop open space on Las Varas Ranch!</li> </ul>
Ms. Janet Wolf, Chair Santa Barbara County Board of Supervisors 123 East Anapamu Street Santa Barbara, CA 93101	Trail along the Gaviota Coast www.sbtrails.org	Santa Barbara County Board of Supervisors 123 East Anapamu Street Santa Barbara, CA 93101	Ms. Janet Wolf, Chair	Trail along the Gaviota Coast www.sbtrails.org	Santa Barbara County Board of Supervisors 123 East Anapamu Street Santa Barbara, CA 93101	Ms lanet Wolf Chair
· · · · · · · · · · · · · · · · · · ·		·		· · · · · · · · · · · · · · · · · · ·	•	
						•
<b>ک</b>						

Signature Civicy Print Name Please do everything possible to acquire a nearshore California Coastal Trail and protect blufftop open space on Las Varas Ranch! I am concerned about the impacts of the Las Varas Ranch development on coastal trails and access. I respectfully request that the Board of Supervisors: Tam concerned about the impacts of the Las Varas Ranch development on coastal trails and access. I respectfully request that the Board of Supervisors: Please Support the County's Coastal Plan that identifies Edwards Point as a Coastal Park. Dear Chair Wolf and Board Members, Support your Planning Commission and ensure that the project Environmental Import Poppet is regional to fully address project income. Require dedication of an easement for a nearshore California Coastal Trail. Protect historic informal public coastal access to Edwards Point. Support your Planning Commission and ensure that the project Environmental Impact Report is revised to fully address project impacts. JA KU TRILI let us hile bu ow beertiful Community of Residence coestine! the sea a Gaviota Coast www.sbtrails.org 123 East Anapamu Street Santa Barbara, CA 93101 supporting the California Coastal Trail along the Gaviota Coast www.sbtrails.org Santa Barbara County **Board of Supervisors** Ms. Janet Wolf, Chair

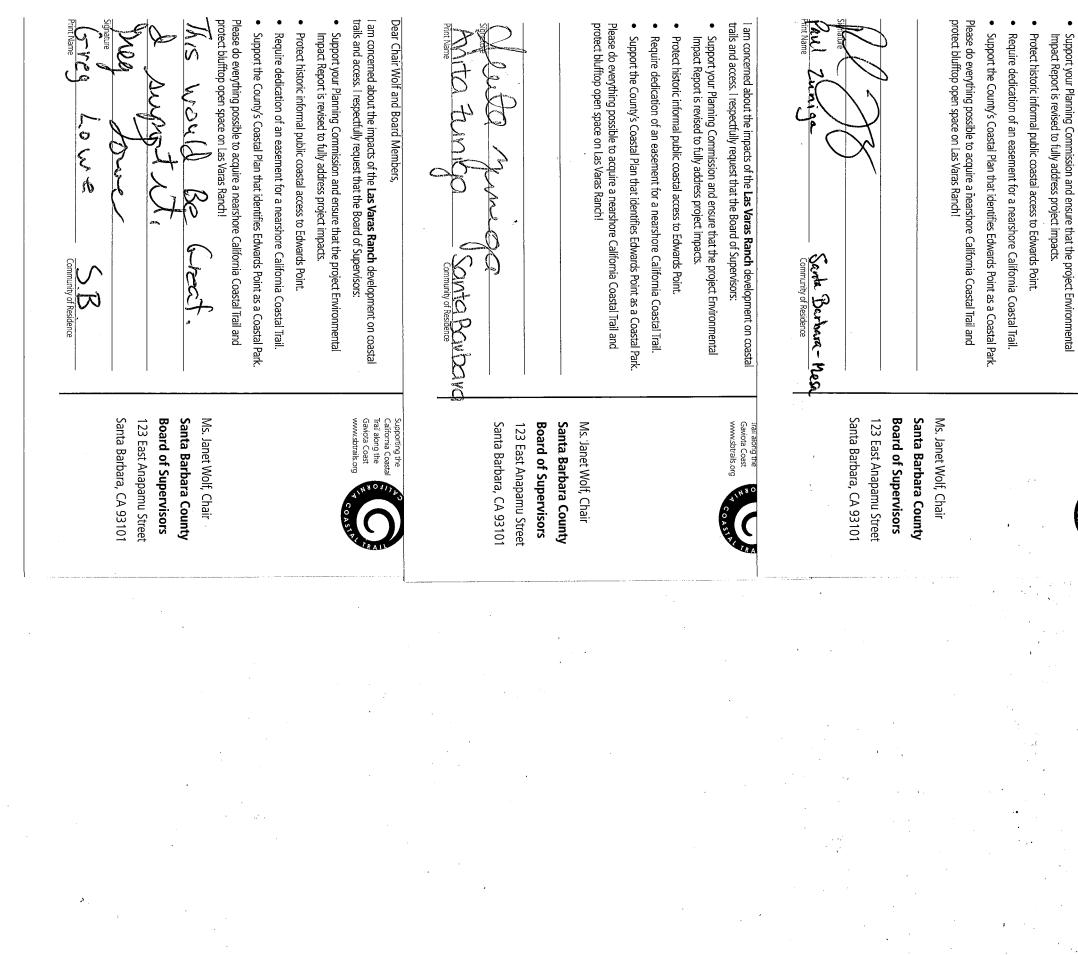
1 1 11 15 13

	Signature Lot KSCN SS Print Name Community of Residence	<ul> <li>Impact Report is revised to tully address project impacts.</li> <li>Protect historic informal public coastal access to Edwards Point.</li> <li>Require dedication of an easement for a nearshore California Coastal Trail.</li> <li>Support the County's Coastal Plan that identifies Edwards Point as a Coastal Park.</li> <li>Please do everything possible to acquire a nearshore California Coastal Trail and protect blufftop open space on Las Varas Ranch!</li> </ul>	<ul> <li>I am concerned about the impacts of the Las Varas Ranch development on coastal trails and access. I respectfully request that the Board of Supervisors:</li> <li>Support your Planning Commission and ensure that the project Environmental</li> </ul>	<ul> <li>Require dedication of an easement for a nearshore California Coastal Trail.</li> <li>Support the County's Coastal Plan that identifies Edwards Point as a Coastal Park.</li> <li>Please do everything possible to acquire a nearshore California Coastal Park.</li> <li>Please do everything possible to acquire a nearshore California Coastal Park.</li> <li>Please do everything possible to acquire a nearshore California Coastal Park.</li> <li>Please do everything possible to acquire a nearshore California Coastal Park.</li> <li>Please do everything possible to acquire a nearshore California Coastal Park.</li> <li>Please do everything possible to acquire a nearshore California Coastal Park.</li> <li>Please do everything possible to acquire a nearshore California Coastal Park.</li> <li>Please do everything possible to acquire a nearshore California Coastal Park.</li> <li>Please do everything possible to acquire a nearshore California Coastal Park.</li> <li>Please do everything possible to acquire a nearshore California Coastal Park.</li> <li>Please do everything possible to acquire a nearshore California Coastal Trail and protect bufftop open space on Las Varas Ranch!</li> <li>Wuch With With With With With With With Wit</li></ul>	<ul> <li>I am concerned about the impacts of the Las Varas Ranch development on coastal trails and access. I respectfully request that the Board of Supervisors:</li> <li>Support your Planning Commission and ensure that the project Environmental Impact Report is revised to fully address project impacts.</li> <li>Protect historic informal public coastal access to Edwards Point</li> </ul>	signate Me support the trail along the saft Trail along Signate Me saft Trail along Community of Residence	<ul> <li>Support your Planning Commission and ensure that the project Environmental Impact Report is revised to fully address project impacts.</li> <li>Protect historic informal public coastal access to Edwards Point.</li> <li>Require dedication of an easement for a nearshore California Coastal Trail.</li> <li>Support the County's Coastal Plan that identifies Edwards Point as a Coastal Park.</li> </ul>
	<b>Board of Supervisors</b> 123 East Anapamu Street Santa Barbara, CA 93101	Ms. Janet Wolf, Chair	Gaviota Coast www.sbtrails.org	Ms. Janet Wolf, Chair <b>Santa Barbara County</b> <b>Board of Supervisors</b> 123 East Anapamu Street Santa Barbara, CA 93101	Supporting the California Coastal Gaviota Coast www.sbtrails.org	Ms. Janet Wolf, Chair <b>Santa Barbara County</b> <b>Board of Supervisors</b> 123 East Anapamu Street Santa Barbara, CA 93101	CO 45
· .	······································						
- - -							

I am concerned about the impacts of the Las Varas Ranch development on coastal trails and access. I respectfully request that the Board of Supervisors: Print Nai Signature a Contij Please do everything possible to acquire a nearshore California Coastal Trail and protect blufftop open space on Las Varas <code>Ranch!</code> I am concerned about the impacts of the Las Varas Ranch development on coastal trails and access. I respectfully request that the Board of Supervisors: • Protect historic informal public coastal access to Edwards Point. Support the County's Coastal Plan that identifies Edwards Point as a Coastal Park. Require dedication of an easement for a nearshore California Coastal Trail. Support your Planning Commission and ensure that the project Environmental Impact Report is revised to fully address project impacts. i walk det of KART TREMAN word horiz trail malles the willing , ଚା ommunity of Residence 0 011 aus l 20 W. California Coastal Trail along the Gaviota Coast www.sbtrails.org California Coastal Trail along the Gaviota Coast www.sbtrails.org Ms. Janet Wolf, Chair Santa Barbara, CA 93101 123 East Anapamu Street **Board of Supervisors** Santa Barbara County 1 4 4.1500 . • • •

.

Print Name Print Name Please do everything possible to acquire a nearshore California Coastal Trail and protect blufftop open space on Las Varas Ranch! I am concerned about the impacts of the Las Varas Ranch development on coastal trails and access. I respectfully request that the Board of Supervisors: trails and access. I respectfully request that the bc Please do everything possible to acquire a nearshore California Coastal Trail and protect blufftop open space on Las Varas Ranch! I am concerned about the impacts of the Las Varas Ranch development on coastal trails and access. I respectfully request that the Board of Supervisors: Please do everything possible to acquire a nearshore California Coastal Trail and protect blufftop open space on Las Varas Ranch! • <sup>1</sup> am concerned about the impacts of the **Las Varas Ranch** development on coastal trails and access. I respectfully request that the Board of Supervisors: Please do everything possible to acquire a nearshore California Coastal Trail and protect blufftop open space on Las Varas Ranch! Protect historic informal public coastal access to Edwards Point. Support your Planning Commission and ensure that the project Environmental Impact Report is revised to fully address project impacts. Support the County's Coastal Plan that identifies Edwards Point as a Coastal Park Require dedication of an easement for a nearshore California Coastal Trail. Support your Planning Commission and ensure that the project Environmental Impact Report is revised to fully address project impacts. Support the County's Coastal Plan that identifies Edwards Point as a Coastal Park Require dedication of an easement for a nearshore California Coastal Trail Protect historic informal public coastal access to Edwards Point. Support your Planning Commission and ensure that the project Environmental Impact Report is revised to fully address project impacts. Support the County's Coastal Plan that identifies Edwards Point as a Coastal Park Support the County's Coastal Plan that identifies Edwards Point as a Coastal Park. Require dedication of an easement for a nearshore California Coastal Trail. Support your Planning Commission and ensure that the project Environmental Impact Report is revised to fully address project impacts. Protect historic informal public coastal access to Edwards Point Require dedication of an easement for a nearshore California Coastal Trail. Protect historic informal public coastal access to Edwards Point RMEN NARLES and and Heidi n N 00505 Boris Corris Ousey A Santa Community of Residence Com Guleta Community of Residenc munity of Residence nity of Resi σ California Coastal Trail along the Gaviota Coast www.sbtrails.org Trail along the Gaviota Coast Santa Barbara, CA 93101 Santa Barbara, CA 93101 123 East Anapamu Street **Board of Supervisors** Santa Barbara County Ms. Janet Wolf, Chair 123 East Anapamu Street **Board of Supervisors** Santa Barbara County Santa Barbara, CA 93101 **Board** of Supervisors Santa Barbara County Ms. Janet Wolf, Chair Ms. Janet Wolf, Chair 123 East Anapamu Street Santa Barbara County Ms. Janet Wolf, Chair **Board of Supervisors** Santa Barbara, CA 93101 123 East Anapamu Street



Joinature A Standard Wolf and Board Members, I am concerned about the impacts of the Las Varas Ranch development on coastal trails and access. I respectfully request that the Board of Supervisors:		<ul> <li>Require dedication of an easement for a nearshore California Coastal Trail.</li> <li>Support the County's Coastal Plan that identifies Edwards Point as a Coastal Park.</li> <li>Please do everything possible to acquire a nearshore California Coastal Trail and protect blufftop open space on Las Varas Ranch!</li> </ul>	<ul> <li><sup>1</sup> am concerned about the impacts of the Las Varas Ranch development on coastal trails and access. I respectfully request that the Board of Supervisors:</li> <li>Support your Planning Commission and ensure that the project Environmental Impact Report is revised to fully address project impacts.</li> <li>Protect historic informal public coastal access to Edwards Point.</li> </ul>
Supporting the California Coastal Trail along the Gaviota Coastal	Ms. Janet Wolf, Chair Santa Barbara County Board of Supervisors		Trail along the Gaviota Coast www.sbtrails.org
,	· · · · · · · · · · · · · · · · · ·		
			•
	•	•	

	<ul> <li>Support your Planning Commission and ensure that the project Environmental Impact Report is revised to fully address project impacts.</li> <li>Protect historic informal public coastal access to Edwards Point.</li> <li>Require dedication of an easement for a nearshore California Coastal Trail.</li> <li>Support the County's Coastal Plan that identifies Edwards Point as a Coastal Park.</li> <li>Protect blufftop open space on Las Varas Ranch!</li> <li>WWW</li> <li>WWW</li> <li>Gommunity of Residence</li> <li>Fint Name</li> </ul>	<ul> <li>Support your Planning Commission and ensure that the project Environmental Impact Report is revised to fully address project Impacts.</li> <li>Protect historic informal public coastal access to Edwards Point.</li> <li>Require dedication of an easement for a nearshore California Coastal Trail.</li> <li>Support the County's Coastal Plan that identifies Edwards Point as a Coastal Park.</li> <li>Please do everything possible to acquire a nearshore California Coastal Trail and protect blufftop open space on i as Varas Ranch!</li> <li>Mark a Nencen BERNER Kaue Kaue Guite Coastal Trail and protect blufftop open space on i as Varas Ranch!</li> <li>Mark a Nencen BERNER Kaue Guite Coastal Trail and protect blufftop open space on i as Varas Ranch!</li> <li>Mark a Nencen BERNER Kaue Guite Coastal Trail and protect blufftop open space on i as Varas Ranch!</li> <li>Mark a Nencen BERNER Kaue Guite Coastal Trail and protect blufftop open space on i as Varas Ranch!</li> <li>Mark a Nencen BERNER Kaue Guite Coastal Trail and protect blufftop open space on i as Varas Ranch!</li> <li>Mark a Nencen BERNER Kaue Guite Coastal Trail and protect blufftop open space on i as Varas Ranch!</li> <li>Mark a Nencen BERNER Kaue Guite G</li></ul>	<ul> <li>Support your Planning Commission and ensure that the project impacts.</li> <li>Protect historic informal public coastal access to Edwards Point.</li> <li>Require dedication of an easement for a nearshore California Coastal Trail.</li> <li>Support the County's Coastal Plan that identifies Edwards Point as a Coastal Park.</li> <li>Please do everything possible to acquire a nearshore California Coastal Park.</li> <li>Please do everything possible to acquire a nearshore California Coastal Park.</li> <li>Please do everything possible to acquire a nearshore California Coastal Park.</li> <li>Please do everything possible to acquire a nearshore California Coastal Park.</li> <li>Please do everything possible to acquire a nearshore California Coastal Trail and protect bluffop open space on Las Varas Ranch!</li> <li>Signature</li> <li>Sign</li></ul>	
· · · · ·	Ms. Janet Wolf, Chair <b>Santa Barbara County</b> <b>Board of Supervisors</b> 123 East Anapamu Street Santa Barbara, CA 93101	Ms. Janet Wolf, Chair Santa Barbara County Board of Supervisors 123 East Anapamu Street Santa Barbara, CA 93101	Ms. Janet Wolf, Chair Santa Barbara County Board of Supervisors 123 East Anapamu Street Santa Barbara, CA 93101	Trail along the Gaviota Coastal Gaviota Coastal Ms. Janet Wolf, Chair Santa Barbara County Board of Supervisors 123 East Anapamu Street Santa Barbara, CA 93101 Trail along the Gaviota Coastal Galifornia Coastal Galifornia Coastal
	۵.			

<ul> <li>I am concerned about the impacts of the Las Varas Ranch development on coastal trails and access. I respectfully request that the Board of Supervisors:</li> <li>Support your Planning Commission and ensure that the project Environmental Impact Report is revised to fully address project impacts.</li> <li>Protect historic informal public coastal access to Edwards Point.</li> <li>Require dedication of an easement for a nearshore California Coastal Trail.</li> <li>Support the County's Coastal Plan that identifies Edwards Point as a Coastal Park.</li> </ul>	Print Name A Community of resolence		<ul> <li>Require dedication of an easement for a nearshore California Coastal Trail.</li> <li>Support the County's Coastal Plan that identifies Edwards Point as a Coastal Park.</li> <li>Please do everything possible to acquire a nearshore California Coastal Trail and protect blufftop open space on Las Varas Ranch!</li> </ul>	<ul> <li>I am concerned about the impacts of the Las Varas Ranch development on coastal trails and access. I respectfully request that the Board of Supervisors:</li> <li>Support your Planning Commission and ensure that the project Environmental Impact Report is revised to fully address project impacts.</li> <li>Protect historic informal public coastal access to Edwards Point.</li> </ul>
California Coastal Trail along the Gaviota Coast www.sbtrails.org	Santa Barbara, CA 93101	Ms. Janet Wolf, Chair Santa Barbara County Board of Supervisors 123 East Anapamu Street		Trail along the Gaviota Coast www.sbtrails.org
I	· · · · · · · · · · · · · · · · · · ·		14	
•		:		

	<ul> <li>Support your Planning Commission and ensure that the project Environmental Impact Report is revised to fully address project Impacts.</li> <li>Protect historic informal public coastal access to Edwards Point.</li> <li>Require dedication of an easement for a nearshore California Coastal Trail.</li> <li>Support the County's Coastal Plan that identifies Edwards Point as a Coastal Park.</li> <li>Support the County's Coastal Plan that identifies Edwards Point as a Coastal Park.</li> <li>Please do everything possible to acquire a nearshore California Coastal Trail and protect blufftop open space on Las Varas Ranch!</li> <li>Signature</li> <li>Hart Mark Mark J. S.B.</li> <li>Hart Name</li> <li>Print Name</li> </ul>	<ul> <li>Turn concerned access. I respectfully request that the Board of Supervisors:</li> <li>Support your Planning Commission and ensure that the project Environmental Impact Report is revised to fully address project Impacts.</li> <li>Protect historic informal public coastal access to Edwards Point.</li> <li>Require dedication of an easement for a nearshore California Coastal Trail.</li> <li>Support the County's Coastal Plan that identifies Edwards Point as a Coastal Trail and protect blufftop open space on Las Varas Ranch!</li> <li>WAY SAMCHA</li> <li>Safon Marthur A, SB, CA BJIU</li> <li>Signary Marthur A, SB, CA BJIU</li> <li>Signary Marthur A, SB, CA BJIU</li> </ul>	Iam concerned about the impacts of the Las Varas Ranch development on coastal trails and access. I respectfully request that the Board of Supervisors:         Support your Planning Commission and ensure that the project Environmental impact Report is revised to fully address project impacts.         Protect historic informal public coastal access to Edwards Point.         Require dedication of an easement for a nearshore California Coastal Trail.         Support the County's Coastal Plan that identifies Edwards Point as a Coastal Park.         Please do everything possible to acquire a nearshore California Coastal Park.         Please do everything possible to acquire a nearshore California Coastal Trail and protect blufftop open space on Las Varas Ranch!         Mining for our out to count for a very fuel of the coastal trail and protect blufftop open space on Las Varas Ranch!         Mining for our out for out for a very fuel of the coastal trail and protect blufftop open space on Las Varas Ranch!         Mining for our out for out for a very fuel of the coastal trail and protect blufftop open space on Las Varas Ranch!         Mining for our out for out for a very fuel of the coastal trail and protect blufftop open space on Las Varas Ranch!         Mining for our out for out for a very fuel of the coastal trail and protect blufftop open space on Las Varas Ranch!         Mining for our out for out for out for the coastal trail and the c	<ul> <li>Iam concerned about the impacts of the Las Varas Ranch development on coastal trails and access. I respectfully request that the Board of Supervisors:</li> <li>Support your Planning Commission and ensure that the project Environmental Impact Report is revised to fully address project Impacts.</li> <li>Protect historic informal public coastal access to Edwards Point.</li> <li>Require dedication of an easement for a nearshore California Coastal Trail.</li> <li>Support the County's Coastal Plan that identifies Edwards Point as a Coastal Plans do everything possible to acquire a nearshore California Coastal Trail and protect blufftop open space on Las Varas Ranch!</li> </ul>
	Ms. Janet Wolf, Chair <b>Santa Barbara County</b> <b>Board of Supervisors</b> 123 East Anapamu Street Santa Barbara, CA 93101	Gaviota Coast www.sbtrails.org Ms. Janet Wolf, Chair Sanita Barbara County Board of Supervisors 123 East Anapamu Street Santa Barbara, CA 93101	California Coastal Trail along the Gawicia Coast www.sbtrails.org Ms. Janet Wolf, Chair Santa Barbara County Board of Supervisors 123 East Anapamu Street Santa Barbara, CA 93101	Trai along the Gaviota Coast www.sbrails.org Ms. Janet Wolf, Chair Santa Barbára County Board of Supervisors 123 East Anapamu Street Santa Barbara, CA 93101
		4		
. ه				

Ms. Janet Wolf, Chair Santa Barbara County Board of Supervisors 123 East Anapamu Street Santa Barbara, CA 93101	Invironmental In	-			,		•		
Invironmental In	Invironmental     Trail and Coastal Trail.       Isa Coastal Park.     Ms. Janet Wolf, Chair       Santa Barbara County     Board of Supervisors       123 East Anapamu Street     Santa Barbara, CA 93101       Trailang the Gamma Count     Trailang the Gamma Count       Catoria Count     Santa Barbara, CA 93101       Trailang the Gamma Count     Trailang the Gamma Count       Missidence     Trailang the Gamma Count       Catoria Count     Santa Barbara, CA 93101       Trailang the Gamma Count     Trailang the Gamma Count       Santa Barbara, CA 93101     Trailang the Gamma Count       Trailang the Gamma Count     Trailang the Gamma Count       Santa Barbara, CA 93101     Trailang the Gamma Count       Trailang the Gamma Count     Trailang the Gamma Count       Santa Barbara, CA 93101     Trailang the Gamma Count				÷		 ,		<ul> <li>Protect historic informal public coastal access to Edwards Point.</li> </ul>
Invironmental Invironmental sa Coastal Park. sa Coastal Park. sa Coastal Park. sa Coastal Park. santa Barbara County Board of Supervisors 123 East Anapamu Street Santa Barbara, CA 93101 Calleone Cossal Tail acid Sector Tail acid Sector Tail acid Sector Market Sector Tail acid Sector Market Sector Sector	Invironmental     Trail aude the conservation of the conserv	•		ډ			• ;		<ul> <li>Support your Planning Commission and ensure that the project Environmental Impact Report is revised to fully address project impacts.</li> </ul>
ark. Ms. Janet Wolf, Chair Santa Barbara County Board of Supervisors 123 East Anapamu Street Santa Barbara, CA 93101	adal Trailadorg the Source Constants or Workshow Source Const Were Source Constant Wolf, Chair Santa Barbara County Board of Supervisors 123 East Anapamu Street Santa Barbara, CA 93101 Trailadorg tee							CO ASI P	trails and access. I respectfully request that the Board of Supervisors:
ark. Ms. Janet Wolf, Chair Santa Barbara County Board of Supervisors 123 East Anapamu Street Santa Barbara, CA 93101	and Trailaborg the source Coast www.strina.cog Ms. Janet Wolf, Chair Santa Barbara County Board of Supervisors 123 East Anapamu Street Santa Barbara, CA 93101		:•	. 1 5 .				stal ()	I am concerned about the impacts of the Las Varas Ranch development on coastal
ark Ms. Janet Wolf, Chair Santa Barbara County Board of Supervisors 123 East Anapamu Street Santa Barbara, CA 93101	ark ark Ark Ark Ark Ark Ark Ark Ms. Janet Wolf, Chair Santa Barbara County Board of Supervisors 123 East Anapamu Street Santa Barbara, CA 93101 Ark Ark Ark Ark Ark Ark Ark Ark		. •	2 3					
ark. Ms. Janet Wolf, Chair Santa Barbara County Board of Supervisors 123 East Anapamu Street Santa Barbara, CA 93101	ark ark ark ark ark ark ark ark			·	, ,	• .			_
ark Ms. Janet Wolf, Chair Santa Barbara County Board of Supervisors 123 East Anapamu Street Santa Barbara, CA 93101	tal     Trail along the Gasi www.shrais.org       Santa Barbara Wolf, Chair       Santa Barbara County       Board of Supervisors       123 East Anapamu Street       Santa Barbara, CA 93101				÷				THE IDINEY
ark Ms. Janet Wolf, Chair Santa Barbara County Board of Supervisors 123 East Anapamu Street Santa Barbara, CA 93101	Tai along the Gavida Coas: www.sbrails.org       Gavida Coas: www.sbrails.org         Yark.       Ms. Janet Wolf, Chair         Santa Barbara County Board of Supervisors       Board of Supervisors         123 East Anapamu Street Santa Barbara, CA 93101					•			
ark. Ms. Janet Wolf, Chair Santa Barbara County Board of Supervisors 123 East Anapamu Street	Trail along the         Gaviota Coast         www.sbrails.org         With Stanta Barbara County         Board of Supervisors         123 East Anapamu Street							Santa Barbara, CA 93101	
ark. Ms. Janet Wolf, Chair Santa Barbara County Board of Supervisors	ark. Trail along the Gaviota Coast www.sbraik.org Ms. Janet Wolf, Chair Santa Barbara County Board of Supervisors							123 East Anapamu Street	
ark Ms. Janet Wolf, Chair Santa Barbara County	ark. Trail along the Gaviota Coast www.sbrails.org							<b>Board of Supervisors</b>	
ark. Ms. Janet Wolf, Chair	ark. Trail along the Gaviate Coast www.sbrails.org Ms. Janet Wolf, Chair							Santa Barbára County	
ark	art.							Ms. Janet Wolf, Chair	מוסוררה מושווים בי בי בי
ark.	ark							•	protect blufftop open space on Las Varas Ranch!
ark.	stal Trail along the Gaviota Coast www.sbrail.org							-	places do even thing possible to acquire a nearshore California Coastal Itali and
www.sbrais.org	stal							•	<ul> <li>Support the County's Coastal Plan that identifies Edwards Point as a Coastal Park.</li> </ul>
www.sbrais.org	stal	•							<ul> <li>Require dedication of an easement for a nearshore California Coastal Trail.</li> </ul>
www.sbrails.org	stal Gavida Coast www.sbtrails.org								<ul> <li>Protect historic informal public coastal access to Edwards Point.</li> </ul>
www.sbtrails.org	stal Gaviota Coast www.sbtrails.org		×						<ul> <li>Support your Planning Commission and ensure that the project Environmental Impact Report is revised to fully address project impacts.</li> </ul>
	Trail along the							www.sbtrails.org	trails and access. I respectfully request that the Board of Supervisors:

Frint Name MANY & LESS Community of Residence	<ul> <li>I am concerned about the impacts of the Las Varas Ranch development on coastal trails and access. I respectfully request that the Board of Supervisors:</li> <li>Support your Planning Commission and ensure that the project Environmental Impact Report is revised to fully address project impacts.</li> <li>Protect historic informal public coastal access to Edwards Point.</li> <li>Require dedication of an easement for a nearshore California Coastal Trail.</li> <li>Support the County's Coastal Plan that identifies Edwards Point as a Coastal Park.</li> <li>Please do everything possible to acquire a nearshore California Coastal Trail and protect blufftop open space on Las Varas Ranch!</li> </ul>	<ul> <li>Support the County's Coastal Plan that identifies Edwards Point as a Coastal Park.</li> <li>Please do everything possible to acquire a nearshore California Coastal Trail and protect bluffop open space on Las Varas Ranch!</li> <li>Signature</li> <li>Signature</li> <li>Signature</li> <li>Signature</li> <li>Fint Name</li> </ul>	<ul> <li>Dear Chair Wolf and Board Members,</li> <li>I am concerned about the impacts of the Las Varas Ranch development on coastal trails and access. I respectfully request that the Board of Supervisors:</li> <li>Support your Planning Commission and ensure that the project Environmental Impact Report is revised to fully address project impacts.</li> <li>Protect historic informal public coastal access to Edwards Point.</li> <li>Boarding deviration of an essement for a nearchore California Coastal Trail</li> </ul>	Signature Signature TWLIFER Dentes Starts Barlara Manne	<ul> <li>Dear Chair Wolf and Board Members,</li> <li>1 am concerned about the impacts of the Las Varas Ranch development on coastal trails and access. I respectfully request that the Board of Supervisors:</li> <li>Support your Planning Commission and ensure that the project Environmental Impact Report is revised to fully address project impacts.</li> <li>Protect historic informal public coastal access to Edwards Point.</li> <li>Require dedication of an easement for a nearshore California Coastal Trail and Please do everything possible to acquire a nearshore California Coastal Trail and</li> </ul>	Please do everything possible to acquire a nearshore California Coastal Trail and protect blufftop open space on Las Varas Ranch! Signature Mark Mark Ven Sar JI
Board of Supervisors 123 East Anapamu Street Santa Barbara, CA 93101	Trail along the Gaviota Coast www.sbtrails.org	Ms. Janet Wolf, Chair Santa Barbara County Board of Supervisors 123 East Anapamu Street Santa Barbara, CA 93101	Supporting the California Coastal Gaviota Coast www.sbtrails.org	Ms. Janet Wolf, Chair Santa Barbara County Board of Supervisors 123 East Anapamu Street Santa Barbara, CA 93101	California Coastai Trail along the Gaviota Coast www.sbtrails.org	Ms. Janet Wolf, Chair <b>Santa Barbara County</b> <b>Board of Supervisors</b> 123 East Anapamu Street Santa Barbara, CA 93101
۰. ۰. ۵. ۶.						

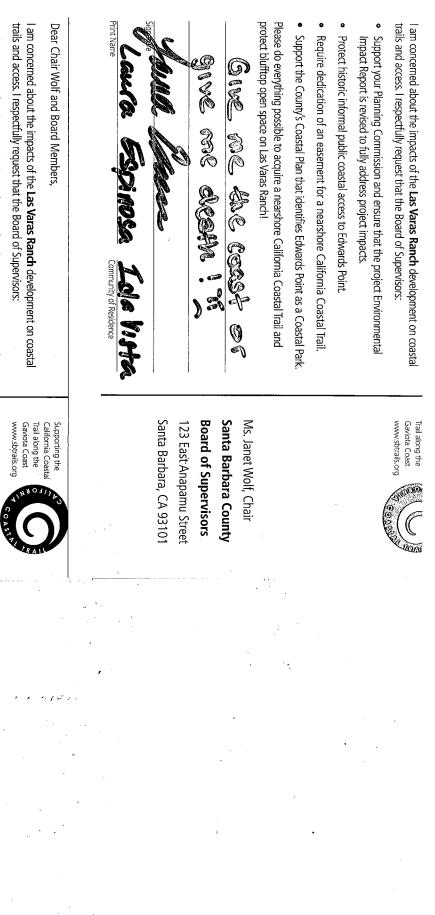
Print Name Circle Wolf and Board Members, Dear Chair Wolf and Board Members, I am concerned about the impacts of the Las Varas Ranch development on coastal trails and access. I respectfully request that the Board of Supervisors:	Signature.	Please do everything possible to acquire a nearshore California Coastal Trail and protect blufftop open space on Las Varas Ranch!	<ul> <li>Protect historic informal public coastal access to Edwards Point.</li> <li>Require dedication of an easement for a nearshore California Coastal Trail.</li> <li>Support the County's Coastal Plan that identifies Edwards Point as a Coastal Park.</li> </ul>	<ul> <li>I am concerned about the impacts of the Las Varas Ranch development on coastal trails and access. I respectfully request that the Board of Supervisors:</li> <li>Support your Planning Commission and ensure that the project Environmental Impact Report is revised to fully address project impacts.</li> </ul>
California Coastai Trail along the Gaviota Coast www.sbtrails.org	<b>Board of Supervisors</b> 123 East Anapamu Street Santa Barbara, CA 93101	Ms. Janet Wolf, Chair <b>Santa Barbara County</b>		Trai along the Gaviota Coast www.sbtrails.org
· · · · · · · · · · · · · · · · · · ·			;	
• • • • • • • • • • • • • • • • • • •				• • •
		2		
		:		

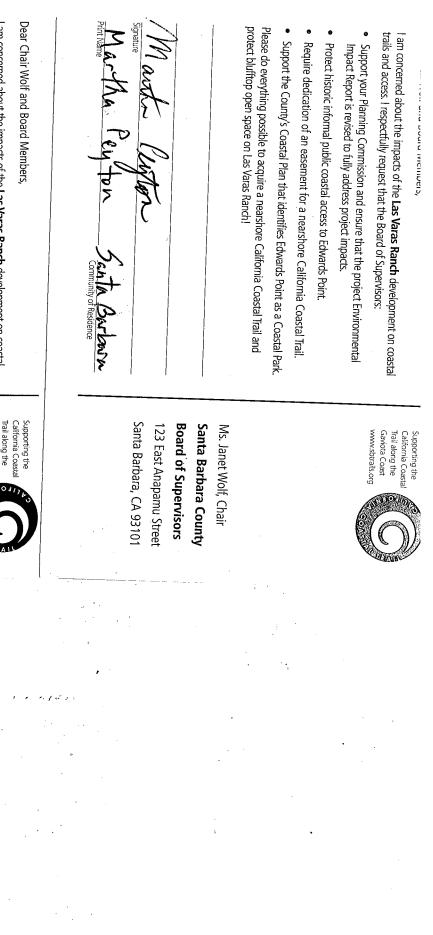
trails and access. I respectfully request that the Board of Supervisors Please do everything possible to acquire a nearshore California Coastal Trail and protect blufftop open space on Las Varas Ranch! PHANDACY Peter DeBruyntaps I am concerned about the impacts of the Las Varas Ranch development on coastal trails and access. I respectfully request that the Board of Supervisors: Dear Chair Wolf and Board Members, I am concerned about the impacts of the Las Varas Ranch development on coastal trails and access. I respectfully request that the Board of Supervisors: し  $\frac{1}{2}$ Please do everything possible to acquire a nearshore California Coastal Trail and protect blufftop open space on Las Varas Ranch! PLANER, PLENEE Protect historic informal public coastal access to Edwards Point. Support your Planning Commission and ensure that the project Environmental Impact Report is revised to fully address project impacts. Please do everything possible to acquire a nearshore California Coastal Trail and protect blufftop open space on Las Varas Ranch! Require dedication of an easement for a nearshore California Coastal Trail. trails and access. I respectfully request that the Board of Supervisors:
 Cuproting of the second secon Support the County's Coastal Plan that identifies Edwards Point as a Coastal Park Require dedication of an easement for a nearshore California Coastal Trail ease do everything possible to acquire a nearshore California Coastal Trail and otect blufftop open space on Las Varas Ranch! Support your Planning Commission and ensure that the project Environmental Impact Report is revised to fully address project impacts. CAU D Support the County's Coastal Plan that identifies Edwards Point as a Coastal Park. Require dedication of an easement for a nearshore California Coastal Trail. Protect historic informal public coastal access to Edwards Point. Protect historic informal public coastal access to Edwards Point. Support your Planning Commission and ensure that the project Environmental Impact Report is revised to fully address project impacts. No parple Support the County's Coastal Plan that identifies Edwards Point as a Coastal Park Require dedication of an easement for a nearshore California Coastal Trail. Support the County's Coastal Plan that identifies Edwards Point as a Coastal Park. Protect historic informal public coastal access to Edwards Point. Support your Planning Commission and ensure that the project Environmental Impact Report is revised to fully address project impacts. D72 1 let rothing water in DEVELOP. DACY R. 3 **\**.A<sup>^</sup> Totale S KEN, HOFER A VEWY als ILLASP GILLASPY der -Lillowar SUPPONT THIS. THE (Xb K A ĥ INPONTANT 1º (A) S. ar with ----pu SAN RESIDENCE AND Conft Community of Residence Community of R Shank Bareant Thatyou Bar - -**B** TRING Board of Supervisors Santa Barbara County Ms. Janet Wolf, Chair Santa Barbara, CA 93101 123 East Anapamu Street Ms. Janet Wolf, Chair Santa Barbara, CA 93101 **Board of Supervisors** Santa Barbara County 123 East Anapamu Street Santa Barbara, CA 93101 **Board of Supervisors** Santa Barbara County Ms. Janet Wolf, Chair 123 East Anapamu Street Santa Barbara, CA 93101 **Board of Supervisors** Santa Barbara County Ms. Janet Wolf, Chair 123 East Anapamu Street -

<ul> <li>Support, Your Fraining Community of the Cross of the Project Impacts.</li> <li>Protect historic informal public coastal access to Edwards Point.</li> <li>Require dedication of an easement for a nearshore California Coastal Trail.</li> <li>Support the County's Coastal Plan that identifies Edwards Point as a Coastal Park.</li> <li>Please do everything possible to acquire a nearshore California Coastal Trail and protect blufftop open space on Las Varas Ranch!</li> <li>With With</li> <li>Fint Nam</li> </ul>	Signature Signature Frit Name Mullur Dear Chair Wolf and Board Members, I am concerned about the impacts of the Las Varas Ranch development on coastal trails and access. I respectfully request that the Board of Supervisors: concert your Planning Commission and ensure that the project Environmental	<ul> <li>Support your Planning Commission and ensure that the project Environmental Impact Report is revised to fully address project impacts.</li> <li>Protect historic informal public coastal access to Edwards Point.</li> <li>Require dedication of an easement for a nearshore California Coastal Trail.</li> <li>Support the County's Coastal Plan that identifies Edwards Point as a Coastal Park.</li> <li>Please do everything possible to acquire a nearshore California Coastal Trail and protect blufftop open space on Las Varas Ranch!</li> </ul>	Suffature Suffature ALLYCANANA LOVA Print Name Print Name I am concerned about the impacts of the Las Varas Ranch development on coastal trails and access. I respectfully request that the Board of Supervisors:	<ul> <li>Protect historic informal public coastal access to Edwards Point.</li> <li>Require dedication of an easement for a nearshore California Coastal Trail.</li> <li>Support the County's Coastal Plan that-identifies Edwards Point as a Coastal Park.</li> <li>Please do everything possible to acquire a nearshore California Coastal Trail and protect blufftop open space on Las Varas Ranch!</li> </ul>	<ul> <li>Dear Chair Wolf and Board Members,</li> <li>I am concerned about the impacts of the Las Varas Ranch development on coastal trails and access. I respectfully request that the Board of Supervisors:</li> <li>Support your Planning Commission and ensure that the project Environmental Impact Report is revised to fully address project impacts.</li> </ul>
Ms. Janet Wolf, Chair <b>Santa Barbara County</b> <b>Board of Supervisors</b> 123 East Anapamu Street Santa Barbara, CA 93101	Santa Barbara, CA 93101 Tail along the Gawiota Coast www.sbrails.org	Ms. Janet Wolf, Chair Santa Barbara County	Santa Barbara, CA 93101 Trail along the Gaviota Coast www.sbtrails.org	Ms. Janet Wolf, Chair <b>Santa Barbara County</b> <b>Board of Supervisors</b> 123 East Anapamu Street	Supporting the California Coastal Trail along the Gaviota Coast www.sbtrails.org
٠					
5 · · · · · · · · · · · · · · · · · · ·					

•	Trail along the Cast where the Cast	I am concerned about the impacts of the <b>Las Varas Ranch</b> development on coastal
		Dear Chair Wolf and Board Members,
	· · · · · · · · · · · · · · · · · · ·	int Name Community of Residence
		Ellen Lu. isla Victa.
	Santa Barbara, CA 93101	Juature
	123 East Anapamu Street	
	Board of Supervisors	death!!!
	Santa Barbara County	give me the wast or give me
· · · · · · · · · · · · · · · · · · ·		lease do everything possible to acquire a nearshore California Coastal Trail and rotect blufftop open space on Las Varas Ranch!
14		Support the County's Coastal Plan that identifies Edwards Point as a Coastal Park.
· ·		Require dedication of an easement for a nearshore California Coastal Trail.
		Protect historic informal public coastal access to Edwards Point.
•		Support your Planning Commission and ensure that the project Environmental Impact Report is revised to fully address project impacts.
	Trail along the Gaviota Coast www.sbtrails org	am concerned about the impacts of the Las Varas Ranch development on coastal ails and access. I respectfully request that the Board of Supervisors:
	California Coastal	Jear Chair woit and board Members,


<ul> <li>Support your Planning Commission and ensure that the project Environmental Impact Report is revised to fully address project impacts.</li> <li>Protect historic informal public coastal access to Edwards Point.</li> <li>Require dedication of an easement for a nearshore California Coastal Trail.</li> <li>Support the County's Coastal Plan that identifies Edwards Point as a Coastal Park.</li> <li>Please do everything possible to acquire a nearshore California Coastal Park.</li> <li>Please do everything possible to acquire a nearshore California Coastal Trail and protect blufftop open space on Las Varias Ranch!</li> <li>Mickway Jore way Widde Life!</li> <li>Mickway Jore way Widde Life!</li> <li>Jona Fikan Montenegro Community of Residence</li> </ul>	Signature ARVN MONANT Current Print Name Dear Chair Wolf and Board Members, 1 am concerned about the impacts of the Las Varas Ranch development on coastal trails and access. I respectfully request that the Board of Supervisors:	<ul> <li>Dear Chair Wolf and Board Members,</li> <li>Iam concerned about the impacts of the Las Varas Ranch development on coastal trails and access. I respectfully request that the Board of Supervisors:</li> <li>Support your Planning Commission and ensure that the project Environmental Impact Report is revised to fully address project impacts.</li> <li>Protect historic informal public coastal access to Edwards Point.</li> <li>Require dedication of an easement for a nearshore California Coastal Trail.</li> <li>Support the County's Coastal Plan that identifies Edwards Point as a Coastal Park.</li> <li>Please do everything possible to acquire a nearshore California Coastal Trail and protect blufftop open space on Las Varas Ranch!</li> </ul>	Ai, he need to preserve Marshlands and grantiends, the way they are fund the M Signature Killis Hun RAD MUSALAKANTE GOLETA, Killis Hun RAD MUSALAKANTE GOLETA, Community of Residence WEST CAM JUS	<ul> <li>Support your Planning Commission and ensure that the project Environmental Impact Report is revised to fully address project impacts.</li> <li>Protect historic informal public coastal access to Edwards Point.</li> <li>Require dedication of an easement for a nearshore California Coastal Trail.</li> <li>Support the County's Coastal Plan that identifies Edwards Point as a Coastal Park.</li> <li>Please do everything possible to acquire a nearshore California Coastal Trail and</li> </ul>
Ms. Janet Wolf, Chair <b>Santa Barbara County</b> <b>Board of Supervisors</b> 123 East Anapamu Street Santa Barbara, CA 93101	Board of Supervisors 123 East Anapamu Street Santa Barbara, CA 93101 California Coastal Trail along the Gaviota Coast www.sbtrails.org	Supporting the California Coastal Trail along the Gawiota Coast www.sbtrails.org	Ms. Janet Wolf, Chair <b>Santa Barbara County</b> <b>Board of Supervisors</b> 123 East Anapamu Street Santa Barbara, CA 93101	
Δ				
			· · · · · · · · · · · · · · · · · · ·	





Signature Signatu Please do everything possible to acquire a nearshore California Coastal Trail and protect blufftop open space on Las Varas Ranch! Please do everything possible to acquire a nearshore California Coastal Trail and protect blufftop open space on Las Varas Ranch! Please do everything possible to acquire a nearshore California Coastal Trail and protect blufftop open space on Las Varas Ranch! Print Name N P Support the County's Coastal Plan that identifies Edwards Point as a Coastal Park. Protect historic informal public coastal access to Edwards Point. Support your Planning Commission and ensure that the project Environmental Impact Report is revised to fully address project impacts. Support the County's Coastal Plan that identifies Edwards Point as a Coastal Park Support the County's Coastal Plan that identifies Edwards Point as a Coastal Park. Require dedication of an easement for a nearshore California Coastal Trail. Protect historic informal public coastal access to Edwards Point. Require dedication of an easement for a nearshore California Coastal Trail. Require dedication of an easement for a nearshore California Coastal Trail Support your Planning Commission and ensure that the project Environmental Impact Report is revised to fully address project impacts. Lase Keepthe train 5 Wheathy day -nx and access. I respectfully request that the Board of Supervisors Carst 2 Ron need Jiena Butter Ll' ZON alless KHYK 1 Brithe you Community of Residence Montere Goleta Girl! 2 X 30 MOT freewe Santa Barbara, CA 93101 Santa Barbara, CA 93101 123-East Anapamu Street **Board of Supervisors** 123 East Anapamu Street **Board of Supervisors** Santa Barbara County Santa Barbara County Ms. Janet Wolf, Chair Santa Barbara, CA 93101 **Board of Supervisors** Santa Barbara County Ms. Janet Wolf, Chair Ms. Janet Wolf, Chair 123 East Anapamu Street

Print Name I am concerned about the impacts of the Las Varas Ranch development on coastal trails and access. I respectfully request that the Board of Supervisors: Please do everything possible to acquire a nearshore California Coastal Trail and protect blufftop open space on Las Varas Ranch! שבמו כוומוו אאטוו מוות ה Protect historic informal public coastal access to Edwards Point. Support your Planning Commission and ensure that the project Environmental Impact Report is revised to fully address project impacts. Protect historic informal public coastal access to Edwards Point. Support your Planning Commission and ensure that the project Environmental Impact Report is revised to fully address project impacts. Support the County's Coastal Plan that identifies Edwards Point as a Coastal Park. Require dedication of an easement for a nearshore California Coastal Trail Dread Van 12-58h Mcg, 2 Santa Callan Community of Residence Callionnia Coaster Trail along the Gaviota Coast www.sbtrails.org Santa Barbara, CA 93101 **Board of Supervisors** Santa Barbara County Ms. Janet Wolf, Chair 123 East Anapamu Street COASI



<ul> <li>Support your Planning Commission and ensure that the project Environmental Impact Report is revised to fully address project impacts</li> </ul>	I am concerned about the impacts of the Las Varas Kanch development on coastal trails and access. I respectfully request that the Board of Supervisors:		Print Name BUSSE Portland OR Community of Residence	Signature 181 (School					Please do everything possible to acquire a nearshore California Coastal Trail and protect blufftop open space on Las Varas Ranch!	<ul> <li>Support the County's Coastal Plan that identifies Edwards Point as a Coastal Park.</li> </ul>	<ul> <li>Require dedication of an easement for a nearshore California Coastal Trail.</li> </ul>	<ul> <li>Protect historic informal public coastal access to Edwards Point.</li> </ul>	<ul> <li>Support your Planning Commission and ensure that the project Environmental Impact Report is revised to fully address project impacts.</li> </ul>	I am concerned about the impacts of the <b>Las Varas Ranch</b> development on coastal trails and access. I respectfully request that the Board of Supervisors:
C ASS	Gaviota Coast			Santa Barbara, CA 93101	123 East Anapamu Street	<b>Board of Supervisors</b>	Santa Barbara County	Ms. Janet Wolf, Chair	· · · · · ·					California Coastal Trail along the Gaviota Coast www.sbtrails.org
, ,	1. g . s	и, у 								· •,				·
		۴												

<ul> <li>Protect Institut Information of an easement for a nearshore California Coastal Itali.</li> <li>Support the County's Coastal Plan that identifies Edwards Point as a Coastal Park.</li> <li>Please do everything possible to acquire a nearshore California Coastal Trail and protect bluffipp open space on Las Varas Ranch!</li> <li>Support We Coastal Varia Coastal Trail and protect bluffipp open space on Las Varas Ranch!</li> <li>Support We Coastal Varia Coastal Varia V</li></ul>	<ul> <li>I am concerned about the impacts of the Las Varas Ranch development on coastal trails and access. I respectfully request that the Board of Supervisors:</li> <li>Support your Planning Commission and ensure that the project Environmental Impact Report is revised to fully address project impacts.</li> </ul>	Signature FSUAVISTACA 93117 Print Name	• Support the County's Coastal Plan that identifies Edwards Point as a Coastal Park. Please do everything possible to acquire a nearshore California Coastal Trail and protect blufftop open space on Las Varas Ranch! $Gudded Barded$	<ul> <li>trails and access. I respectfully request that the Board of Supervisors:</li> <li>Support your Planning Commission and ensure that the project Environmental Impact Report is revised to fully address project impacts.</li> <li>Protect historic informal public coastal access to Edwards Point.</li> <li>Require dedication of an easement for a nearshore California Coastal Trail.</li> </ul>	Print Name	This may to hopen	<ul> <li>Protect instoric informal public coastal access to Edwards Point.</li> <li>Require dedication of an easement for a nearshore California Coastal Trail.</li> <li>Support the County's Coastal Plan that identifies Edwards Point as a Coastal Park.</li> <li>Please do everything possible to acquire a nearshore California Coastal Trail and protect blufftop open space on Las Varas Ranch!</li> </ul>
Ms. Janet Wolf, Chair <b>Santa Barbara County</b> <b>Board of Supervisors</b> 123 East Anapamu Street Santa Barbara, CA 93101	Hair aong the Gaviota Coast www.sbtrails.org	<b>Board of Supervisors</b> 123 East Anapamu Street Santa Barbara, CA 93101	Ms. Janet Wolf, Chair <b>Santa Barbara County</b>		Santa barbara, (* 2010 -	Ms. Janet Wolf, Chair Santa Barbara County Board of Supervisors 123 East Anapamu Street	, , , ,
					• • •		••••
							.4
\$							

Print Name Support your Planning Commission and ensure that the project Environmental Impact Report is revised to fully address project impacts.
 Protect historic informal public coastal access to Edwards Point Si Please do everything possible to acquire a nearshore California Coastal Trail and protect blufftop open space on Las Varas Ranch! I am concerned about the impacts of the Las Varas Ranch development on coastal trails and access. I respectfully request that the Board of Supervisors: Support your Planning Commission and ensure that the project Environmental Impact Report is revised to fully address project impacts. Dear Chair Wolf and Board Members, Support the County's Coastal Plan that identifies Edwards Point as a Coastal Park. Protect historic informal public coastal access to Edwards Point. Require dedication of an easement for a nearshore California Coastal Trail. 0 U TORTLAND, OR Community of Residence Santa Barbara County Board of Supervisors 123 East Anapamu Street Santa Barbara, CA 93101 Supporting the California Coastal Trail along the Gaviota Coast ....ww.sbtrails.org Ms. Janet Wolf, Chair . . ÷, 1 + 1.9600 .

- Support your Planning Commission and ensure that the project Environmental Impact Report is revised to fully address project impacts.
- Protect historic informal public coastal access to Edwards Point.
- Require dedication of an easement for a nearshore California Coastal Trail
- Support the County's Coastal Plan that identifies Edwards Point as a Coastal Park.

Please do everything possible to acquire a nearshore California Coastal Trail and protect blufftop open space on Las Varas Ranch!

lichael att 2007 Surthe Balbar Community of Residence

Santa Barbara, CA 93101 123 East Anapamu Street **Board of Supervisors** Santa Barbara County Ms. Janet Wolf, Chair

- Support your Planning Commission and ensure that the project Environmental Impact Report is revised to fully address project impacts.
- Protect historic informal public coastal access to Edwards Point.
- Require dedication of an easement for a nearshore California Coastal Trail.

Please do everything possible to acquire a nearshore California Coastal Trail and protect blufftop open space on Las Varas Ranch! Support the County's Coastal Plan that identifies Edwards Point as a Coastal Park

ALONO COMO ? d d 6 UM) NNONS È

Require dedication of an easement for a nearshore California Coastal Trail. Protect historic informal public coastal access to Edwards Point. proport your manning commission and ensure that the project Environmental Impact Report is revised to fully address project impacts.

ase do everything possible to acquire a nearshore California Coastal Trail and steet blufftop open space on Las Varas Ranch! Support the County's Coastal Plan that identifies Edwards Point as a Coastal Park.

Ceep the ftr19 d at access.

Low han d Jente Ulaphy n Community of Residence

Santa Barbara, CA 93101 123 East Anapamu Street **Board of Supervisors** Santa Barbara County Ms. Janet Wolf, Chair

Santa Barbara, CA 93101 123 East Anapamu Street **Board of Supervisors** Santa Barbara County Ms. Janet Wolf, Chair

I am concerned about the impacts of the Las Varas Ranch development on coastal trails and access. I respectfully request that the Board of Supervisors: Dear Chair Wolf and Board Members, ease do everything possible to acquire a nearshore California Coastal Trail and otect blufftop open space on Las Varas Ranch! Require dedication of an easement for a nearshore California Coastal Trail. Protect historic informal public coastal access to Edwards Point. Support your Planning Commission and ensure that the project Environmental Impact Report is revised to fully address project impacts. Support the County's Coastal Plan that identifies Edwards Point as a Coastal Park (E. Mute Vil A 124C + 1 0 11/4 05



Santa Barbara, CA 93101 **Board of Supervisors** Santa Barbara County Ms. Janet Wolf, Chair 123 East Anapamu Street

r and concerned about the impacts of the **Las varias Kanch** development trails and access. I respectfully request that the Board of Supervisors:

ronmental astal Trail. Coastal Park. Trail and	Signature Signature Print Name Print Print Pr	<ul> <li>Require dedication of an easement for a nearshore California Coastal Trail.</li> <li>Support the County's Coastal Plan that identifies Edwards Point as a Coastal Park.</li> <li>Please do everything possible to acquire a nearshore California Coastal Trail and protect blufftop open space on Las Varas Ranch!</li> <li>Marchine County's Coastal Trail and the count of the c</li></ul>	<ul> <li>I am concerned about the impacts of the Las Varas Ranch development on coastal Gaviote trails and access. I respectfully request that the Board of Supervisors:</li> <li>Support your Planning Commission and ensure that the project Environmental Impact Report is revised to fully address project impacts.</li> <li>Protect historic informal public coastal access to Edwards Point.</li> </ul>	WAS community of Residence	Ms. Ja Santa Boarc	Please do everything possible to acquire a nearshore California Coastal Trail and protect blufftop open space on Las Varas Ranch!
Ms. Janef Wolf, Chair <b>Santa Barbara County</b> <b>Board of Supervisors</b> 123 East Anapamu Street Santa Barbara, CA 93101	Santa Barbara, CA 93101	Ms. Janet Wolf, Chair <b>Santa Barbara County</b> <b>Board of Supervisors</b> 123 East Anapamu Street	Trail along the Gaviota Coast www.sbtrails.org	Santa Barbara, CA 93101	Ms. Janet Wolt, Chair Santa Barbara County Board of Supervisors 123 East Anapamu Street	2

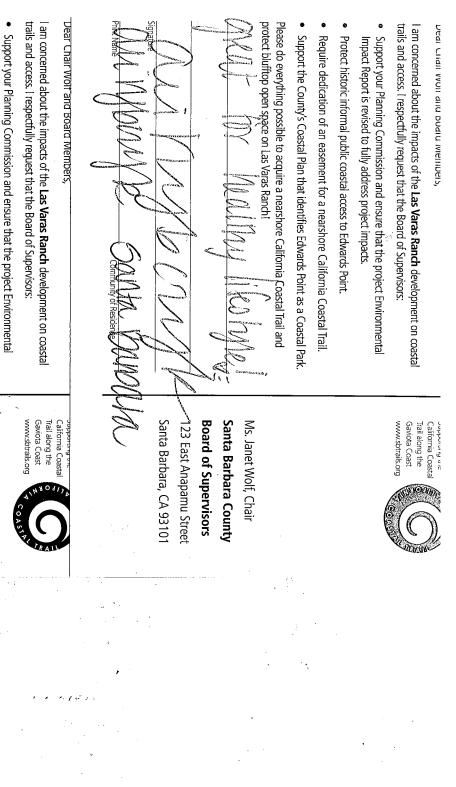
٨

. . . .

<ul> <li>trails and access. I respectfully request that the Board of Supervisors:</li> <li>Support your Planning Commission and ensure that the project Environmental Impact Report is revised to fully address project impacts.</li> <li>Protect historic informal public coastal access to Edwards Point.</li> </ul>	Print Name	Sionature	the low has the	<ul> <li>Support the County's Coastal Plan that identifies Edwards Point as a Coastal Park.</li> <li>Please do everything possible to acquire a nearshore California Coastal Trail and protect blufftop open space on Las Varas Ranch!</li> </ul>	<ul> <li>Protect historic informal public coastal access to Edwards Point.</li> <li>Require dedication of an easement for a nearshore California Coastal Trail.</li> </ul>	<ul> <li>Trails and access. I respectfully request that the Board of Supervisors:</li> <li>Support your Planning Commission and ensure that the project Environmental Impact Report is revised to fully address project impacts.</li> </ul>	am concerned about the impacts of the Las Varas Ranch development on coastal
www.sbtrails.org		123 East Anapamu Street Santa Barbara. CA 93101	Ms. Janet Wolf, Chair Santa Barbara County Board of Supervisors			Gaviota Coast www.sbtrails.org	Supporting the California Coastal Trail along the
· · · · · · · · · · · · · · · · · · ·							
,	ć						
	,			• • •,			
1 + 11 1 5 2 3							
· · · ·	. •					•	
•			•				
					•		

• . • .

Signature June June June June June June June Jun	<ul> <li>Protect instoric informal public coastal access to Edwards Point.</li> <li>Require dedication of an easement for a nearshore California Coastal Trail.</li> <li>Support the County's Coastal Plan that identifies Edwards Point as a Coastal Park.</li> <li>Please do everything possible to acquire a nearshore California Coastal Trail and protect blufftop open space on Las Varas Ranch!</li> </ul>	<ul> <li>I am concerned about the impacts of the Las Varas Ranch development on coastal trails and access. I respectfully request that the Board of Supervisors:</li> <li>Support your Planning Commission and ensure that the project Environmental Impact Report is revised to fully address project impacts.</li> </ul>	Fint Name Community of Residence	March be rad.	Protect blufftop open space on Las Varas Ranch! Protect blufftop open space on Las Varas Ranch!	<ul> <li>Protect historic informal public coastal access to Edwards Point.</li> <li>Require dedication of an easement for a nearshore California Coastal Trail.</li> <li>Support the County's Coastal Plan that identifies Edwards Point as a Coastal Park.</li> </ul>	<ul> <li>I am concerned about the impacts of the Las Varas Ranch development on coastal trails and access. I respectfully request that the Board of Supervisors:</li> <li>Support your Planning Commission and ensure that the project Environmental Impact Report is revised to fully address project impacts.</li> </ul>	Print Name	for all neutranks. Thank yn!	Please kup the coastline available	<sup>o</sup> ark,	<ul> <li>Impact Report is revised to fully address project impacts.</li> <li>Protect historic informal public coastal access to Edwards Point.</li> <li>Require dedication of an essentiant for a nearchore California Coastal Tail</li> </ul>
Santa Barbara County Board of Supervisors 123 East Anapamu Street Santa Barbara, CA 93101	Ms. Janet Wolf, Chair	Gaviota Coast www.sbtrails.org		<b>Board of Supervisors</b> 123 East Anapamu Street Santa Barbara, CA 93101	Ms. Janet Wolf, Chair Santa Barbara County		Iral along the Gaviota Coast www.sbtralls.org	τ.	Board of Supervisors 123 East Anapamu Street Santa Barbara, CA 93101	Ms. Janet Wolf, Chair Santa Barbara County		-
		I • •		: :	· · ·	· .		·		,	······· · · · · · · · · · · · · · · ·	
· ·		: • •					•		•	• •		
۵.			· ·							•	· · ·	



• • •

ear Chair Wolf and Board N
d Members,

am concerned about the impacts of the Las Varas Ranch development on coastal ails and access. I respectfully request that the Board of Supervisors:

Support your Planning Commission and ensure that the project Environmental Impact Report is revised to fully address project impacts.

Protect historic informal public coastal access to Edwards Point. Require dedication of an easement for a nearshore California Coastal Trail.

ease do everything possible to acquire a nearshore California Coastal Trail and steet blufftop open space on Las Varas Ranch! Support the County's Coastal Plan that identifies Edwards Point as a Coastal Park

Please Weinberger Z KUN put lue KON N baul alling R

Santa Barbara, CA 93101 123 East Anapamu Street **Board of Supervisors** Santa Barbara County Ms. Janet Wolf, Chair

Dear Chair Wolf and Board Members,

I am concerned about the impacts of the Las Varas Ranch development on coastal trails and access. I respectfully request that the Board of Supervisors:

- Support your Planning Commission and ensure that the project Environmental Impact Report is revised to fully address project impacts.
- Protect historic informal public coastal access to Edwards Point.
- Require dedication of an easement for a nearshore California Coastal Trail.
- Support the County's Coastal Plan that identifies Edwards Point as a Coastal Park

Please do everything possible to acquire a nearshore California Coastal Trail and protect blufftop open space on Las Varas Ranch!

WANT D A A A GWE LIS LOCAL ON THE CONST

ACIE CLENES AQUESS P Community of Resid Durk Cox -

I am concerned about the impacts of the Las Varas Ranch development on coastal trails and access. I respectfully request that the Board of Supervisors:

- Support your Planning Commission and ensure that the project Environmental Impact Report is revised to fully address project impacts.
- Protect historic informal public coastal access to Edwards Point.
- Require dedication of an easement for a nearshore California Coastal Trail.
- Support the County's Coastal Plan that identifies Edwards Point as a Coastal Park.
- Please do everything possible to acquire a nearshore California Coastal Trail and protect blufftop open space on Las Varas Ranch!





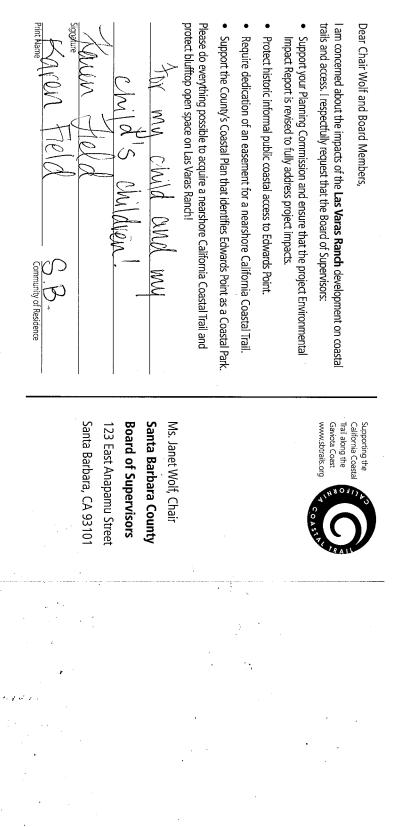
Ms. Janet Wolf, Chair **Board of Supervisors** Santa Barbara County Santa Barbara, CA 93101 123 East Anapamu Street

Santa Barbara, CA 93101

123 East Anapamu Street

**Board of Supervisors** 

Ms. Janet Wolf, Chair Santa Barbara County



Protect blufftop open space on Las Varas Ranch!	<ul> <li>I am concerned about the impacts of the Las Varas Ranch development on coastal trails and access. I respectfully request that the Board of Supervisors:</li> <li>Support your Planning Commission and ensure that the project Environmental Impact Report is revised to fully address project impacts.</li> <li>Protect historic informal public coastal access to Edwards Point.</li> <li>Require dedication of an easement for a nearshore California Coastal Trail.</li> <li>Support the County's Coastal Plan that identifies Edwards Point as a Coastal Park.</li> </ul>	<ul> <li>Support your Pranning Commission and ensure trut use project impacts.</li> <li>Protect historic informal public coastal access to Edwards Point.</li> <li>Require dedication of an easement for a nearshore California Coastal Trail.</li> <li>Support the County's Coastal Plan that identifies Edwards Point as a Coastal Park.</li> <li>Please do everything possible to acquire a nearshore California Coastal Park.</li> <li>Please do everything possible to acquire a nearshore California Coastal Trail and protect blufftop open space on Las Varas Ranch!</li> <li>WANT ACLES THE BURE TOP TRAIL.</li> <li>Streame</li> <li>Sawra BARGARA</li> <li>Print Name</li> </ul>		<ul> <li>Tam concerned about the Impacts of the Las varas Kanch development on coastal trails and access. I respectfully request that the Board of Supervisors:</li> <li>Support your Planning Commission and ensure that the project Environmental Impact Report is revised to fully address project impacts.</li> <li>Protect historic informal public coastal access to Edwards Point.</li> <li>Require dedication of an easement for a nearshore California Coastal Trail.</li> <li>Support the County's Coastal Plan that identifies Edwards Point as a Coastal Park.</li> </ul>	Please allow us to hike along the coast. No one wants the 101 For their hiking manye Pinning Shapiro	<ul> <li>I am concerned about the impacts of the Las Varas Ranch development on coastal trails and access. I respectfully request that the Board of Supervisors:</li> <li>Support your Planning Commission and ensure that the project Environmental Impact Report is revised to fully address project impacts.</li> <li>Protect historic informal public coastal access to Edwards Point.</li> <li>Require dedication of an easement for a nearshore California Coastal Trail.</li> <li>Support the County's Coastal Plan that identifies Edwards Point as a Coastal Park.</li> <li>Please do everything possible to acquire a nearshore California Coastal Trail and protect blufftop open space on Las Varas Ranch!</li> </ul>
Ms. Janet Wolf, Chair <b>Santa Barbara County</b> <b>Board of Supervisors</b> 123 East Anapamu Street Santa Barbara, CA 93101	California Coasta Trail along the Gaviota Coast www.sbtrails.org	Ms. Janet Wolf, Chair Santa Barbara County Board of Supervisors 123 East Anapamu Street Santa Barbara, CA 93101	Ms. Janet Wolf, Chair Santa Barbara County Board of Supervisors 123 East Anapamu Street Santa Barbara, CA 93101	Gaviota Coast www.sbtrails.org	Ms. Janet Wolf, Chair Santa Barbara County Board of Supervisors 123 East Anapamu Street Santa Barbara, CA 93101	California Coastal Trail along the Gawicta Coast www.sbtrails.org
· · · · · · · · · · · · · · · · · · ·			· · · · · · · · · · · · · · · · · · ·	· · · · · · · · · · · · · · · · · · ·		
						•
۵		· · · ·				·

Community of Residence Trant concerned about the Impacts of the Las Varas Kanch development on coastal trails and access. I respectfully request that the Board of Supervisors: Support your Planning Commission and ensure that the project Environmental Impact Report is revised to fully address project impacts.	auts the	Please allow us to hike	<ul> <li>Support the County's Coastal Plan that identifies Edwards Point as a Coastal Park.</li> <li>Please do everything possible to acquire a nearshore California Coastal Trail and protect blufftop open space on Las Varas Ranch!</li> </ul>	<ul> <li>Protect historic informal public coastal access to Edwards Point.</li> <li>Require dedication of an easement for a nearshore California Coastal Trail.</li> </ul>	<ul> <li>Support your Planning Commission and ensure that the project Environmental Impact Report is revised to fully address project impacts.</li> </ul>	I am concerned about the impacts of the Las Varas Ranch development on coastal trails and access. I respectfully request that the Board of Supervisors:
Gaviota Coast	123 East Anapamu Street Santa Barbara, CA 93101	Ms. Janet Wolf, Chair Santa Barbara County Board of Supervisors				California Coastal Tail along the Gaviota Coast www.stbrails.org
· ••••••						
,			· ··,			
1 6 6 9 5 8 5					r	
					•	
		:		•		

<ul> <li>Require dedication of an easement for a nearshore California Coastal Trail.</li> <li>Support the County's Coastal Plan that identifies Edwards Point as a Coastal Park.</li> <li>Please do everything possible to acquire a nearshore California Coastal Trail and protect blufftop open space on Las Varas Ranch!</li> <li>Herdor Cock I love a</li> <li>Herdor I love A<th>Signature Signature Fint Name I am concerned about the impacts of the Las Varas Ranch development on coastal trails and access. I respectfully request that the Board of Supervisors: Support your Planning Commission and ensure that the project Environmental Impact Report is revised to fully address project Impacts. Protect historic informal public coastal acress to Edwards Point</th><th><ul> <li>Require dedication of an easement for a nearshore California Coastal Trail.</li> <li>Support the County's Coastal Plan that identifies Edwards Point as a Coastal Park.</li> <li>Please do everything possible to acquire a nearshore California Coastal Trail and protect blufftop open space on Las Varas Ranch!</li> <li>Please Support the Collaboration Coastal Trail.</li> </ul></th><th><ul> <li>I am concerned about the impacts of the Las Varas Ranch development on coastal trails and access. I respectfully request that the Board of Supervisors:</li> <li>Support your Planning Commission and ensure that the project Environmental Impact Report is revised to fully address project impacts.</li> <li>Protect historic informal public coastal access to Edwards Point.</li> </ul></th><th>Signature Barl Olsen Goleta Print Name Contraction</th><th><ul> <li>I am concerned about the impacts of the Las Varas Ranch development on coastal trails and access. I respectfully request that the Board of Supervisors:</li> <li>Support your Planning Commission and ensure that the project Environmental Impact Report is revised to fully address project impacts.</li> <li>Protect historic informal public coastal access to Edwards Point.</li> <li>Require dedication of an easement for a nearshore California Coastal Trail.</li> <li>Support the County's Coastal Plan that identifies Edwards Point as a Coastal Park.</li> <li>Please do everything possible to acquire a nearshore California Coastal Trail and protect blufftop open space on Las Varas Ranch!</li> </ul></th></li></ul>	Signature Signature Fint Name I am concerned about the impacts of the Las Varas Ranch development on coastal trails and access. I respectfully request that the Board of Supervisors: Support your Planning Commission and ensure that the project Environmental Impact Report is revised to fully address project Impacts. Protect historic informal public coastal acress to Edwards Point	<ul> <li>Require dedication of an easement for a nearshore California Coastal Trail.</li> <li>Support the County's Coastal Plan that identifies Edwards Point as a Coastal Park.</li> <li>Please do everything possible to acquire a nearshore California Coastal Trail and protect blufftop open space on Las Varas Ranch!</li> <li>Please Support the Collaboration Coastal Trail.</li> </ul>	<ul> <li>I am concerned about the impacts of the Las Varas Ranch development on coastal trails and access. I respectfully request that the Board of Supervisors:</li> <li>Support your Planning Commission and ensure that the project Environmental Impact Report is revised to fully address project impacts.</li> <li>Protect historic informal public coastal access to Edwards Point.</li> </ul>	Signature Barl Olsen Goleta Print Name Contraction	<ul> <li>I am concerned about the impacts of the Las Varas Ranch development on coastal trails and access. I respectfully request that the Board of Supervisors:</li> <li>Support your Planning Commission and ensure that the project Environmental Impact Report is revised to fully address project impacts.</li> <li>Protect historic informal public coastal access to Edwards Point.</li> <li>Require dedication of an easement for a nearshore California Coastal Trail.</li> <li>Support the County's Coastal Plan that identifies Edwards Point as a Coastal Park.</li> <li>Please do everything possible to acquire a nearshore California Coastal Trail and protect blufftop open space on Las Varas Ranch!</li> </ul>
Ms. Janet Wolf, Chair <b>Santa Barbara County</b> <b>Board of Supervisors</b> 123 East Anapamu Street Santa Barbara, CA 93101	Trait along the Gaviota Coast www.sbtrails.org	Ms. Janet Wolf, Chair Santa Barbara County Board of Supervisors	Trail along the Gaviota Coast www.sbtrails.org	Santa Barbara County Board of Supervisors 123 East Anapamu Street Santa Barbara, CA 93101	California Coastal Trail along the Gaviota Coast www.sbtrails.org
			I		
۵.					

<ul> <li>Support your Planning Commission and ensure that the project Environmental Impact Report is revised to fully address project impacts.</li> </ul>	I am concerned about the impacts of the Las Varas Ranch development on coastal trails and access. I respectfully request that the Board of Supervisors:	Signature SUNDA (SATE) FOR The SAIN TO BUNDAND Community of Residence Collector	<ul> <li>Support your Planning Commission and ensure that the project Environmental Impact Report is revised to fully address project impacts.</li> <li>Protect historic informal public coastal access to Edwards Point.</li> <li>Require dedication of an easement for a nearshore California Coastal Trail.</li> <li>Support the County's Coastal Plan that identifies Edwards Point as a Coastal Park.</li> <li>Please do everything possible to acquire a nearshore California Coastal Trail and protect blufftop open space on Las Varas Ranch!</li> </ul>	I am concerned about the impacts of the Las Varas Ranch development on coastal trails and access. I respectfully request that the Board of Supervisors:
	Galifornia Coastal Trail along the Gaviota Coast www.sbtrails.org		Ms. Janet Wolf, Chair <b>Santa Barbara County</b> <b>Board of Supervisors</b> 123 East Anapamu Street Santa Barbara, CA 93101	raii along une Gawota Coast www.sbtrails.org
		ĩ		
,		*		
	1 1.3 C 3			
	- -	v -		
		•		

	Print Name Andre Arellaine Isla Vista	Signature And C			Please do everything possible to acquire a nearshore California Coastal Trail and protect blufftop open space on Las Varas Ranch!	<ul> <li>Require dedication of an easement for a nearshore California Coastal Trail.</li> <li>Support the County's Coastal Plan that identifies Edwards Point as a Coastal Park.</li> </ul>	<ul> <li>Protect historic informal public coastal access to Edwards Point.</li> </ul>	<ul> <li>Support your Planning Commission and ensure that the project Environmental Impact Report is revised to fully advises project impacts</li> </ul>	am concerned about the impacts of the Las Varas Ranch development on coastal		Maria SULIS Janca GOLOTA	Signature Diane to the State	multing:	I LOVE TO MIKE ENERLY	Please do everything possible to acquire a nearshore California Coastal Trail and protect blufftop open space on Las Varas Ranch! $1$	<ul> <li>Nequire dedication of an easement for a nearshore California Coastal Trail.</li> <li>Support the County's Coastal Plan that identifies Edwards Point as a Coastal Park.</li> </ul>	Protect historic informal public coastal access to Edwards Point.	- INTRACT INERPORT TO TURY ADDRESS DIDIECT IMPROVE	Signature Timethy 11/50 Carta Barbara			Burnful Jarmy along bluffs	Please do everything possible to acquire a nearshore California Coastal Trail and protect blufftop open space on Las Varas Ranch!
		Santa Barbara, CA 93101	Board of Supervisors 123 East Anapamu Street	Ms. Janet Wolf, Chair Santa Barbara County					Trail along the Gaviota Coast			Santa Barbara, CA 93101	Board of Supervisors 123 East Anapamu Street	Ms. Janet Wolf, Chair Santa Barbara County						123 East Anapamu Street Santa Barbara. CA 93101	Board of Supervisors	Ms. Janet Wolf, Chair Santa Barbara County	х 
· · ·					· · · · · · · · · · · · · · · · · · ·			:	(	•			· .									· · · · · · · · · · · · · · · · · · ·	• • • • •
						•											•		۰ ۱				

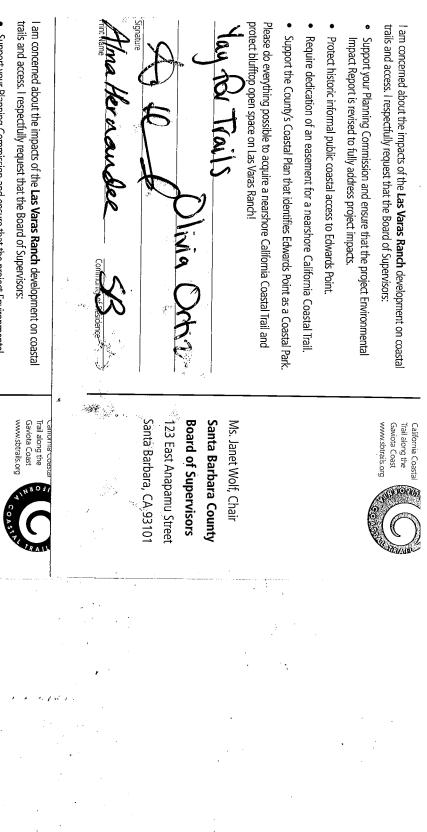
ð.

1

. . .

Print Name Require dedication of an easement for a nearshore California Coastal Trail.
Support the County's Coastal Plan that identifies Edwards Point as a Coastal Park. • Protect historic informal public coastal access to Edwards Point. Please do everything possible to acquire a nearshore California Coastal Trail and protect blufftop open space on Las Varas Ranch! Support your Manning commander on concernments. Impact Report is revised to fully address project impacts. 26.80 Protect historic informal public coastal access to Edwards Point. . سن محالمات على الله المالكة of the Las Varas Ranch development on coastal trails and access. I respectfully request that the Board of Supervisors: Require dedication of an easement for a nearshore California Coastal Trail. Support your Planning Commission and ensure that the project Environmental Impact Report is revised to fully address project impacts. Support the County's Coastal Plan that identifies Edwards Point as a Coastal Park. 5 Crescert D. Cover i vaj Crammy ings Community of Residence SB S 123 East Anapamu Street Santa Barbara, CA 93101 Tail along the Gaviora Coast www.sbtrails.org Santa Barbara County **Board of Supervisors** Ms. Janet Wolf, Chair 1 4 1.1515

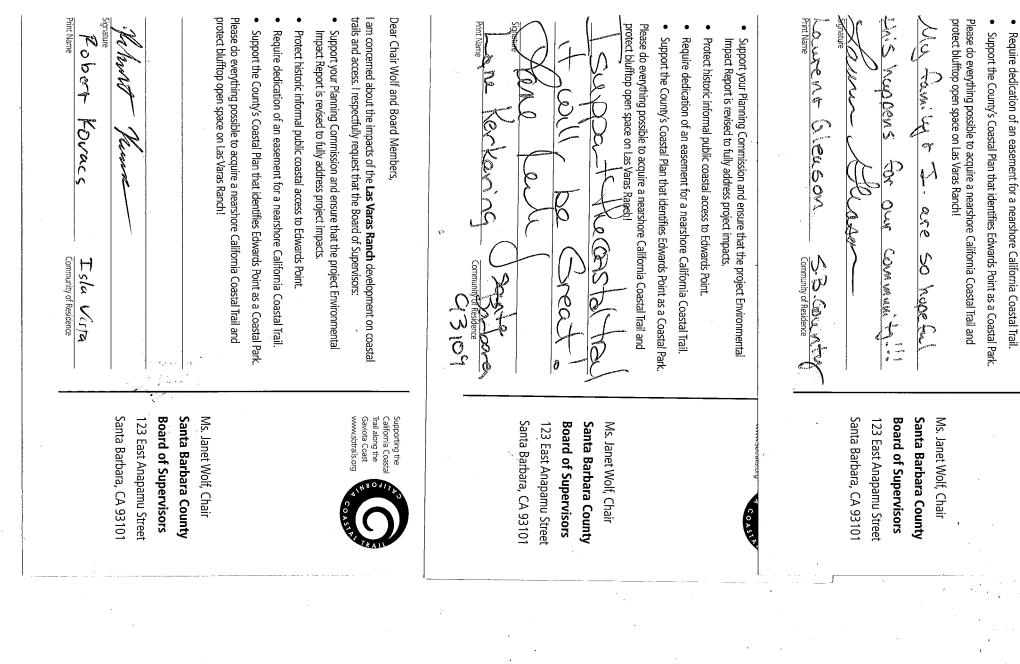
		Print Name Print	al stal Park.	We spend every weekend hiking. Signature J Musson Carpintena Lucy Musson Carpintena	<ul> <li>Support your Planning Commission and ensure that the project Environmental Impact Report is revised to fully address project impacts.</li> <li>Protect historic informal public coastal access to Edwards Point.</li> <li>Require dedication of an easement for a nearshore California Coastal Trail.</li> <li>Support the County's Coastal Plan that identifies Edwards Point as a Coastal Park.</li> <li>Please do everything possible to acquire a nearshore California Coastal Trail and</li> </ul>
	Ms. Janet Wolf, Chair <b>Santa Barbara County</b> <b>Board of Supervisors</b> 123 East Anapamu Street Santa Barbara, CA 93101	Ms. Janet Wolf, Chair Santa Barbara County Board of Supervisors 123 East Anapamu Street Santa Barbara, CA 93101 Santa Barbara, CA 93101	Trail along the Gaviota Coast www.sbtrails.org	Ms. Janet Wolf, Chair <b>Santa Barbara County</b> <b>Board of Supervisors</b> 123 East Anapamu Street Santa Barbara, CA 93101	
			I I .		
					•
۵		·			



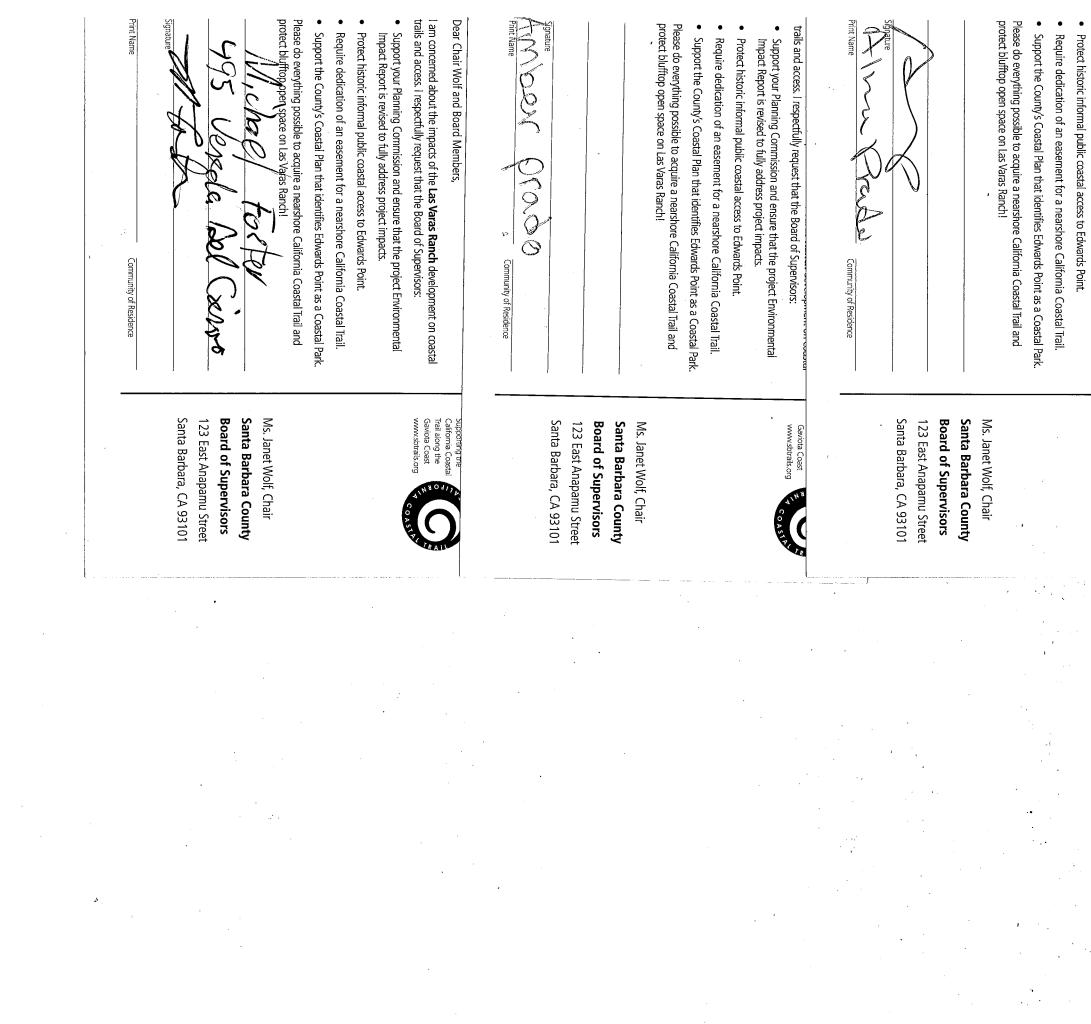
I am concerned about the impacts of the Las Varas Ranch development on coastal trails and access. I respectfully request that the Board of Supervisors: S Support your Planning Commission and ensure that the project Environmental Impact Report is revised to fully address project impacts. Please do everything possible to acquire a nearshore California Coastal Trail and protect blufftop open space on Las Varas Ranch! I am concerned about the impacts of the Las Varas Ranch development on coastal trails and access. I respectfully request that the Board of Supervisors: Carly Print Name Protect historic informal public coastal access to Edwards Point. Please do everything possible to acquire a nearshore California Coastal Trail and protect blufftop open space on Las Varas Ranch! Please do everything possible to acquire a nearshore California Coastal Trail and protect blufftop open space on Las Varas Ranch! ٠ Protect historic informal public coastal access to Edwards Point. Print Name Require dedication of an easement for a nearshore California Coastal Trail. Require dedication of an easement for a nearshore California Coastal Trail. Support the County's Coastal Plan that identifies Edwards Point as a Coastal Park. Require dedication of an easement for a nearshore California Coastal Trail. Protect historic informal public coastal access to Edwards Point. Support your Planning Commission and ensure that the project Environmental Impact Report is revised to fully address project impacts. INCY CARLETON Support the County's Coastal Plan that identifies Edwards Point as a Coastal Park. 1 - MARD LANNS Support the County's Coastal Plan that identifies Edwards Point as a Coastal Park. R family loves hiking BARAicie Jer Con Conv or where I A Community of Residence Gole to Trail along une Gaviota Coast www.sbtrails.org Santa Barbara, CA 93101 Ms. Janet Wolf, Chair Santa Barbara County 123 East Anapamu Street **Board of Supervisors** Santa Barbara, CA 93101 Santa Barbara County 123 East Anapamu Street **Board of Supervisors** Santa Barbara County Ms. Janet Wolf, Chair Santa Barbara, CA 93101 123 East Anapamu Street **Board** of Supervisors Ms. Janet Wolf, Chair · · · · · · .

<ul> <li>I am concerned about the impacts of the Las Varas Ranch development on coastal trails and access. I respectfully request that the Board of Supervisors:</li> <li>Support your Planning Commission and ensure that the project Environmental Impact Report is revised to fully address project impacts.</li> </ul>	Signature V CV Sandard Bridard	Please do everything possible to acquire a nearshore California Coastal Irali and protect blufftop open space on Las Varas Ranch!	<ul> <li>Require dedication of an easement for a nearshore California Coastal Trail.</li> <li>Support the County's Coastal Plan that identifies Edwards Point as a Coastal Park.</li> </ul>	<ul> <li>I am concerned about the impacts of the Las Varas Ranch development on coastal trails and access. I respectfully request that the Board of Supervisors:</li> <li>Support your Planning Commission and ensure that the project Environmental Impact Report is revised to fully address project Impacts.</li> <li>Protect historic informal public coastal access to Edwards Point.</li> </ul>
Trail along the Gaviota Coast www.sbtrails.org		Ms. Janet Wolf, Chair Santa Barbara County Board of Supervisors 123 East Anapamu Street Santa Barbara, CA 93101		Trail along the Gaviota Coast www.sbtrails.org
			•	
•	• •			

ploid cc

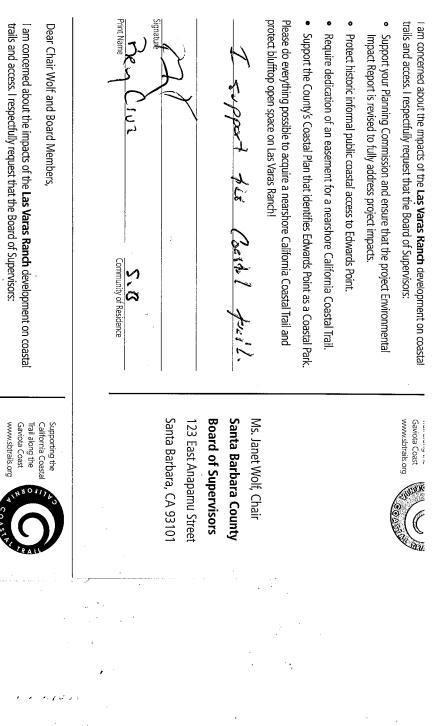


<ul> <li>Protect historic informal public coastal access to Edwards Point.</li> </ul>	<ul> <li>Support your Planning Commission and ensure that the project Environmental Impact Report is revised to fully address project impacts.</li> </ul>		Print Name Community of Residence	Signature					protect blufftop open space on Las Varas Ranch!	Please do everything possible to acquire a nearshore California Coastal Irail and	<ul> <li>Support the County's Coastal Plan that identifies Edwards Point as a Coastal Park.</li> </ul>	<ul> <li>Require dedication of an easement for a nearshore California Coastal Trail.</li> </ul>	<ul> <li>Protect historic informal public coastal access to Edwards Point.</li> </ul>	<ul> <li>Support your Planning Commission and ensure that the project Environmental Impact Report is revised to fully address project impacts.</li> </ul>	I am concerned about the impacts of the Las Varas Ranch development on coastal trails and access. I respectfully request that the Board of Supervisors:	
				Santa Barbara, CA 93101	123 East Anapamu Street	Board of Supervisors	Santa Barbara County	Ms. Janet Wolf, Chair							Trail along the Gaviota Coast www.sbtrails.org	California Coastal 🔊 🕎
	· · · · ·	· • • • • • • •												•		



PHIL NAME trails and access. I respectfully request that the Board of Supervisors: Please do everything possible to acquire a nearshore California Coastal Trail and protect blufftop open space on Las Varas Ranch! I am concerned about the impacts of the Las Varas Ranch development on coastal trails and access. I respectfully request that the Board of Supervisors: Support your Planning Commission and ensure that the project Environmental Impact Report is revised to fully address project impacts. Support the County's Coastal Plan that identifies Edwards Point as a Coastal Park. Require dedication of an easement for a nearshore California Coastal Trail. Protect historic informal public coastal access to Edwards Point. Support your Planning Commission and ensure that the project Environmental Impact Report is revised to fully address project impacts. ð 2 mart 20 2/124/shaw H Lo Community of Residence teed Santa Barbara, CA 93101 Calloring Chaster Trail along the Gaviota Coast **Board of Supervisors** Santa Barbara County Ms. Janet Wolf, Chair 123 East Anapamu Street

<ul> <li>Protect historic informal public coastal access to Edwards Point.</li> <li>Protect historic informal public coastal access to Edwards Point.</li> <li>Require dedication of an easement for a nearshore California Coastal Irail.</li> <li>Support the County's Coastal Plan that identifies Edwards Point as a Coastal Park.</li> <li>Please do everything possible to acquire a nearshore California Coastal Park.</li> <li>Please do everything possible to acquire a nearshore California Coastal Park.</li> <li>Please do everything possible to acquire a nearshore California Coastal Park.</li> <li>Please do everything possible to acquire a nearshore California Coastal Park.</li> <li>Please do everything possible to acquire a nearshore California Coastal Park.</li> <li>Please do everything possible to acquire a nearshore California Coastal Park.</li> <li>Please do everything possible to acquire a nearshore California Coastal Park.</li> <li>Please do everything possible to acquire a nearshore California Coastal Park.</li> <li>Please do everything possible to acquire a nearshore California Coastal Park.</li> <li>Please do everything possible to acquire a nearshore California Coastal Park.</li> <li>Please do everything possible to acquire a nearshore California Coastal Trail and protect blufftop open space on Las Varas Ranch!</li> <li>Gamma Active A</li></ul>	<ul> <li>I am concerned about the impacts of the Las Varas Ranch development on coastal trails and access. I respectfully request that the Board of Supervisors:</li> <li>Support your Planning Commission and ensure that the project Environmental Impact Report is revised to fully address project impacts.</li> </ul>	Signature Andrew Williams Andrew Williams Goldeta Community of Residence	<ul> <li>I am concerned about the impacts of the Las Varas Ranch development on coastal trails and access. I respectfully request that the Board of Supervisors:</li> <li>Support your Planning Commission and ensure that the project Environmental Impact Report is revised to fully address project impacts.</li> <li>Protect historic informal public coastal access to Edwards Point.</li> <li>Require dedication of an easement for a nearshore California Coastal Trail.</li> <li>Support the County's Coastal Plan that identifies Edwards Point as a Coastal Park.</li> <li>Please do everything possible to acquire a nearshore California Coastal Trail and protect blufftop open space on Las Varas Ranch.</li> </ul>	Makel derelig og santale Recent Diast for over gjærse to posterie Signiture Frint Name Col Lien Li Martin of Residence Community of Residence	<ul> <li>Support your Planning Commission and ensure that the project Environmental Impact Report is revised to fully address project impacts.</li> <li>Protect historic informal public coastal access to Edwards Point.</li> <li>Require dedication of an easement for a nearshore California Coastal Trail.</li> <li>Support the County's Coastal Plan that identifies Edwards Point as a Coastal Park.</li> <li>Please do everything possible to acquire a nearshore California Coastal Trail and protect blufftop open space on Las Varas Ranch!</li> </ul>
Ms. Janet Wolf, Chair <b>Santa Barbara County</b> <b>Board of Supervisors</b> 123 East Anapamu Street Santa Barbara, CA 93101	Trail along the Gaviota Coast www.sbtrails.org	Ms. Janet Wolf, Chair Santa Barbara County Board of Supervisors 123 East Anapamu Street Santa Barbara, CA 93101	Galionic Coastal Trail along the Gaviota Coast www.sbtrails.org	Ms. Janet Wolf, Chair Santa Barbara County Board of Supervisors 123 East Anapamu Street Santa Barbara, CA 93101	
					1
۵.					,



• • •

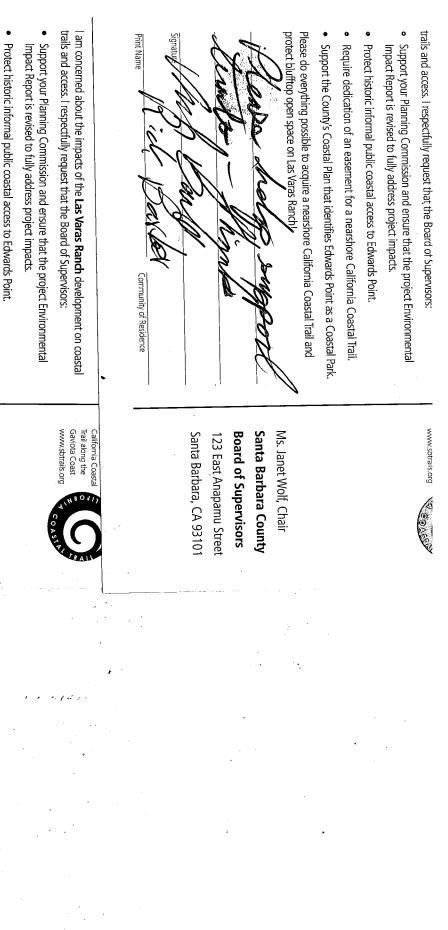
<ul> <li>Require dedication of an easement for a nearshore California Coastal Trail.</li> <li>Support the County's Coastal Plan that identifies Edwards Point as a Coastal Park.</li> <li>Please do everything possible to acquire a nearshore California Coastal Trail and protect blufftop open space on Las Varas Ranch!</li> </ul>	Signature  ALUMA HANCOCK EAR BAY  Fint Name  Dear Chair Wolf and Board Members,  I am concerned about the impacts of the Las Varas Ranch development on coastal trails and access. I respectfully request that the Board of Supervisors:  Support your Planning Commission and ensure that the project Environmental Impact Report is revised to fully address project impacts.  Protect historic informal public coastal access to Edwards Point.	<ul> <li>Support Report is revised to fully address project impacts.</li> <li>Protect historic informal public coastal access to Edwards Point.</li> <li>Require dedication of an easement for a nearshore California Coastal Trail.</li> <li>Support the County's Coastal Plan that identifies Edwards Point as a Coastal Plant.</li> <li>Please do everything possible to acquire a nearshore California Coastal Trail and protect blufftop open space on Las Varas Ranch!</li> <li>YES DIEDES V</li> </ul>	Signature Signature Print Name Print Na	<ul> <li>I am concerned about the impacts of the Las Varas Ranch development on coastal trails and access. I respectfully request that the Board of Supervisors:</li> <li>Support your Planning Commission and ensure that the project Environmental Impact Report is revised to fully address project impacts.</li> <li>Protect historic informal public coastal access to Edwards Point.</li> <li>Require dedication of an easement for a nearshore California Coastal Trail.</li> <li>Support the County's Coastal Plan that identifies Edwards Point as a Coastal Plantk.</li> <li>Please do everything possible to acquire a nearshore California Coastal Trail and protect blufftop open space on Las Varas Ranch!</li> </ul>	• Support the County's Coastal Plan that identifies Edwards Point as a Coastal Park. Please do everything possible to acquire a nearshore California Coastal Trail and protect blufftop open space on Las Varas Ranch! Asignature Signature Asignathethethethethethethethethethethethethet	<ul> <li>I am concerned about the impacts of the Las Varas. Ranch development on coastal trails and access. I respectfully request that the Board of Supervisors:</li> <li>Support your Planning Commission and ensure that the project Environmental Impact Report is revised to fully address project impacts.</li> <li>Protect historic informal public coastal access to Edwards Point.</li> <li>Require dedication of an easement for a nearshore California Coastal Trail.</li> </ul>
Ms. Janet Wolf, Chair <b>Santa Barbara County</b> <b>Board of Supervisors</b> 123 East Anapamu Street Santa Barbara, CA 93101	Santa Barbara, CA 93101 California Coastal Trail along the Gaviota Coast www.sbtrails.org	Ms. Janet Wolf, Chair <b>Santa Barbara County</b> <b>Board of Supervisors</b> 123 East Anapamu Street	123 East Anapamu Street Santa Barbara, CA 93101 California Coastal Trail agrite Gaviota Coastal Vivvvv.sbtrails.org	Gaviota Coastar Gaviota Coast www.sbtrails.org	Ms. Janet Wolf, Chair <b>Santa Barbara County Board of Supervisors</b> 123 East Anapamu Street Santa Barbara, CA 93101	Trai along the Gaviota Coast www.sbtrails.org
						· • •
۶.						

<ul> <li>I am concerned about the impacts of the Las Varas Ranch development on coastal trails and access. I respectfully request that the Board of Supervisors:</li> <li>Support your Planning Commission and ensure that the project Environmental Impact Report is revised to fully address project impacts</li> </ul>		Print Name Han with Community of Residence	Ol Hand			400	protect blufftop open space on Las Varas Ranch!	<ul> <li>Support the County's Coastal Plan that identifies Edwards Point as a Coastal Park.</li> </ul>	<ul> <li>Require dedication of an easement for a nearshore California Coastal Trail.</li> </ul>	<ul> <li>Protect historic informal public coastal access to Edwards Point.</li> </ul>	<ul> <li>Support your Planning Commission and ensure that the project Environmental Impact Report is revised to fully address project impacts.</li> </ul>	I am concerned about the impacts of the Las Varas. Ranch development on coastal trails and access. I respectfully request that the Board of Supervisors:	
Trail along the Gaviota Coast www.sbtrails.org			Santa Barbara, CA 93101	123 East Anapamu Street	Board of Supervisors	Santa Barbara County	Ms lanet Wolf Chair					Trail along the Gaviota Coast www.sbtrails.org	
e e e.g.	•					•		· •,					

<ul> <li>I an concerned about the impacts of the Las Varas Ranch development on coastal trails and access. I respectfully request that the Board of Supervisors:</li> <li>Support your Planning Commission and ensure that the project Environmental Impact Report is revised to fully address project Impacts.</li> <li>Protect historic informal public coastal access to Edwards Point.</li> <li>Support the Country's Coastal Plan that identifies Edwards Point as a Coastal Trail and protect blufftop open space on Las Varas Ranch!</li> <li>Ami L A Value Marco California Coastal Trail and protect blufftop open space on Las Varas Ranch!</li> <li>Supaure</li> <li>Marce Attamato</li> <li>Supaure</li> <li>Marce Attamato</li> <li>Supaure</li> <li>Marce Attamato</li> <li>Community of Residence</li> </ul>	<ul> <li>Iam concerned about the impacts of the Las Varas Ranch development on coastal trails and access. I respectfully request that the Board of Supervisors:</li> <li>Support your Planning Commission and ensure that the project Environmental Impact Report is revised to fully address project Impacts.</li> <li>Protect historic informal public coastal access to Edwards Point.</li> <li>Support the County's Coastal Plan that identifies Edwards Point as a Coastal Trail and protect blufftop open space on Las Varas Ranch!</li> <li>TAUVE TAU</li> <li>MAULY TAU</li> <li>Signature</li> <li>Signature</li> <li>Fignature</li> <li>Fignature</li> </ul>	<ul> <li>Dear Chair Wolf and Board Members.</li> <li>Iam concerned about the impacts of the Las Varas Ranch development on coastal trails and access. I respectfully request that the Board of Supervisors: Impact Report is revised to fully address project impacts.</li> <li>Protect historic informal public coastal access to Edwards Point.</li> <li>Require dedication of an easement for a nearshore California Coastal Trail.</li> <li>Support the County's Coastal Plan that identifies Edwards Point as a Coastal Park.</li> <li>Support the County's Coastal Plan that identifies Edwards Point as a Coastal Park.</li> <li>Support bufftop open space on Las Varas Ranch!</li> <li>Frontect bufftop open space on Las Varas Ranch!</li> <li>Signature</li> <li>Market Ward And And And And And And And And And An</li></ul>	I am concerned about the impacts of the Las Varas Ranch development on coastal trails and access. I respectfully request that the Board of Supervisors: Protect Report is revised to fully address project impacts. Protect historic informal public coastal access to Edwards Point. Support the County's Coastal Plan that identifies Edwards Point as a Coastal Trail and protect bufftop open space on Las Varas Ranch! HELITA Superview Marks of Supervision
Gaviota Coast www.sbtrails.org Ms. Janet Wolf, Chair Santa Barbara County 123 East Anapamu Street Santa Barbara, CA 93101	California Coastal Trail along the Gaviota Coast www.sbrails.org Ms. Janet Wolf, Chair Santa Barbara County Board of Supervisors 123 East Anapamu Street Santa Barbara, CA 93101	California Coastal Trail along the Gavieta Coasta www.sbtrails.org Ms. Janet Wolf, Chair Santa Barbara County Board of Supervisors 123 East Anapamu Street Santa Barbara, CA 93101	Trai along the Gaviota Coast www.sbrails.org Ms. Janet Wolf, Chair Santa Barbara County Board of Supervisors 123 Éast Anapamu Street Santa Barbara, CA 93101
<b>3</b> .			

		Board of Supervisors	Sing and
	=	Santa Barbara County	R
		Ms. Janet Wolf, Chair	protect blufftop open space on Las Varas Ranch!
			<ul> <li>Support the control of a sequire a nearshore California Coastal Trail and</li> </ul>
	<del></del>		<ul> <li>Require country's Coastal Plan that identifies Edwards Point as a Coastal Park.</li> </ul>
		,	<ul> <li>non-vise dedication of an easement for a nearshore California Coastal Trail.</li> </ul>
	· · ·		
	• • • •		<ul> <li>Support your Fidining Commission and project impacts.</li> </ul>
			trails and access in commission and ensure that the project Environmental
		www.souraits.org	am concerned about the impacts or the Board of Supervisors:
			- 1
· · · ·		Trail along the	Dear Chair Wolf and Board Members,
· · ·			
	• .		
			Print Name Community of Revidence
			HE WARDEN CR
			Signal Low Martine
		Santa Barbara CA 93101	AND NI AN MILL
		123 East Anapamu Street	
		Board of Supervisors	
•		Canta Parkara County	TELITA
		Me lanet Wolf Chair	היסרכב משווימה להבו שמכב מו רמש אמומי ואוירווי
			Please do everything possible to acquire a nearshore California Coastal Trail and noteer bluffron onen space on Las Varas Ranch1
	· · ·	-1	<ul> <li>Support the County's Coastal Plan that identifies Edwards Point as a Coastal Park.</li> </ul>
•			<ul> <li>Kequire dedication of an easement for a nearshore California Coastal Irail.</li> </ul>
			<ul> <li>Protect historic informal public coastal access to Edwards Point.</li> </ul>
· · ·			<ul> <li>support your reasoning commission and ensure triat the project environmental Impact Report is revised to fully address project impacts.</li> </ul>
		Constant of the second s	
•		Gaviota Coast www.sbtrails.org	I am concerned about the impacts of the Las Varas Ranch development on coastal trails and access. I respectfully request that the Board of Supervisors:
		Trail along the	


	Dear Chair Wolf and Board Members, A Way Taw Taw Tarais and cores of the Las Varas Ranch development on coastal trails and access. I respectfully request that the Board of Supervisors: <ul> <li>Protect historic informal public coastal access to Edwards Point.</li> <li>Require dedication of an easement for a nearshore California Coastal Trail.</li> <li>Support the County's Coastal Plan that identifies Edwards Point as a Coastal Plan.</li> <li>Please do everything possible to acquire a nearshore California Coastal Trail and project Duffrop open space on Las Varas Panch!</li> <li>Way M. L. D. Way J. J. S. B. B. J. D. S. B. B.</li></ul>	<ul> <li>Protect historic informal public coastal access to Edwards Point.</li> <li>Require dedication of an easement for a nearshore California Coastal Trail.</li> <li>Support the County's Coastal Plan that identifies Edwards Point as a Coastal Park.</li> <li>Please do everything possible to acquire a nearshore California Coastal Trail and protect blufftop open space on Las Varas Ranch!</li> <li>W THE PLGHT THAN For Some Same Same Same Same Same Same Same Sa</li></ul>	<ul> <li>trails and access. I respectfully request that the Board of Supervisors:</li> <li>Support your Planning Commission and ensure that the project Environmental Impact Report is revised to fully address project impacts.</li> </ul>	Signature Signature Maure Can Maio Print Name Community of Residence	<ul> <li>Require dedication of an easement for a nearshore California Coastal Trail.</li> <li>Support the County's Coastal Plan that identifies Edwards Point as a Coastal Park.</li> <li>Please do everything possible to acquire a <u>nearshore California Coastal Trail and protect blufftop open space on Las Varas Ranch!</u></li> <li>Wo the indication of Las Varas Ranch!</li> </ul>
	Supporting the Galifornia Coastal Trail along the Gavicra Coastal www.sbtrails.org Ms. Janet Wolf, Chair Santa Barbara County Board of Supervisors 123 East Anapamu Street Santa Barbara, CA 93101	Ms. Janet Wolf, Chair <b>Santa Barbara County</b> <b>Board of Supervisors</b> 123 East Anapamu Street Santa Barbara, CA 93101	www.sbtrails.org	123 East Anapamu Street Santa Barbara, CA 93101	Ms. Janet Wolf, Chair Santa Barbara County Board of Supervisors
•				•	
	• •				•



Impact Report is revised to fully address project impacts.  Protect historic informal public coastal access to Edwards Point.  Require dedication of an easement for a nearshore California Coastal Trail.  Support the County's Coastal Plan that identifies Edwards Point as a Coastal Park.  Please do everything possible to acquire a nearshore California Coastal Trail and protect blufftop open space on Las Varas Ranch!  Signatura  Markov Noble  Community Residence	<ul> <li>trails and access. I respectfully request that the Board of Supervisors:</li> <li>Support your Planning Commission and ensure that the project Environmental</li> </ul>	<ul> <li>Protect historic informal public coastal access to Edwards Point.</li> <li>Require dedication of an easement for a nearshore California Coastal Trail.</li> <li>Support the County's Coastal Plan that identifies Edwards Point as a Coastal Plant bufftop open space on Las Varas Ranch!</li> <li>Uosc b the beack s where</li> <li>E want beack s where</li> <li>Suphature</li> <li>Aticia: Carpents</li> <li>Furne</li> </ul>	<ul> <li>I am concerned about the impacts of the Las Varas Ranch development on coastal trails and access. I respectfully request that the Board of Supervisors:</li> <li>Support your Planning Commission and ensure that the project Environmental tracks project impacts.</li> </ul>	Kanna Bovessa Isla Vista Print Name Community of Residence	<ul> <li>Support the County's Coastal Plan that identifies Edwards Point as a Coastal Park.</li> <li>Please do everything possible to acquire a nearshore California Coastal Trail and protect blufftop open space on Las Varas Ranch!</li> <li>Give us the trail ! We Vit.</li> </ul>	<ul> <li>trails and access. I respectfully request that the Board of Supervisors:</li> <li>Support your Planning Commission and ensure that the project Environmental Impact Report is revised to fully address project impacts.</li> <li>Protect historic informal public coastal access to Edwards Point.</li> <li>Require dedication of an easement for a nearshore California Coastal Trail.</li> </ul>
Ms. Janet Wolf, Chair <b>Santa Barbara County</b> <b>Board of Supervisors</b> 123 East Anapamu Street Santa Barbara, CA 93101	Gaviora coast	Ms. Janet Wolf, Chair Santa Barbara County Board of Supervisors 123 East Anapamu Street Santa Barbara, CA 93101	Gaviota Coast Www.sbtrails.org	123 East Anapamu Street Santa Barbara, CA 93101	Ms. Janet Wolf, Chair Santa Barbara County	www.sbrails.org
			· · · · · · · · · · · · · · · · · · ·		· · · · · · · · · · · · · · · · · · ·	
			· ·			

Richerd. Beckett Please do everything possible to acquire a nearshore California Coastal Trail and protect blufftop open space on Las Varas Ranch! • Support your Planning Commission and ensure that the project Environmental Impact Report is revised to fully address project impacts. I am concerned about the impacts of the Las Varas Ranch development on coastal trails and access. I respectfully request that the Board of Supervisors: Protect historic informal public coastal access to Edwards Point. I am concerned about the impacts of the Las Varas Ranch development on coastal HOUN . Require dedication of an easement for a nearshore California Coastal Trail. Support the County's Coastal Plan that identifies Edwards Point as a Coastal Park. Dear Chair Wolf and Board Members, 1 Som the Residence н Т California Coastal Trail along the Gaviota Coast www.sbtrails.org Santa Barbara, CA 93101 **Board of Supervisors** Santa Barbara County Ms. Janet Wolf, Chair 123 East Anapamu Street Supporting the California Coastal Trail along the Gaviota Coast . ٠, 1 11 6 15 . . • · . ·

Contraction of Residence's	I come to this area to hipe and	<ul> <li>I am concerned about the impacts of the Las Varas Ranch development on coastal trails and access. I respectfully request that the Board of Supervisors:</li> <li>Support your Planning Commission and ensure that the project Environmental Impact Report is revised to fully address project impacts.</li> <li>Protect historic informal public coastal access to Edwards Point.</li> <li>Require dedication of an easement for a nearshore California Coastal Trail.</li> <li>Support the County's Coastal Plan that identifies Edwards Point as a Coastal Park.</li> <li>Please do everything possible to acquire a nearshore California Coastal Trail and protect blufftop open space on Las Varas Ranch!</li> </ul>	<ul> <li>Require dedication of an easement for a nearshore California Coastal Trail.</li> <li>Support the County's Coastal Plan that identifies Edwards Point as a Coastal Park.</li> <li>Please do everything possible to acquire a nearshore California Coastal Trail and protect blufftop open space on Las Varas Ranch!</li> <li>WAR KERF THE WART I STATE ART I STATE</li> <li>State Article Arti</li></ul>	<ul> <li>Dear Chair Wolf and Board Members,</li> <li>I am concerned about the impacts of the Las Varas Ranch development on coastal trails and access. I respectfully request that the Board of Supervisors:</li> <li>Support your Planning Commission and ensure that the project Environmental Impact Report is revised to fully address project impacts.</li> <li>Protect historic informal public coastal access to Edwards Point.</li> </ul>	Please do everything possible to acquire a nearshore California Coastal Itail and protect blufftop open space on Las Varas Ranch! We're visiting and ward visit even more if theire was a coastal trail their ward visit for the	<ul> <li>Support your Planning Commission and ensure that the project Environmental Impact Report is revised to fully address project impacts.</li> <li>Protect historic informal public coastal access to Edwards Point.</li> <li>Require dedication of an easement for a nearshore California Coastal Trail.</li> <li>Support the County's Coastal Plan that identifies Edwards Point as a Coastal Park.</li> </ul>
	Ms. Janet Wolf, Chair Santa Barbara County Board of Supervisors 123 East Anapamu Street Santa Barbara, CA 93101	Tail along the Gavicta Coast www.sbtrails.org	Ms. Janet Wolf, Chair <b>Santa Barbara County</b> <b>Board of Supervisors</b> 123 East Anapamu Street Santa Barbara, CA 93101	Supporting the California Coastal Trail along the Gaviota Coast www.sbtrails.org	Ms. Janet Wolf, Chair Santa Barbara County Board of Supervisors 123 East Anapamu Street Santa Barbara, CA 93101	COAST
		•••				1 1 1 1 1
	۰. ۲.					



California Coastal Trail along the Gawiota Coast www.sbtrails.org

,

Santa Barbara, CA 93101 **Board of Supervisors** Santa Barbara County Ms. Janet Wolf, Chair 123 East Anapamu Street


,

Gaviota Coast 0 TRAIL


1 + Hydry

· . '

•




Dear Chair Wolf and Board Members, I am concerned about the impacts of the Las Varas Ranch development on coastal trails and access. I respectfully request that the Board of Supervisors: Dear Chair Wolf and Board Members NES Support your Planning Commission and ensure that the project Environmental Impact Report is revised to fully address project impacts. 5 ease do everything possible to acquire a nearshore California Coastal Trail and otect blufftop open space on Las Varas Ranch! Support the County's Coastal Plan that identifies Edwards Point as a Coastal Park Require dedication of an easement for a nearshore California Coastal Trail Protect historic informal public coastal access to Edwards Point ) Avre A A an the exes Flore R Community of Residence Crobbe Supporting the California Coasta Trail along the Gaviota Coast Santa Barbara, CA 93101 **Board of Supervisors** Ms. Janet Wolf, Chair 123 East Anapamu Street Santa Barbara County



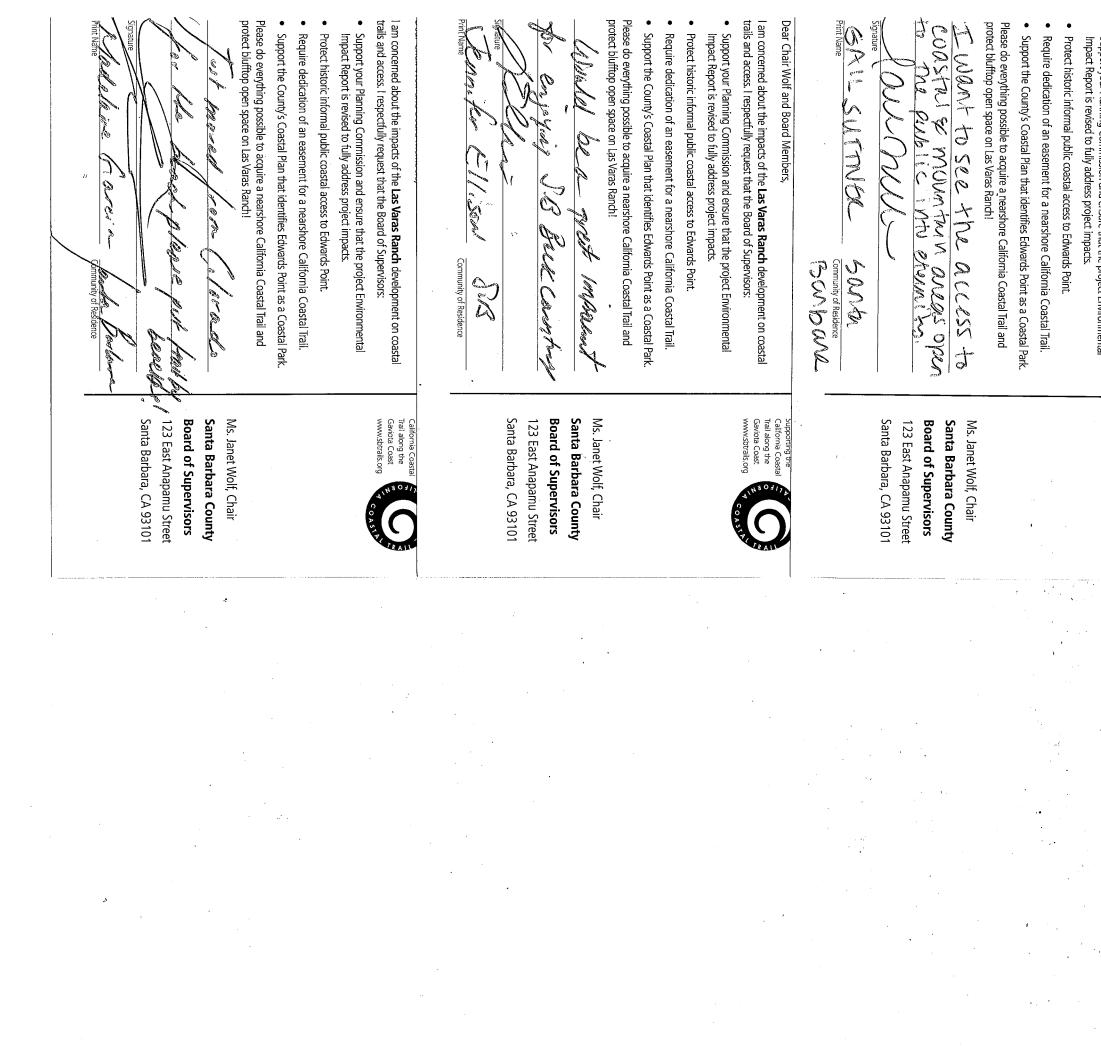
.

-

Dear Chair Wolf and Board Members, I am concerned about the impacts of the Las Varias Ranch development on coastal am concerned about the impacts of the Las Varias Ranch development on coastal www.saturils.org	Ann L. Hamilton Salta Davaa	How       How       123 East Anapamu Street         Santa Barbara, CA 93101       Santa Barbara, CA 93101	T Support Hur Marshare California Coastal Irali and protect blufftop open space on Las Varas Ranch! Ms. Janet Wolf, Chair Santa Barbara County	<ul> <li>Require dedication of an easement for a nearshore California Coastal Trail.</li> <li>Support the County's Coastal Plan that identifies Edwards Point as a Coastal Park.</li> </ul>	<ul> <li>Support your Planning Commission and ensure that the project Environmental Impact Report is revised to fully address project impacts.</li> <li>Protect historic informal public coastal access to Edwards Point</li> </ul>	Len concerned about the impacts of the Las Varas Ranch development on coastal trails and access. I respectfully request that the Board of Supervisors:
	,		· · · · · · · · · · · · · · · · · · ·			
1 + 1 f i			• • •			
	•					

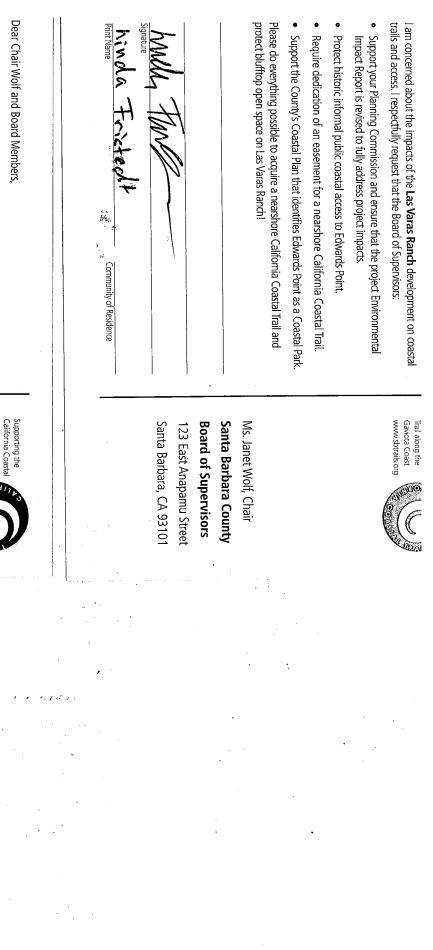


attracted me to this Marije Hogany Please do everything possible to acquire a nearshore California Coastal Trail and protect blufftop open space on Las Varas Ranch! I am concerned about the impacts of the Las Varas Ranch development on coastal trails and access. I respectfully request that the Board of Supervisors: 2 I am concerned about the impacts of the Las Varas Ranch development on coastal trails and access. I respectfully request that the Board of Supervisors: Vint Name Support the County's Coastal Plan that identifies Edwards Point as a Coastal Park. Require dedication of an easement for a nearshore California Coastal Trail Protect historic informal public coastal access to Edwards Point. Support your Planning Commission and ensure that the project Environmental Impact Report is revised to fully address project impacts. beach Higgin hikes areat are what Community of Reside Barbara California Coastal Trail along the Gaviota Coast www.sbtrails.org Santa Barbara, CA 93101 123 East Anapamu Street **Board of Supervisors** Santa Barbara County Ms. Janet Wolf, Chair



<ul> <li>I am concerned about the impacts of the Las Varas Ranch development on coastal trails and access. I respectfully request that the Board of Supervisors:</li> <li>Support your Planning Commission and ensure that the project Environmental</li> </ul>	Signature Sydnech, Lipstud Print Name Sunner Community of Residence	Provides me solice each i every time !	<ul> <li>Support the County's Coastal Plan that identifies Edwards Point as a Coastal Park.</li> <li>Please do everything possible to acquire a nearshore California Coastal Trail and protect blufftop open space on Las Varas Ranch!</li> </ul>	<ul> <li>Protect historic informal public coastal access to Edwards Point.</li> <li>Require dedication of an easement for a nearshore California Coastal Trail.</li> </ul>	<ul> <li>Support your Planning Commission and ensure that the project Environmental Impact Report is revised to fully address project impacts.</li> </ul>	I am concerned about the impacts of the Las Varas Ranch development on coastal trails and access. I respectfully request that the Board of Supervisors:	Dear Chair Wolt and Board Members,
Trail along the Gaviota Coast	Santa Barbara, CA 93 IVI	Santa Barbara County Board of Supervisors 123 East Anapamu Street	Ms. Janet Wolf, Chair			Trail along the Gaviota Coast www.sbtrails.org	Supporting the
				•			
* * *, <i>j</i> &					•	• . •	

grature way by the sidence	<ul> <li>I am concerned about the impacts of the Las Varas Ranch development on coastal trails and access. I respectfully request that the Board of Supervisors:</li> <li>Support your Planning Commission and ensure that the project Environmental Impact Report is revised to fully address project impacts.</li> <li>Protect historic informal public coastal access to Edwards Point.</li> <li>Require dedication of an easement for a nearshore California Coastal Trail.</li> <li>Support the County's Coastal Plan that identifies Edwards Point as a Coastal Park.</li> <li>Please do everything possible to acquire a nearshore California Coastal Trail and protect blufftop open space on Las Varas Ranch.</li> </ul>	<ul> <li>Protect historic informal public coastal access to Edwards Point.</li> <li>Require dedication of an easement for a nearshore California Coastal Trail.</li> <li>Support the County's Coastal Plan that identifies Edwards Point as a Coastal Park.</li> <li>Please do everything possible to acquire a nearshore California Coastal Trail and protect blufftop open space on Las Varas Ranch!</li> <li>The Environment Mas</li> <li>Anthonsic Value.</li> </ul>	Print Name Residence Community of Residence C	<ul> <li>Iam concerned about the impacts of the Las Varas Ranch development on coastal trails and access. I respectfully request that the Board of Supervisors:</li> <li>Support your Planning Commission and ensure that the project Environmental Impact Report is revised to fully address project impacts.</li> <li>Protect historic informal public coastal access to Edwards Point.</li> <li>Require dedication of an easement for a nearshore California Coastal Trail.</li> <li>Support the County's Coastal Plan that identifies Edwards Point as a Coastal Park.</li> <li>Please do everything possible to acquire a nearshore California Coastal Trail and protect blufftop open space on Las Varas Ranch!</li> </ul>
Santa Barbara County Board of Supervisors 123 East Anapamu Street Santa Barbara, CA 93101	Ms. Janet Wolf, Chair	Ms. Janet Wolf, Chair <b>Santa Barbara County</b> <b>Board of Supervisors</b> 123 East Anapamu Street Santa Barbara, CA 93101	COXXY	Trail along the Gaviota Coast www.sbtrails.org Ms. Janet Wolf, Chair Santa Barbara County Board of Supervisors 123 East Anapamu Street Santa Barbara, CA 93101
۵				



	Spratule Herris Stensson Community of Residence	<ul> <li>Protect historic informal public coastal access to Edwards Point.</li> <li>Require dedication of an easement for a nearshore California Coastal Trail.</li> <li>Support the County's Coastal Plan that identifies Edwards Point as a Coastal Park.</li> <li>Please do everything possible to acquire a nearshore California Coastal Trail and protect blufftop open space on Las Varas Ranch!</li> </ul>	<ul> <li>I am concerned about the impacts of the Las Varas Ranch development on coastal trails and access. I respectfully request that the Board of Supervisors:</li> <li>Support your Planning Commission and ensure that the project Environmental Impact Report is revised to fully address project impacts.</li> </ul>	Anor cas 4 to e 1 Signature	Please do everything possible to acquire a nearshore California Coastal Trail and protect blufftop open space on Las Varas Ranch!	<ul> <li>Tam concerned about the impacts of the Las varas kanch development on coastal trails and access. I respectfully request that the Board of Supervisors:</li> <li>Support your Planning Commission and ensure that the project Environmental Impact Report is revised to fully address project impacts.</li> <li>Protect historic informal public coastal access to Edwards Point.</li> <li>Require dedication of an easement for a nearshore California Coastal Trail.</li> <li>Support the County's Coastal Plan that identifies Edwards Point as a Coastal Park.</li> </ul>	Int Name Community of Residence	<ul> <li>Protect historic informal public coastal access to Edwards Point.</li> <li>Require dedication of an easement for a nearshore California Coastal Trail.</li> <li>Support the County's Coastal Plan that identifies Edwards Point as a Coastal Park.</li> <li>Please do everything possible to acquire a nearshore California Coastal Trail and protect blufftop open space on Las Varas Ranch!</li> </ul>	<ul> <li>I am concerned about the impacts of the Las Varas Ranch development on coastal trails and access. I respectfully request that the Board of Supervisors:</li> <li>Support your Planning Commission and ensure that the project Environmental Impact Report is revised to fully obtained project.</li> </ul>	Signature Signature Ta o Mc Burma Southa barbara Print Naple	<ul> <li>Require dedication of an easement for a nearshore California Coastal Trail.</li> <li>Support the County's Coastal Plan that identifies Edwards Point as a Coastal Park.</li> <li>Please do everything possible to acquire a nearshore California Coastal Trail and protect blufftop open space on Las Varas Ranch!</li> </ul>	<ul> <li>I am concerned about the impacts of the Las Varas Ranch development on coastal trails and access. I respectfully request that the Board of Supervisors:</li> <li>Support your Planning Commission and ensure that the project Environmental Impact Report is revised to fully address project impacts.</li> <li>Protect historic informal public coastal access to Edwards Point.</li> </ul>
1.0	Santa Barbara County Board of Supervisors 123 East Anapamu Street Santa Barbara, CA 93101	Ms. Janet Wolf, Chair	Trail along the Gaviota Coast www.sbtrails.org	123 East Anapamu Street Santa Barbara, CA 93101	Ms. Janet Wolf, Chair Santa Barbara County Board of Supervisors	Gaviota Coast www.sbtrails.org	<b>Board of Supervisors</b> 123 East Anapamu Street Santa Barbara, CA 93101	, Ms. Janet Wolf, Chair <b>Santa Barbara County</b>	California Coastal Trail along the Gavora Coast www.sbtrails.org	Santa Barbara County Board of Supervisors 123 East Anapamu Street Santa Barbara, CA 93101	Ms. Janet Wolf, Chair	Trail along the Gaviora Coast www.sbtrails.org
	2					. L			, , , , , , , , , , , , , , , , , , ,	· · · · · · · · · · · · · · · · · · ·		· .
								••		·		
	. د											

<ul> <li>I am concerned about the impacts of the Las Varas Ranch development on coastal trails and access. I respectfully request that the Board of Supervisors;</li> <li>Support your Planning Commission and accurs that the project for interview.</li> </ul>		Print Naple MC BUTML Sounday Barbara	Jojo nel unic		Please do everything possible to acquire a nearshore California Coastal Trail and protect blufftop open space on Las Varas Ranch!	<ul> <li>Support the County's Coastal Plan that identifies Edwards Point as a Coastal Park.</li> </ul>	<ul> <li>Protect instoric informal public coastal access to Edwards Point.</li> <li>Require dedication of an easement for a nearshore California Coastal Trail.</li> </ul>	<ul> <li>Support your Planning Commission and ensure that the project Environmental Impact Report is revised to fully address project impacts.</li> </ul>	I am concerned about the impacts of the Las Varas Ranch development on coastal trails and access. I respectfully request that the Board of Supervisors:
California Coastal Trail along the Gaviota Coast www.sbtrails.org			123 East Anapamu Street Santa Barbara, CA 93101	Board of Supervisors	Mc Innot Wolf Chair				Gaviota Coast www.sbtrails.org
	· · · · ·								
· · · · ; ; č	2 3  K								
									•

	<ul> <li>I an concerned about the impacts of the Las Varas Ranch development on coastal trails and access. I respectfully request that the Board of Supervisors:</li> <li>Support your Planning Commission and ensure that the project Environmental Impact Report is revised to fully address project impacts.</li> <li>Protect historic informal public coastal access to Edwards Point.</li> <li>Require dedication of an easement for a nearshore California Coastal Trail.</li> <li>Support the County's Coastal Plan that identifies Edwards Point as a Coastal Trail and protect blufftop open space on Las Varas Ranch!</li> <li>Plan. to be walking the (CT thru to point the county to be walking the CT thru to point the county to be walking the CT thru to point the county to be walking the CT thru to point the county to be walking the CT thru to point the county to be walking the CT thru to point the county to be walking the county the county to be count</li></ul>	<ul> <li>Trails and access. I respectfully request that the Board of Supervisors:</li> <li>Support your Planning Commission and ensure that the project Environmental Impact Report is revised to fully address project impacts.</li> <li>Protect historic informal public coastal access to Edwards Point.</li> <li>Require dedication of an easement for a nearshore California Coastal Trail.</li> <li>Support the County's Coastal Plan that identifies Edwards Point as a Coastal Park.</li> <li>Please do everything possible to acquire a nearshore California Coastal Trail and protect blufftop open space on Las Varas Ranch!</li> <li>Gard Maler Maler And SB 73705</li> <li>Suparue</li> <li>Suparue</li> <li>Frankme</li> <li>Frankme</li> </ul>	<ul> <li>Protect historic informal public coastal access to Edwards Point.</li> <li>Require dedication of an easement for a nearshore California Coastal Trail.</li> <li>Support the County's Coastal Plan that identifies Edwards Point as a Coastal Park.</li> <li>Please do everything possible to acquire a nearshore California Coastal Park.</li> <li>Please do everything possible to acquire a nearshore California Coastal Trail and protect blufftop open space on Las Varas Ranch!</li> <li>Soma County County County County Coastal Trail and protect bluffue open space on Las Varas Ranch!</li> <li>Soma County Count</li></ul>
	Trail along the Gavicta Coast www.sbtrails.org Ms. Janet Wolf, Chair Santa Barbara County Board of Supervisors 123 East Anapamu Street Santa Barbara, CA 93101	Ms. Janet Wolf, Chair Santa Barbara County Board of Supervisors 123 East Anapamu Street Santa Barbara, CA 93101	Ms. Janet Wolf, Chair <b>Santa Barbara County</b> <b>Board of Supervisors</b> 123 East Anapamu Street Santa Barbara, CA 93101
	ي		
۵.			

coast -٠ I am concerned about the impacts of the Las Varas Ranch development on coastal trails and access. I respectfully request that the Board of Supervisors: Please Please do everything possible to acquire a nearshore California Coastal Trail and protect blufftop open space on Las Varas Ranch! I am concerned about the impacts of the Las Varas Ranch development on coastal trails and access. I respectfully request that the Board of Supervisors:
Support your Planning Commission and ensure that the project Environmental Impact Report is revised to fully address project impacts. Support your Planning Commission and ensure that the project Environmental Impact Report is revised to fully address project impacts. Support the County's Coastal Plan that identifies Edwards Point as a Coastal Park. Require dedication of an easement for a nearshore California Coastal Trail. Protect historic informal public coastal access to Edwards Point. redd eth Part 4 prol N0+ the trail on the 3 Community of Residence on the •10 California Coas Trail along the Gaviota Coast www.sbtrails.or Santa Barbara, CA 93101 **Board of Supervisors** Santa Barbara County Ms. Janet Wolf, Chair Trail along the Gaviota Coast www.sbtrails.org 123 East Anapamu Street 1 1 1.1220

• •

٠	٠
Require dedication of an easement for a nearshore California Coastal	Protect historic informal public coastal access to Edwards Point.

Please do everything possible to acquire a nearshore California Coastal Trail and protect blufftop open space on Las Varas Ranch! Support the County's Coastal Plan that identifies Edwards Point as a Coastal Park. I Trail.

,

., ·



123 East Anapamu Street Santa Barbara, CA 93101 Santa Barbara County Ms. Janet Wolf, Chair **Board of Supervisors** 




Support your Planning Commission and ensure that the project Environmental Impact Report is revised to fully address project impacts.

٠

- Protect historic informal public coastal access to Edwards Point.
- Require dedication of an easement for a nearshore California Coastal Trail.
- Support the County's Coastal Plan that identifies Edwards Point as a Coastal Park.

Please do everything possible to acquire a nearshore California Coastal Trail and protect blufftop open space on Las Varas Ranch!



trails and access. I respectfully request that the Board of Supervisors:

- ٠ Support your Planning Commission and ensure that the project Environmental Impact Report is revised to fully address project impacts.
- Protect historic informal public coastal access to Edwards Point.
- Require dedication of an easement for a nearshore California Coastal Trail.
- Support the County's Coastal Plan that identifies Edwards Point as a Coastal Park.
- Please do everything possible to acquire a nearshore California Coastal Trail and protect blufftop open space on Las Varas Ranch!

MANAS ISAPS The All F

Community of Residence

Santa Barbara, CA 93101 123 East Anapamu Street **Board of Supervisors** Santa Barbara County Ms. Janet Wolf, Chair Trail along the Gaviota Coast www.sbtrails.org

123 East Anapamu Street Santa Barbara, CA 93101 Santa Barbara County Board of Supervisors Ms. Janet Wolf, Chair

COASIE

\$

ð

• • •		<ul> <li>Support your Planning Commission and ensure that the project Environmental Impact Report is revised to fully address project impacts.</li> </ul>
. <b>1</b>	Gaviota Coast	trails and access. I respectfully request that the Board of Supervisors:
	·	Print Name Community of Residence
	123 East Anapamu Street Santa Barbara, CA 93101	
	Board of Supervisors	
	Ms. Janet Wolf, Chair	
		Please do everything possible to acquire a nearshore California Coastal Trail and protect blufftop open space on Las Varas Ranch!
		<ul> <li>Support the County's Coastal Plan that identifies Edwards Point as a Coastal Park.</li> </ul>
		<ul> <li>Require dedication of an easement for a nearshore California Coastal Trail.</li> </ul>
		<ul> <li>Protect historic informal public coastal access to Edwards Point.</li> </ul>
•		<ul> <li>Support your Planning Commission and ensure that the project Environmental Impact Report is revised to fully address project impacts.</li> </ul>
	Gaviota Coast	I am concerned about the impacts of the Las Varas Ranch development on coastal trails and access. I respectfully request that the Board of Supervisors:

	Sarah Tannenberdy San 44	Simer Summer turn		<ul> <li>Require dedication of an easement for a nearshore California Coastal Trail.</li> <li>Support the County's Coastal Plan that identifies Edwards Point as a Coastal Park.</li> <li>Please do everything possible to acquire a nearshore California Coastal Trail and protect blufftop open space on Las Varas Ranch!</li> </ul>	<ul> <li>Support your Planning Commission and ensure that the project Environmental Impact Report is revised to fully address project impacts.</li> <li>Protect historic informal public coastal access to Edwards Point.</li> </ul>	I am concerned about the impacts of the Las Varas Ranch development on coastal trails and access. I respectfully request that the Board of Supervisors:	Print Name CLUILLIANS 5B	Signature Clilleans		protect blufftop open space on Las Varas Ranch!	<ul> <li>Require dedication of an easement for a nearshore California Coastal Trail.</li> <li>Support the County's Coastal Plan that identifies Edwards Point as a Coastal Park.</li> </ul>	<ul> <li>Support your Planning Commission and ensure that the project Environmental Impact Report is revised to fully address project impacts.</li> <li>Protect historic informal public coastal access to Edwards Point.</li> </ul>	I am concerned about the impacts of the Las Varas Ranch development on coastal trails and access. I respectfully request that the Board of Supervisors:	Print Name MUSICS / 10/00/1 Str. 1777 MUSICS / 10/00/1 Str. 17777	Soluce How HANGA HANGA 03/15	FLECHA	Please do everything possible to acquire a nearshore California Coastal Trail and protect blufftop open space on Las Varas Ranch!	<ul> <li>Require dedication of an easement for a nearshore California Coastal Trail.</li> <li>Support the County's Coastal Plan that identifies Edwards Point as a Coastal Park.</li> </ul>	<ul> <li>Support your Planning Commission and ensure that the project Environmental Impact Report is revised to fully address project impacts.</li> <li>Protect historic informal public coastal access to Edwards Point.</li> </ul>	T am concerned about the impacts of the Las Varas Ranch development on coastal trails and access. I respectfully request that the Board of Supervisors:	Print Name Suzana Beaucharmy SB	Simplus D. Beaucherg		<ul> <li>Require dedication of an easement for a nearshore California Coastal Trail.</li> <li>Support the County's Coastal Plan that identifies Edwards Point as a Coastal Park.</li> <li>Please do everything possible to acquire a nearshore California Coastal Trail and protect blufftop open space on Las Varas Ranch!</li> </ul>	<ul> <li>Support your Planning Commission and ensure that the project Environmental Impact Report is revised to fully address project impacts.</li> <li>Protect historic informal public coastal access to Edwards Point.</li> </ul>	trails and access. I respectfully request that the Board of Supervisors:
		123 East Anapamu Street Santa Barbara, CA 93101	Ms. Janet Wolf, Chair Santa Barbara County Board of Supervisors			Tail along the Gaviota Coast www.sbtrails.org		Santa Barbara, CA 93101	Santa Barbara County Board of Supervisors	Ms. Janet Wolf, Chair		6015	Gaviota Coast	· · ·	- 123 East Anapamu Street Santa Barbara, CA 93101	Santa Barbara County Board of Supervisors	- Ms. Janet Wolf, Chair		COVER	Iran along the Gavieta Coast		123 East Anapamu Street Santa Barbara, CA 93101	Ms. Janet Wolf, Chair Santa Barbara County Board of Supervisors		Constant	Gaviota Loast
•		*						· · ·			· · ·							· · · · · · · · · · · · · · · · · · ·		· · · · · · · · · · · · · · · · · · ·	,		· · ·			
					•		• •													· · · · · · · · · · · · · · · · · · ·			•			
•	» . ,					•					•	. *				•	<b>,</b>		•	· · · · ·			•			

Signature JUDDEN GRIMSCEY SAME BARBAR		<ul> <li>Protect historic informal public coastal access to Edwards Point.</li> <li>Require dedication of an easement for a nearshore California Coastal Trail.</li> <li>Support the County's Coastal Plan that identifies Edwards Point as a Coastal Park.</li> <li>Please do everything possible to acquire a nearshore California Coastal Trail and protect blufftop open space on Las Varas Ranch!</li> </ul>	<ul> <li>am concerned about the impacts of the Las Varas Ranch development on coastal trails and access. I respectfully request that the Board of Supervisors:</li> <li>Support your Planning Commission and ensure that the project Environmental Impact Report is revised to fully address project impacts.</li> </ul>	Signafune Signafune MUL VICOS SPUTA Print Name Print Name	<ul> <li>Require dedication of an easement for a nearshore California Coastal Trail.</li> <li>Support the County's Coastal Plan that identifies Edwards Point as a Coastal Park.</li> <li>Please do everything possible to acquire a nearshore California Coastal Trail and protect blufftop open space on Las Varas Ranch!</li> </ul>	<ul> <li>I am concerned about the impacts of the Las Varas Ranch development on coastal trails and access. I respectfully request that the Board of Supervisors:</li> <li>Support your Planning Commission and ensure that the project Environmental Impact Report is revised to fully address project impacts.</li> <li>Protect historic informal public coastal access to Edwards Point.</li> </ul>	Signature Signature Print Name Print Name Print Name Community of Residence	<ul> <li>Support the County's Coastal Plan that identifies Edwards Point as a Coastal Park.</li> <li>Please do everything possible to acquire a nearshore California Coastal Trail and protect blufftop open space on Las Varas Ranch!</li> </ul>	bout the impacts of the Las Varas Ranch development on c I respectfully request that the Board of Supervisors: Planning Commission and ensure that the project Environmer t is revised to fully address project impacts. c informal public coastal access to Edwards Point. c informal public coastal access to Edwards Point.	Signature	Please do everything possible to acquire a nearshore California Coastal Trail and protect blufftop open space on Las Varas Ranch!
 	Santa Barbara County Board of Supervisors 123 East Anapamu Street Santa Barbara, CA 93101	Ms. Janet Wolf, Chair	Gaviota Coast www.sbtralls.org	Santa Barbara, CA 93101	Ms. Janet Wolf, Chair Santa Barbara County Board of Supervisors 173 Fast Ananamu Street	Gaviota Coast vww.sbtrails.org	<b>Board of Supervisors</b> 123 East Anapamu Street Santa Barbara, CA 93101	, Ms. Janet Wolf, Chair <b>Santa Barbara County</b>	Trail ang the Gavida Coast www.sbtrails.org	Santa Barbara, CA 93101	Ms. Janet Wolf, Chair <b>Santa Barbara County Board of Supervisors</b> 123 East Anapamu Street
	<b></b> *	<u> </u>				· · · · · · · · · · · · · · · · · · ·				· · · · · · · · · · · · · · · · · · ·	
۰. ۰.								· · · · · · · · · · · · · · · · · · ·	•		

<ul> <li>trails and access. I respectfully request that the Board of Supervisors:</li> <li>Support your Planning Commission and ensure that the project Environmental Impact Report is revised to fully address project impacts.</li> <li>Protect historic informal public coastal access to Edwards Point.</li> <li>Require dedication of an easement for a nearshore California Coastal Trail.</li> </ul>	Signature	<ul> <li>Support your Planning Commission and ensure that the project Environmental Impact Report is revised to fully address project impacts.</li> <li>Protect historic informal public coastal access to Edwards Point.</li> <li>Require dedication of an easement for a nearshore California Coastal Trail.</li> <li>Support the County's Coastal Plan that identifies Edwards Point as a Coastal Park. Please do everything possible to acquire a nearshore California Coastal Trail and protect blufftop open space on Las Varas Ranch!</li> </ul>	I am concerned about the impacts of the Las Varas Ranch development on coastal trails and access. I respectfully request that the Board of Supervisors:
Gaviota Coast : www.sbtrails.org	≅ \ <b>\</b> . ū	Ms. Janet Wolf, Chair Santa Barbara County Board of Supervisors 123 East Anapamu Street	California Coastal Trail along the Gaviota Coast www.stbrails.org
	······································		
•			

<ul> <li>Kequire dedication of an easement for a nearshore California Coastal Irail.</li> <li>Support the County's Coastal Plan that identifies Edwards Point as a Coastal Park.</li> </ul>

protect blufftop open space on Las Varas Ranch!

Ms. Janet Wolf, Chair<sup>\*</sup> Santa Barbara County Board of Supervisors 123 East Anapamu Street Santa Barbara, CA 93101

. .

 Support your Planning Commission and ensure that the project Environmental Impact Report is revised to fully address project impacts. Joukson Print Name

Mitchell

UCSB Community of Residence

- Protect historic informal public coastal access to Edwards Point.
- Require dedication of an easement for a nearshore California Coastal Trail.

 Support the County's Coastal Plan that identifies Edwards Point as a Coastal Park.
 Please do everything possible to acquire a nearshore California Coastal Trail and protect blufftop open space on Las Varas Ranch!

8 XNIL huus 9312 228 M Community of Residence

Ms. Janet Wolf, Chair Santa Barbara County Board of Supervisors 123 East Anapamu Street Santa Barbara, CA 93101

ans and access, respectivity request that the project Environmental Support your Planning Commission and ensure that the project Environmental Impact Report is revised to fully address project impacts.

٠

- Protect historic informal public coastal access to Edwards Point.
- Require dedication of an easement for a nearshore California Coastal Trail.
- Support the County's Coastal Plan that identifies Edwards Point as a Coastal Park.
- Please do everything possible to acquire a nearshore California Coastal Trail and protect blufftop open space on Las Varas Ranch!

Anna Nico Inna 5 Community of Residence G

Ms. Janet Wolf, Chair Santa Barbara County Board of Supervisors 123 East Anapamu Street Santa Barbara, CA 93101

3

<ul> <li>Support your Planning Commission and ensure that the project Environmental Impact Report is revised to fully address project impacts.</li> <li>Protect historic informal public coastal access to Edwards Point.</li> </ul>	Print Name WKARACHA WORRUS Community of Residence		<ul> <li>Support the County's Coastal Plan that identifies Edwards Point as a Coastal Park.</li> <li>Please do everything possible to acquire a nearshore California Coastal Trail and protect blufftop open space on Las Varas Ranch!</li> </ul>	<ul> <li>and access. I respectfully request that the Board of Supervisors:</li> <li>Support your Planning Commission and ensure that the project Environmental Impact Report is revised to fully address project impacts.</li> <li>Protect historic informal public coastal access to Edwards Point.</li> <li>Require dedication of an easement for a nearshore California Coastal Trail.</li> </ul>
COASIS	- - 	Santa Barbara County Board of Supervisors 123 East Anapamu Street Santa Barbara, CA 93101	Ms. Janet Wolf, Chair	Gaviota Coast www.sbtrails.org
· · · · · .				
•				
	<b>,</b> '			
1 2 1.95000				
				•
				•
,				
		:		

	٠	٠
	Support th	Require d
•	ne County's	edication of
	Support the County's Coastal Plan that identifies Edwards Point as a Coastal Park.	<ul> <li>Require dedication of an easement for a nearshore California Coastal Trail.</li> </ul>
	an that ide	nent for a
-	ntifies E	nearsh
) ;	dwards	ore Cali
)	Point a	ornia (
1	is a Co	Coasta
	vastal Park	il Trail.

Please do everything possible to acquire a nearshore Ca protect blufftop open space on Las Varas Ranch! Trail and

great idea -Coustal trai

Santa Barbara County Ms. Janet Wolf, Chair

Santa Barbara, CA 93101 123 East Anapamu Street **Board of Supervisors** 

Bistine Community of Residence

Dear Chair Wolf and Board Members,

I am concerned about the impacts of the Las Varas Ranch development on coastal trails and access. I respectfully request that the Board of Supervisors:

- Support your Planning Commission and ensure that the project Environmental Impact Report is revised to fully address project impacts.
- Protect historic informal public coastal access to Edwards Point.
- Require dedication of an easement for a nearshore California Coastal Trail.
- Support the County's Coastal Plan that identifies Edwards Point as a Coastal Park.

Please do everything possible to acquire a nearshore California Coastal Trail and protect blufftop open space on Las Varas Ranch!

B ď ) 24 Z  $\odot$ 

I am concerned about the impacts of the Las Varas Ranch development on coastal trails and access. I respectfully request that the Board of Supervisors:

- Support your Planning Commission and ensure that the project Environmental Impact Report is revised to fully address project impacts.
- Protect historic informal public coastal access to Edwards Point.
- Require dedication of an easement for a nearshore California Coastal Irail.
- Support the County's Coastal Plan that identifies Edwards Point as a Coastal Park.
- Please do everything possible to acquire a nearshore California Coastal Trail and protect blufftop open space on Las Varas Ranch!

L S S Empor Schinker Berkerrow



Ms. Janet Wolf, Chair Santa Barbara, CA 93101 **Board of Supervisors** Santa Barbara County 123 East Anapamu Street



**Board of Supervisors** Santa Barbara County Ms. Janet Wolf, Chair Santa Barbara, CA 93101 123 East Anapamu Street

Please do everything possible to acquire a nearshore California Coastal Trail and protect blufftop open space on tas Varas Rapch! I am concerned about the impacts of the Las Varas Ranch development on coastal trails and access. I respectfully request that the Board of Supervisors: Protect historic informal public coastal access to Edwards Point. Support the County's Coastal Plan that identifies Edwards Point as a Coastal Park Require dedication of an easement for a nearshore California Coastal Trail ٠ tect blufftop ope Support your Planning Commission and ensure that the project Environmental Impact Report is revised to fully address project impacts. × Support your Planning Commission and ensure that the project Environmental Impact Report is revised to fully address project impacts. Protect historic informal public coastal access to Edwards Point. it Co 2 ar Mub, Oly UND Z Santa Barbara, CA 93101 123 East-Anapamu Street **Board of Supervisors** Santa Barbara County Ms. Janet Wolf, Chair Trail along the Gaviota Coast www.sbtrails.org

٠		
Protect historic informal public coastal access to Edwards Point.	Impact Report is revised to fully address project impacts.	<ul> <li>support your framinity commission and ensure that the project environmental</li> </ul>

- Require dedication of an easement for a nearshore California Coastal Trail.
- Please do everything possible to acquire a nearshore California Coastal Trail and protect blufftop open space on Las Varas Ranch! Support the County's Coastal Plan that identifies Edwards Point as a Coastal Park.

Rellin Int Name Foitier 2 miles Tity of L 8

**Board of Supervisors** Santa Barbara, CA 93101 123 East Anapamu Street

Santa Barbara County Ms. Janet Wolf, Chair

I am concerned about the impacts of the Las Varas Ranch development on coastal trails and access. I respectfully request that the Board of Supervisors:

- Support your Planning Commission and ensure that the project Environmental Impact Report is revised to fully address project impacts.
- Protect historic informal public coastal access to Edwards Point.
- Require dedication of an easement for a nearshore California Coastal Trail.
- Support the County's Coastal Plan that identifies Edwards Point as a Coastal Park.
- Please do everything possible to acquire a nearshore California Coastal Trail and protect blufftop open space on Las Varas Ranch!

WILL IAM PALMISANO 1 mann S. B.

Support your Planning Commission and ensure that the project Environmental Impact Report is revised to fully address project impacts. בשר תומנ תוכי ששמ

- Protect historic informal public coastal access to Edwards Point.
- Require dedication of an easement for a nearshore California Coastal Trail.
- Please do everything possible to acquire a nearshore California Coastal Trail and protect blufftop open space on Las Varas Ranch! Support the County's Coastal Plan that identifies Edwards Point as a Coastal Park

5 1000 Cycling rear z Layr

Jenik Bail Son the Balanta Community of Residence

Ms. Janet Wolf, Chair Santa Barbara, CA 93101 **Board of Supervisors** Santa Barbara County 123 East Anapamu Street



Santa Barbara, CA 93101 **Board of Supervisors** Santa Barbara County 123 East Anapamu Street Ms. Janet Wolf, Chair

COASI

I am concerned about the impacts of the Las Varas Ranch development on coastal trails and access. I respectfully request that the Board of Supervisors: Please do everything possible to acquire a nearshore California Coastal Trail and protect blufftop open space on Las Varas Ranch! I am concerned about the impacts of the Las Varas Ranch development on coastal trails and access. I respectfully request that the Board of Supervisors: Support your Planning Commission and ensure that the project Environmental Impact Report is revised to fully address project impacts. Support the County's Coastal Plan that identifies Edwards Point as a Coastal Park. Protect historic informal public coastal access to Edwards Point. Require dedication of an easement for a nearshore California Coastal Trail. FION Curle that : Santa Barbara Community of Residence California Coasta Trail along the Gaviota Coast www.sbtrails.org Santa Barbara, CA 93101 123 East Anapamu Street **Board of Supervisors** Santa Barbara County Ms. Janet Wolf, Chair

Protect Journay open space on Las Varias Ranch!	<ul> <li>I am concerned about the impacts of the Las Varas Ranch development on coastal trails and access. I respectfully request that the Board of Supervisors:</li> <li>Support your Planning Commission and ensure that the project Environmental Impact Report is revised to fully address project impacts.</li> <li>Protect historic informal public coastal access to Edwards Point.</li> <li>Require dedication of an easement for a nearshore California Coastal Trail.</li> <li>Support the County's Coastal Plan that identifies Edwards. Point as a Coastal Plan that identifies Edwards.</li> </ul>	Signature Thomas Cravero Sada Barbare Print Name & community of Residence	<ul> <li>Require dedication of an easement for a nearshore California Coastal Trail.</li> <li>Support the County's Coastal Plan that identifies Edwards Point as a Coastal Park.</li> <li>Please do everything possible to acquire a nearshore California Coastal Trail and protect blufftop open space on Las Varas Ranch!</li> </ul>	<ul> <li>trails and access. I respectfully request that the Board of Supervisors:</li> <li>Support your Planning Commission and ensure that the project Environmental Impact Report is revised to fully address project impacts.</li> <li>Protect historic informal public coastal access to Edwards Point.</li> </ul>	Michael Emblary Community of Residence	Signature Michael March	<ul> <li>Protect historic informal public coastal access to Edwards Point.</li> <li>Require dedication of an easement for a nearshore California Coastal Trail.</li> <li>Support the County's Coastal Plan that identifies Edwards Point as a Coastal Park.</li> <li>Please do everything possible to acquire a nearshore California Coastal Trail and protect blufftop open space on Las Varas Ranch!</li> </ul>
Ms. Janet Wolf, Chair Santa Barbara County Board of Supervisors 123 East Anapamu Street Santa Barbara, CA 93101	California Coastal Trail along the Gavieta Coast www.sbtrails.org	123 East Anapamu Street Santa Barbara, CA 93101	Ms. Janet Wolf, Chair Santa Barbara County Board of Supervisors	www.sbtrails.org	. 1	Santa Barbara County Board of Supervisors 123 East Anapamu Street Santa Barbara, CA 93101	Ms. Janet Wolf, Chair

**>** 

<ul> <li>Support your Planning Commission and ensure that the project Environmental Impact Report is revised to fully address project impacts.</li> </ul>	uaits and access. Trespectiuily request that the Board of Supervisors:		Print Name Community of Residence	Scrature S. Sarbara, CA 93105	3043 Henrisa RA.	Kill Gielow	Please do everything possible to acquire a nearshore California Coastal Trail and protect blufftop open space on Las Varas Ranch!	<ul> <li>Support the County's Coastal Plan that identifies Edwards Point as a Coastal Park.</li> </ul>	<ul> <li>Require dedication of an easement for a nearshore California Coastal Trail.</li> </ul>	<ul> <li>Protect historic informal public coastal access to Edwards Point.</li> </ul>	<ul> <li>Support your Planning Commission and ensure that the project Environmental Impact Report is revised to fully address project impacts.</li> </ul>	I am concerned about the impacts of the Las Varas Ranch development on coastal trails and access. I respectfully request that the Board of Supervisors:	Dear Chair woil and board Mellibers,
	www.sbtrails.org			 Santa Barbara, CA 93101	Board of Supervisors 123 East Anapamu Street	Santa Barbara County						Trail along the Gavieta Coast www.sbtrails.org	California Coastal
									ĩ				
۰ ،							Ţ				•		
		•				:			•				

•	Require dedication of an easement for a nearshore California Coastal Trail.	
•	de	į
•	dicatic	
•	Ĕ	2
	of an	100
-	easeme	
	ent f	200
	9	ę
	Ĵ	8
1	earsh	2
	ore (	CAACI
	alifo	8
	vrnia	
	Coas	
	stal	
	Trail.	

Support the County's Coastal Plan that identifies Edwards Point as a Coastal Park.

.

Please do everything possible to acquire a nearshore California Coastal Trail and protect blufftop open space on Las Varas Ranch! 2 ow tin M Ju GINN OF.

Ch Vi 5 M YONT 5 Community of Resi

am concerned about the impacts of the Las Varas Ranch development on coastal trails and access. I respectfully request that the Board of Supervisors:

- Support your Planning Commission and ensure that the project Environmental Impact Report is revised to fully address project impacts.
- Protect historic informal public coastal access to Edwards Point.
- Require dedication of an easement for a nearshore California Coastal Trail.

Support the County's Coastal Plan that identifies Edwards Point as a Coastal Park.

Please do everything possible to acquire a nearshore California Coastal Trail and protect blufftop open space on Las Varas Ranch!

2 msta MULVEN С ormant. Access S. Linksen Inc 50 20 0 Commun . P Community of Resid 20 Z Som 6 indi SUC

. Support your Planning Commission and ensure that the project Environmental Impact Report is revised to fully address project impacts.

- ٠ Protect historic informal public coastal access to Edwards Point.
- Require dedication of an easement for a nearshore California Coastal Trail.
- Support the County's Coastal Plan that identifies Edwards Point as a Coastal Park.

Please do everything possible to acquire a nearshore California Coastal Trail and protect blufftop open space on Las Varas Ranch!

E lease 0 615 .

unity of Residence

Santa Barbara, CA 93101 123 East Anapamu Street **Board of Supervisors** Santa Barbara County Ms. Janet Wolf, Chair



Santa Barbara, CA 93101 **Board of Supervisors** Santa Barbara County Ms. Janet Wolf, Chair 123 East Anapamu Street



Santa Barbara, CA 93101 123 East Anapamu Street

2


<ul> <li>Support your Planning Commission and ensure that the project Environmental Impact Report is revised to fully address project impacts.</li> <li>Protect historic information with a second project in the second point.</li> </ul>	Print Name Community of Residence	Signature	Mar Print		入 , ,	TWALL TITLE AL	Anthon in	Please do everything possible to acquire a nearshore California Coastal Trail and protect blufftop open space on Las Varas Ranch! /	<ul> <li>Support the County's Coastal Plan that identifies Edwards Point as a Coastal Park.</li> </ul>	<ul> <li>Require dedication of an easement for a nearshore California Coastal Trail.</li> </ul>	<ul> <li>Protect historic informal public coastal access to Edwards Point.</li> </ul>	<ul> <li>Support your Planning Commission and ensure that the project Environmental Impact Report is revised to fully address project impacts.</li> </ul>	rails and access. I respectivity request that the board of supervisors:	I am concerned about the impacts of the Las Varas Ranch development on coastal	Dear Chair Wolf and Board Members,
			Santa	123 Ea	Board	Santa	Ms. Jai						www.sbt	Trail alon; Gaviota (	oupporui California

ing uie a Coastal ig the Coast Coast



Barbara, CA 93101 ast Anapamu Street l of Supervisors net Wolf, Chair **Barbara County** 

Print Na Please do everything possible to acquire a nearshore California Coastal Trail and protect blufftop open space on Las Varas Ranch! Please do everything possible to acquire a nearshore California Coastal Trail and protect blufftop open space on Las Varas Ranch! I am concerned about the impacts of the Las Varas Ranch development on coastal trails and access. I respectfully request that the Board of Supervisors: William Please do everything possible to acquire a nearshore California Coastal Trail and protect blufftop open space on Las Varas Ranch! I am concerned about the impacts of the Las Varas Ranch development on coastal trails and access. I respectfully request that the Board of Supervisors: I am concerned about the impacts of the Las Varas Ranch development on coasta trails and access. I respectfully request that the Board of Supervisors: שפמו כוומוו עצטוו מוזם שטמום ואופווושפוצ, Goiben ) Bruch 3 ease do everything possible to acquire a nearshore California Coastal Trail and otect blufftop open space on Las Varas Ranch! Support the County's Coastal Plan that identifies Edwards Point as a Coastal Park Support the County's Coastal Plan that identifies Edwards Point as a Coastal Park. Require dedication of an easement for a nearshore California Coastal Trail Support the County's Coastal Plan that identifies Edwards Point as a Coastal Park. Require dedication of an easement for a nearshore California Coastal Trail. Protect historic informal public coastal access to Edwards Point Support your Planning Commission and ensure that the project Environmental Impact Report is revised to fully address project impacts. Support the County's Coastal Plan that identifies Edwards Point as a Coastal Park. Require dedication of an easement for a nearshore California Coastal Trail. Support your Planning Commission and ensure that the project Environmental Impact Report is revised to fully address project impacts. Protect historic informal public coastal access to Edwards Point. Support your Planning Commission and ensure that the project Environmental Impact Report is revised to fully address project impacts. Require dedication of an easement for a nearshore California Coastal Trail. Protect historic informal public coastal access to Edwards Point. Protect historic informal public coastal access to Edwards Point. Support your Planning Commission and ensure that the project Environmental Impact Report is revised to fully address project impacts. d ann MARTIN & MARILYN Monlin 7/6 073 MACILYN 44 think (Urrant 10tic 1em MENDON ourcess Å T1 to. this trad with go YNIILY my request that the board of Supervisors 6 Hoyer S tsur DV formal, 9 6.132 a Sse 1 Alehult Confishinin Schultz 3 nn Sal 2 intormal 0130 Santa barbara 2 5 ipschultz 22-416 Barr nity of Residenc S (65) 2 Santa Barbara County Board of Supervisors Santa Barbara, CA 93101 Santa Barbara, CA 93101 Santa Barbara, CA 93101 **Board of Supervisors** Santa Barbara County **Board of Supervisors** Santa Barbara, CA 93101 **Board of Supervisors** Santa Barbara County 123 East Anapamu Street Ms. Janet Wolf, Chair 123 East Anapamu Street Santa Barbara County Ms. Janet Wolf, Chair 123 East Anapamu Street Ms. Janet Wolf, Chair 123 East Anapamu Street Ms. Janet Wolf, Chair COAS



Santa Barbara, CA 93101 123 East Anapamu Street **Board of Supervisors** Santa Barbara County Ms. Janet Wolf, Chair



- Support your Planning Commission and ensure that the project Environmental Impact Report is revised to fully address project impacts.
- Protect historic informal public coastal access to Edwards Point.
- Require dedication of an easement for a nearshore California Coastal Trail.
- Support the County's Coastal Plan that identifies Edwards Point as a Coastal Park.
- Please do everything possible to acquire a nearshore California Coastal Trail and protect blufftop open space on Las Varas Ranch!

1 ric. え  $\square$ Shourds GoleTA munity of Residence

Santa Barbara, CA 93101

123 East Anapamu Street **Board of Supervisors** 

Santa Barbara County Ms. Janet Wolf, Chair

I am concerned about the impacts of the Las Varas Ranch development on coastal trails and access. I respectfully request that the Board of Supervisors:

- Support your Planning Commission and ensure that the project Environmental Impact Report is revised to fully address project impacts.
- Protect historic informal public coastal access to Edwards Point.
- Require dedication of an easement for a nearshore California Coastal Trail.
- Support the County's Coastal Plan that identifies Edwards Point as a Coastal Park

Please do everything possible to acquire a nearshore California Coastal Trail and protect blufftop open space on Las Varas Ranch! 09 (+ nut

 $\mathcal{O}$ 

ity of Residence

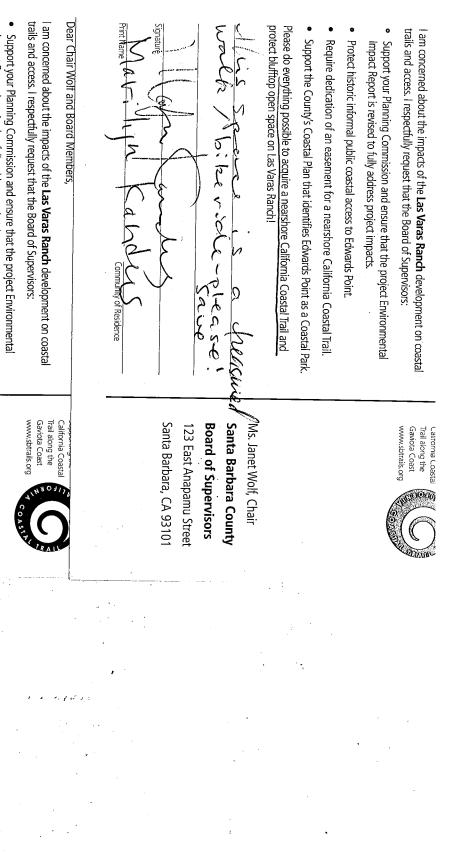
M Ms. Janet Wolf, Chair Santa Barbara County Santa Barbara, CA 93101 **Board of Supervisors** 123 East Anapamu Street

Tam concerned about the impacts of the Las Varas Ranch development on coasta trails and access. I respectfully request that the Board of Supervisors: Print Nam Please do everything possible to acquire a nearshore California Coastal Trail and protect blufftop open space on Las Varas Ranch! trails and access. I respectfully request that the Board of Supervisors: Protect historic informal public coastal access to Edwards Point Support your Planning Commission and ensure that the project Environmental Impact Report is revised to fully address project impacts. Support your Planning Commission and ensure that the project Environmental Impact Report is revised to fully address project impacts. Support the County's Coastal Plan that identifies Edwards Point as a Coastal Park. Require dedication of an easement for a nearshore California Coastal Trail. Protect historic informal public coastal access to Edwards Point. - Rissold うだの PF1 ( ) 7 Raffins 24 SIM Community of Residence THER TI Santa Barbara, CA 93101 123 East Anapamu Street **Board of Supervisors** Santa Barbara County Ms. Janet Wolf, Chair vsbtrails.org

I am concerned about the impacts of the Las Varas Ranch development on coastal trails and access. I respectfully request that the Board of Supervisors: Please do everything possible to acquire a nearshore California Coastal Trail and protect blufftop open space on Las Varas Ranch! Dear Chair Wolf and Board Members, I am concerned about the impacts of the Las Varas Ranch development on coastal trails and access. I respectfully request that the Board of Supervisors: Daniel T. Munger Please do everything possible to acquire a nearshore California Coastal Trail and protect blufftop open space on Las Varas Ranch! Princ Narine Narine Protect historic informal public coastal access to Edwards Point.
Require dedication of an easement for a nearshore California Coastal Trail. Please do everything possible to acquire a nearshore California Coastal Trail and protect blufftop open space on Las Varas Ranch! Protect historic informal public coastal access to Edwards Point. Support your Planning Commission and ensure that the project Environmental Impact Report is revised to fully address project impacts. Support the County's Coastal Plan that identifies Edwards Point as a Coastal Park. Require dedication of an easement for a nearshore California Coastal Trail. Support the County's Coastal Plan that identifies Edwards Point as a Coastal Park. Require dedication of an easement for a nearshore California Coastal Trail. Support your Planning Commission and ensure that the project Environmental Impact Report is revised to fully address project impacts. Protect historic informal public coastal access to Edwards Point. Support the County's Coastal Plan that identifies Edwards Point as a Coastal Park. Courtney Nariae Santz Barbara Hand (Sundrey Case Siche Z 5 Nami 1. Munge y Put the ess project it 1, 5000 t> Sam by Barbaro Community of Residence Santa Barbara - Ch روی میں میں California Coas Trail along the Gaviota Coast Trail along the Gaviota Coast Santa Barbara, CA 93101 **Board of Supervisors** Santa Barbara County Ms. Janet Wolf, Chair 123 East Anapamu Street Santa Barbara, CA 93101 123 East Anapamu Street **Board of Supervisors** Santa Barbara County Santa Barbara, CA 93101 **Board of Supervisors** Santa Barbara County Ms. Janet Wolf, Chair Ms. Janet Wolf, Chair 123 East Anapamu Street .**\*** 

<ul> <li>I am concerned about the impacts of the Las Varas Ranch development on coastal trails and access. I respectfully request that the Board of Supervisors:</li> <li>Support your Planning Commission and ensure that the project Environmental Impact Report is revised to fully address resisted impacts.</li> </ul>	Print Name Collins SP	When Commen	Please do everything possible to acquire a nearshore California Coastal Trail and protect blufftop open space on Las Varas Ranch!	<ul> <li>Require dedication of an easement for a nearshore California Coastal Trail.</li> <li>Support the County's Coastal Plan that identifies Edwards Point as a Coastal Park.</li> </ul>	<ul> <li>Support your Planning Commission and ensure that the project Environmental Impact Report is revised to fully address project impacts.</li> <li>Protect historic informal public coastal access to Edwards Point.</li> </ul>	I am concerned about the impacts of the Las Varas Ranch development on coastal trails and access. I respectfully request that the Board of Supervisors:
Gaviota Coastal Gaviota Coast www.sbtrails.org		<b>Board of Supervisors</b> 123 East Anapamu Street Santa Barbara, CA 93101	Ms. Janet Wolf, Chair <b>Santa Barbara County</b>			indii aloing uie Gaviota Coast www.sbitralis.org
1 1 1 1 1 1 1 1 1 1 1 1 1 1 1 1 1 1 1	, , ,					
	· · · · · · · · · · · · · · · · · · ·			•	•	•
			· .			

	Signature METL O. PELANS S. B. County Print Name	<ul> <li>Protect historic informal public coastal access to Edwards Point.</li> <li>Require dedication of an easement for a nearshore California Coastal Trail.</li> <li>Support the County's Coastal Plan that identifies Edwards Point as a Coastal Park.</li> <li>Please do everything possible to acquire a nearshore California Coastal Trail and protect blufftop open space on Las Varas Ranch!</li> </ul>	<ul> <li>I am concerned about the impacts of the Las Varas Ranch development on coastal trails and access. I respectfully request that the Board of Supervisors:</li> <li>Support your Planning Commission and ensure that the project Environmental Impact Report is revised to fully address project impacts.</li> </ul>	Signature Signature Kim Toth Galveston, Ta	<ul> <li>Kequire dedication of an easement for a nearshore California Coastal Trail.</li> <li>Support the County's Coastal Plan that identifies Edwards Point as a Coastal Park.</li> <li>Please do everything possible to acquire a nearshore California Coastal Trail and protect blufftop open space on Las Varas Ranch!</li> </ul>	<ul> <li>Dear Chair Wolf and Board Members,</li> <li>I am concerned about the impacts of the Las Varas Ranch development on coastal trails and access. I respectfully request that the Board of Supervisors:</li> <li>Support your Planning Commission and ensure that the project Environmental Impact Report is revised to fully address project impacts.</li> <li>Protect historic informal public coastal access to Edwards Point.</li> </ul>	Signatur Mart Mart SB Print Name Print Name	Please do everything possible to acquire a nearshore California Coastal Trail and protect bluffop open space on Las Varas Ranch!  Please Market This Hoil	<ul> <li>Impact Report is revised to fully address project impacts.</li> <li>Protect historic informal public coastal access to Edwards Point.</li> <li>Require dedication of an easement for a nearshore California Coastal Trail.</li> <li>Support the County's Coastal Plan that identifies Edwards Point as a Coastal Park.</li> </ul>
	Santa Barbara, CA 93101 Santa Barbara, CA 93101	Ms. Janet Wolf, Chair	Trail along the Gaviota Coast www.sbtrails.org	Board of Supervisors 123 East Anapamu Street Santa Barbara, CA 93101	Ms. Janet Wolf, Chair <b>Santa Barbara County</b>	Supporting the California Coastal Trail along the Gaviota Coast www.sbtrails.org	Santa Barbara, CA 93101	Ms. Janet Wolf, Chair Santa Barbara County Board of Supervisors	· · ·
· .			······			· · · · · · · · · · · · · · · · ·		· · · · · · · · · · · · · · · · · · ·	
	<b>ð</b> ,			· · · · · · · · · · · · · · · · · · ·					•



٠ Please do everything possible to acquire a nearshore California Coastal Trail and protect blufftop open space on Las Varas Ranch! Please do everything possible to acquire a nearshore California Coastal Trail and protect blufftop open space on Las Varas Ranch! I am concerned about the impacts of the Las Varas Ranch development on coastal trails and access. I respectfully request that the Board of Supervisors: Please do everything possible to acquire a nearshore California Coastal Trail and protect blufftop open space on Las Varas Ranch! ٠ trails and access. I respectfully request that the Board of Supervisors: Require dedication of an easement for a nearshore California Coastal Trail. Support the County's Coastal Plan that identifies Edwards Point as a Coastal Park. Protect historic informal public coastal access to Edwards Point. Support the County's Coastal Plan that identifies Edwards Point as a Coastal Park. Require dedication of an easement for a nearshore California Coastal Trail. Support your Planning Commission and ensure that the project Environmental Impact Report is revised to fully address project impacts. Support the County's Coastal Plan that identifies Edwards Point as a Coastal Park. Require dedication of an easement for a nearshore California Coastal Trail. Protect historic informal public coastal access to Edwards Point. intra ge Support your Planning Commission and ensure that the project Environmental Impact Report is revised to fully address project impacts. ana Sanchez ma ela Danche La Gonzales Santa Derpara Sanchez Som Community of Residence P Santa Barbara, CA 93101 Trail along the Gaviota Coast www.sbtrails.org Santa Barbara, CA 93101 Santa Barbara, CA 93101 123 East Anapamu Street **Board of Supervisors** Santa Barbara County Ms. Janet Wolf, Chair **Board of Supervisors** Santa Barbara County Ms. Janet Wolf, Chair **Board of Supervisors** 123 East Anapamu Street 123 East Anapamu Street Santa Barbara County Ms. Janet Wolf, Chair Gaviota Coast www.sbtrails.c s.org 4

<ul> <li>Support your Planning Commission and ensure that the project Environmental Impact Report is revised to fully address project impacts.</li> </ul>	Print Name Community of Residence	Signature of the second	Christian Server	<ul> <li>Support the County's Coastal Plan that identifies Edwards Point as a Coastal Park.</li> <li>Please do everything possible to acquire a nearshore California Coastal Trail and protect blufftop open space on Las Varas Ranch!</li> </ul>	<ul> <li>Protect historic informal public coastal access to Edwards Point.</li> <li>Require dedication of an easement for a nearshore California Coastal Trail.</li> </ul>	<ul> <li>I am concerned about the impacts of the Las Varas Ranch development on coastal trails and access. I respectfully request that the Board of Supervisors:</li> <li>Support your Planning Commission and ensure that the project Environmental Impact Report is revised to fully address project impacts.</li> </ul>	
Gaviota Coast		123 East Anapamu Street Santa Barbara, CA 93101	Mis. Janet Wolt, Chair Santa Barbara County Board of Supervisors			California Coastal Trail along the Gawota Coast www.sbtrails.org	
•	γ. <b>/</b>						

.

Protect historic informal public coastal access to Edwards Point.

. ·

Community of Residence

 Support your Planning Commission and ensure that the project Environmental Impact Report is revised to fully address project impacts. Please do everything possible to acquire a nearshore California Coastal Trail and protect blufftop open space on Las Varas Ranch! I am concerned about the impacts of the Las Varas Ranch development on coastal trails and access. I respectfully request that the Board of Supervisors:
Support your Planning Commission and ensure that the project Environmental Impact Report is revised to fully address project impacts. Support the County's Coastal Plan that identifies Edwards Point as a Coastal Park. Require dedication of an easement for a nearshore California Coastal Trail. Protect historic informal public coastal access to Edwards Point. R Govedon Sich r G TROVT 5 3U/2P 6 Community of Residence Santa Barbara County Board of Supervisors 123 East Anapamu Street Santa Barbara, CA 93101 Ms. Janet Wolf, Chair Gaviota Coast www.sbtrals.org 1 1 1.151.

• · ·

	Signative Martins Nacine Martins CARPINTERIA	<ul> <li>Frotect instoric informal public coastal access to Edwards Point.</li> <li>Require dedication of an easement for a nearshore California Coastal Trail.</li> <li>Support the County's Coastal Plan that identifies Edwards Point as a Coastal Park.</li> <li>Please do everything possible to acquire a nearshore California Coastal Trail and protect blufftop open space on Las Varas Ranch!</li> </ul>	<ul> <li>Dear Chair Wolf and Board Members,</li> <li>I am concerned about the impacts of the Las Varas Ranch development on coastal trails and access. I respectfully request that the Board of Supervisors:</li> <li>Support your Planning Commission and ensure that the project Environmental Impact Report is revised to fully address project impacts.</li> </ul>	Signizadie Signizadie HAMLER SB HAMLER SB Community Orresidence	<ul> <li>rain concerned about the impacts of the Leb Varias harter development of constant trails and access. I respectfully request that the Board of Supervisors:</li> <li>Support your Planning Commission and ensure that the project Environmental Impact Report is revised to fully address project impacts.</li> <li>Protect historic informal public coastal access to Edwards Point.</li> <li>Require dedication of an easement for a nearshore California Coastal Trail.</li> <li>Support the County's Coastal Plan that identifies Edwards Point as a Coastal Park.</li> <li>Please do everything possible to acquire a nearshore California Coastal Trail and protect blufftop open space on Las Varas Ranch!</li> </ul>	Signature Xi and Le Dai Bel An Knoll Print Name Community of Residence	1110 Nivena Rd. Sante Berbera, CA93101	<ul> <li>Support your Planning Commission and ensure that the project Environmental Impact Report is revised to fully address project impacts.</li> <li>Protect historic informal public coastal access to Edwards Point.</li> <li>Require dedication of an easement for a nearshore California Coastal Trail.</li> <li>Support the County's Coastal Plan that identifies Edwards Point as a Coastal Park.</li> <li>Please do everything possible to acquire a nearshore California Coastal Trail and protect bluffoo open space on Las Varas Ranch!</li> </ul>	Print Name Service Ser	KEEN THE CONTRACT	<ul> <li>Dear Chair Wolf and Board Members,</li> <li>I am concerned about the impacts of the Las Varas Ranch development on coastal trails and access. I respectfully request that the Board of Supervisors:</li> <li>Support your Planning Commission and ensure that the project Environmental Impact Report is revised to fully address project impacts.</li> <li>Protect historic informal public coastal access to Edwards Point.</li> <li>Require dedication of an easement for a nearshore California Coastal Trail.</li> <li>Support the County's Coastal Plan that identifies Edwards Point as a Coastal Park.</li> <li>Please do everything possible to acquire a nearshore California Coastal Trail and protect blufftop open space on Las Varas Ranch!</li> </ul>
	<b>Board of Supervisors</b> 123 East Anapamu Street Santa Barbara, CA 93101	Ms. Janet Wolf, Chair Santa Barbara County	Supporting the California Coastal Trail along the Gaviota Coast www.sbtrails.org	Santa Barbara County Board of Supervisors 123 East Anapamu Street Santa Barbara, CA 93101	Gaviota Coast www.sbtrails.org	Santa Barbara, CA 93101	Ms. Janet Wolf, Chair Santa Barbara County Board of Supervisors 123 East Anapamu Street		A Buo Streados www.	Ms. Janet Wolf, Chair Santa Barbara County Board of Supervisors 123 East Anapamu Street Santa Barbara, CA 93101	Supporting the California Coastal Trail along the Gaviota Coast www.sbtrails.org
· ·	· · · · · · · · · · · · · · · · · · ·			· · · · · · · · · · · · · · · · · · ·	I				· / · · / ·		
	٠.							•		· · · · · · · · · · · · · · · · · · ·	
								• • • • • •		• •	

Protect historic informal public coastal acces	Protect historic informal public coastal access to Edwards Point.
historic informal public coastal acces	historic informal public coastal access to
mal public coastal acces	mal public coastal access to
c coastal acces	c coastal access to
acces	access to
	sto

Support the County's Coastal Plan that identifies Edwards Point as a Coastal Park. Irail


MARK ROCERS Please do everything possible to acquire a nearshore California Coastal Trail and protect blufftop open space on Las Varas Ranch!

Merke 31 JUKNMA UNE  $\mathcal{O}$  $\mathcal{B}$ 0 3/09

MARK Print Name

ROGERS

Santa Barbara, CA 93101 **Board of Supervisors** Santa Barbara County Ms. Janet Wolf, Chair 123 East Anapamu Street



- Support your Planning Commission and ensure that the project Environmental Impact Report is revised to fully address project impacts.
- Protect historic informal public coastal access to Edwards Point.
- Require dedication of an easement for a nearshore California Coastal Trail.

Support the County's Coastal Plan that identifies Edwards Point as a Coastal Park.

Please do everything possible to acquire a nearshore California Coastal Trail and protect blufftop open space on Las Varas Ranch!

|t'4 M þ rels おい

A Tes C Community of Resi

I am concerned about the impacts of the Las Varas Ranch development on coastal trails and access. I respectfully request that the Board of Supervisors:

- Support your Planning Commission and ensure that the project Environmental Impact Report is revised to fully address project impacts.
- Protect historic informal public coastal access to Edwards Point.
- Support the County's Coastal Plan that identifies Edwards Point as a Coastal Park. Require dedication of an easement for a nearshore California Coastal Trail.
- Please do everything possible to acquire a nearshore California Coastal Trail and protect blufftop open space on Las Varas Ranch!



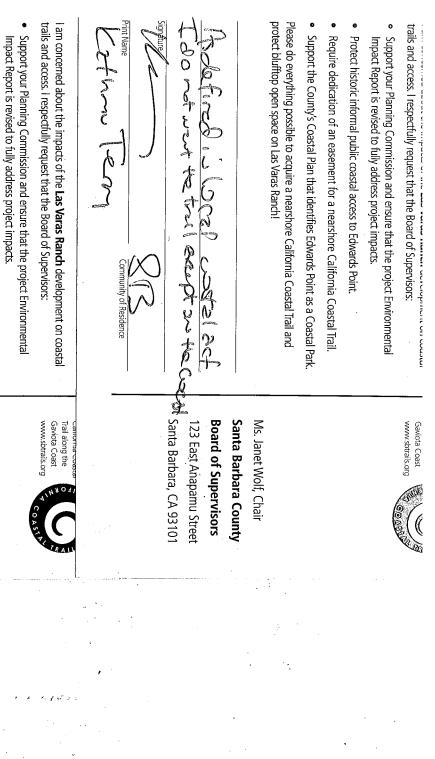




123 East Anapamu Street Santa Barbara, CA 93101 **Board of Supervisors** Santa Barbara County Ms. Janet Wolf, Chair




Santa Barbara, CA 93101 **Board of Supervisors** 123 East Anapamu Street Santa Barbara County Ms. Janet Wolf, Chair

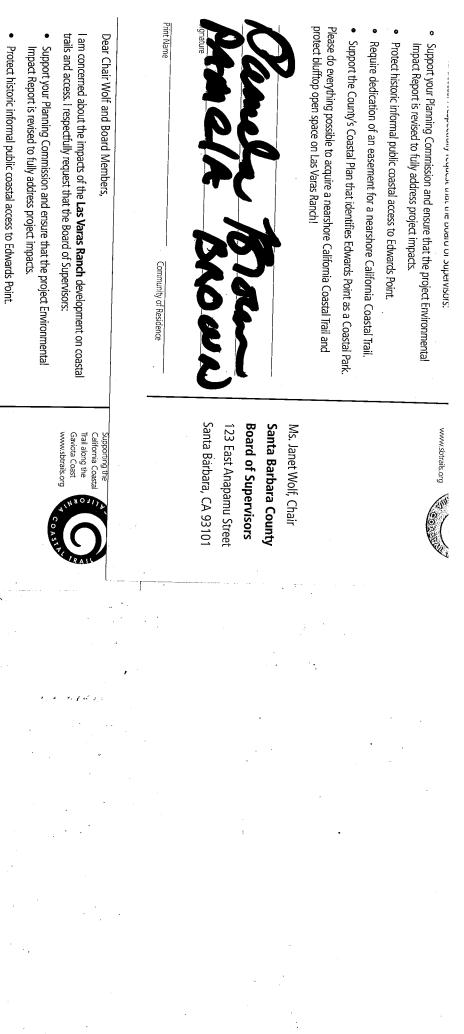


Win Mar Signature Da in Lopez Print Name Stanta Barbara Community of Residence	<ul> <li>Support your Planning Commission and ensure that the project Environmental Impact Report is revised to fully address project impacts.</li> <li>Protect historic informal public coastal access to Edwards Point.</li> <li>Require dedication of an easement for a nearshore California Coastal Irail.</li> <li>Support the County's Coastal Plan that identifies Edwards Point as a Coastal Park.</li> <li>Please do everything possible to acquire a nearshore California Coastal Trail and protect blufftop open space on Las Varas Ranch!</li> </ul>		Course a trail near the	<ul> <li>Support your Planning Commission and ensure that the project Environmental Impact Report is revised to fully address project impacts.</li> <li>Protect historic informal public coastal access to Edwards Point.</li> <li>Require dedication of an easement for a nearshore California Coastal Trail.</li> <li>Support the County's Coastal Plan that identifies Edwards Point as a Coastal Park.</li> <li>Please do everything possible to acquire a nearshore California Coastal Trail and protect bluffhon one on proceed access to Edwards Point access and Park.</li> </ul>	Dear Chair Wolf and Board Members, I am concerned about the impacts of the Las Varas Ranch development on coastal trails and access. I respectfully request that the Board of Supervisors;	THE TRALLY Signature Signature Save Luisogise Finit Name Print Name Community of Residence	<ul> <li>Protect historic informal public coastal access to Edwards Point.</li> <li>Require dedication of an easement for a nearshore California Coastal Trail.</li> <li>Support the County's Coastal Plan that identifies Edwards Point as a Coastal Park.</li> <li>Please do everything possible to acquire a nearshore California Coastal Trail and protect blufftop open space on Las Varas Ranch!</li> </ul>	Impact Report is revised to fully address project impacts.
Santa Barbara County Board of Supervisors 123 East Anapamu Street Santa Barbara, CA 93101	Ms. Janet Wolf, Chair	Tail along the Gavora Coast www.sbtrails.org	Ms. Janet Wolf, Chair Santa Barbara County Board of Supervisors 123 East Anapamu Street Santa Barbara, CA 93101	C 0 A 51 P	Supporting the California Coastal Trail along the Gavida Coast	<b>Board of Supervisors</b> 123 East Anapamu Street Santa Barbara, CA 93101	Ms. Janet Wolf, Chair Santa Barbara County	
	<b>, 1</b>				· · · · · · · · · · · · · · · · · · ·	· .	······································	
								•
۵.	- - -	·					1	• _

MOY MYAL Support your Planning Commission and ensure that the project Environmental Impact Report is revised to fully address project impacts. I am concerned about the impacts of the Las Varas Ranch development on coastal trails and access. I respectfully request that the Board of Supervisors: Sig Please do everything possible to acquire a nearshore California Coastal Trail and protect blufftop open space on Las Varas Ranch! (0 Protect historic informal public coastal access to Edwards Point. I am concerned about the impacts of the Las Varas Ranch development on coastal trails and access. I respectfully request that the Board of Supervisors: Support the County's Coastal Plan that identifies Edwards Point as a Coastal Park. Require dedication of an easement for a nearshore California Coastal Trail. Support your Planning Commission and ensure that the project Environmental Impact Report is revised to fully address project impacts. Classen Maden 1 Community of Residence Gaviota Coast www.sbtrails.org California Coastal Trail along the Gaviota Coast www.sbtrails.org Santa Barbara, CA 93101 123 East Anapamu Street **Board of Supervisors** Santa Barbara County Ms. Janet Wolf, Chair . '. 1 4 4.9500



	Signature Elyse Gensolin Santabarbarran Print Name		<ul> <li>Support the County's Coastal Plan that identifies Edwards Point as a Coastal Park.</li> <li>Please do everything possible to acquire a nearshore California Coastal Trail and protect blufftop open space on Las Varas Ranch!</li> </ul>	<ul> <li>trails and access. I respectfully request that the Board of Supervisors:</li> <li>Support your Planning Commission and ensure that the project Environmental Impact Report is revised to fully address project impacts.</li> <li>Protect historic informal public coastal access to Edwards Point.</li> <li>Require dedication of an easement for a nearshore California Coastal Trail.</li> </ul>	Print Name Anne-manie charat addeta	thease preserve our	<ul> <li>Support your Planning Commission and ensure that the project Environmental Impact Report is revised to fully address project impacts.</li> <li>Protect historic informal public coastal access to Edwards Point.</li> <li>Require dedication of an easement for a nearshore California Coastal Trail.</li> <li>Support the County's Coastal Plan that identifies Edwards Point as a Coastal Park.</li> <li>Please do everything possible to acquire a nearshore California Coastal Trail and protect blufftop open space on Las Varas Ranch!</li> </ul>	I am concerned about the impacts of the Las Varas Ranch development on coastal trails and acress. I respectfully request that the Board of Supervisors:	Makenni	<ul> <li>Require dedication of an easement for a nearshore California Coastal Trail.</li> <li>Support the County's Coastal Plan that identifies Edwards Point as a Coastal Park.</li> <li>Please do everything possible to acquire a nearshore California Coastal Trail and protect blufftop open space on Las Varas Ranch!</li> </ul>
•		Santa Barbara, County Board of Supervisors 123 East Anapamu Street Santa Barbara, CA 93101	Ms. Janet Wolf, Chair	www.sbtrals.org	CA.	Mis. Jariet Woll, Chair Santa Barbara County Board of Supervisors 123 East Anapamu Street Santa Barbara, CA 93101	Mc loot Wolf Chair	Trail along the Gaviota Coast	Santa Barbara County Board of Supervisors 123 East Anapamu Street Santa Barbara, CA 93101	Ms. Janet Wolf, Chair
		<b>**</b>				· ·		I <u></u> ,		
			· .							
										•
	ده.				·					1



, , ·

Signatury Hint Name Print Name Community of Residence	<ul> <li>Support your Planning Commission and ensure that the project Environmental Impact Report is revised to fully address project impacts.</li> <li>Protect historic informal public coastal access to Edwards Point.</li> <li>Require dedication of an easement for a nearshore California Coastal Trail.</li> <li>Support the County's Coastal Plan that identifies Edwards Point as a Coastal Park.</li> <li>Please do everything possible to acquire a nearshore California Coastal Trail and protect blufftop open space on Las Varas Ranch!</li> </ul>	Signature Werth & Web Jok Print Name Community of Residence	<ul> <li>Require dedication of an easement for a nearshore California Coastal Trail.</li> <li>Support the County's Coastal Plan that identifies Edwards Point as a Coastal Park.</li> <li>Please do everything possible to acquire a nearshore California Coastal Trail and protect blufftop open space on Las Varas Ranch!</li> </ul>	<ul> <li>I am concerned about the impacts of the Las Varas Ranch development on coastal trails and access. I respectfully request that the Board of Supervisors:</li> <li>Support your Planning Commission and ensure that the project Environmental Impact Report is revised to fully address project impacts.</li> <li>Protect historic informal public coastal access to Edwards Point.</li> </ul>	Signatule Signatule Signatule Market R. FAV ACHO SR Community of Residence	<ul> <li>Support your Planning Commission and ensure that the project Environmental Impact Report is revised to fully address project impacts.</li> <li>Protect historic informal public coastal access to Edwards Point.</li> <li>Require dedication of an easement for a nearshore California Coastal Trail.</li> <li>Support the County's Coastal Plan that identifies Edwards Point as a Coastal Park.</li> <li>Please do everything possible to acquire a nearshore California Coastal Trail and protect blufftop open space on Las Varas Ranch!</li> </ul>
Santa Barbara County Board of Supervisors 123 East Anapamu Street Santa Barbara, CA 93101	Ms. Janet Wolf, Chair	Board of Supervisors 123 East Anapamu Street Santa Barbara, CA 93101	Ms. Janet Wolf, Chair <b>Santa Barbara County</b>	Tail along the Gavine Gavine Coast www.sbtrails.org	Ms. Janet Wolt, Chair Santa Barbara County Board of Supervisors 123 East Anapamu Street Santa Barbara, CA 93101	
<b>3</b>	•					

MARKING & & Creat Ret vity Printuame + T; Protect a Please do everything possible to acquire a nearshore California Coastal Trail and protect blufftop open space on Las Varas Ranch! I am concerned about the impacts of the Las Varas Ranch development on coastal trails and access. I respectfully request that the Board of Supervisors: Signature • Protect historic informal public coastal access to Edwards Point. Support your Planning Commission and ensure that the project Environmental Impact Report is revised to fully address project impacts. I am concerned about the impacts of the Las Varas Ranch development on coastal trails and access. I respectfully request that the Board of Supervisors: Dear Chair Wolf and Board Members, Support the County's Coastal Plan that identifies Edwards Point as a Coastal Park. Require dedication of an easement for a nearshore California Coastal Trail. TALBOTT 3 Community of Residence California Coastal Trail along the Gaviota Coast www.sbtrails.org Supporting the California Coastal Trail along the Gaviota Coast www.sbtrails.org Santa Barbara, CA 93101 **Board of Supervisors** Santa Barbara County Ms. Janet Wolf, Chair 123 East Anapamu Street 1 6 1.9500 • . '


art your Planning Commission and ensulte that une project impacts. I Report is revised to fully address project impacts. It historic informal public coastal access to Edwards Point. Ire dedication of an easement for a nearshore California Coastal Trail. In the County's Coastal Plan that identifies Edwards Point as a Coastal Park. It county's Coastal Plan that identifies Edwards Point as a Coastal Park. It county's Coastal Plan that identifies Edwards Point as a Coastal Park. It county's Coastal Plan that identifies Edwards Point as a Coastal Park. It county's Coastal Plan that identifies Edwards Point as a Coastal Park. It county's Coastal Plan that identifies Edwards Point as a Coastal Park. It county's Coastal Plan that identifies Edwards Point as a Coastal Park. It county's Coastal Plan that identifies Edwards Point as a Coastal Park. It county's Coastal Plan that identifies Edwards Point as a Coastal Park. It county's Coastal Plan that identifies Edwards Point as a Coastal Park. It county's Coastal Plan that identifies Edwards Point as a Coastal Park. It county's Coastal Plan that identifies Edwards Point as a Coastal Park. It county's Coastal Plan that identifies Edwards Point as a Coastal Plank. It county's Coastal Plan that identifies Edwards Point as a Coastal Plank. It county's Coastal Plan that identifies Edwards Point as a Coastal Plank. It county's Coastal Plan that identifies Edwards Point as a Coastal Plank. It county's Coastal Plank that identifies Edwards Point as a Coastal Plank. It county of Residence Plank that identifies Edwards Point as a Coastal Plank that identifies Edwards Point as a Plank that identifies Edwards Point as a Plank	<ul> <li>Support your Planning Commission and ensure that the project Environmental Impact Report is revised to fully address project impacts.</li> <li>Protect historic informal public coastal access to Edwards Point.</li> <li>Require dedication of an easement for a nearshore California Coastal Trail.</li> <li>Support the County's Coastal Plan that identifies Edwards Point as a Coastal Park.</li> <li>Please do everything possible to acquire a nearshore California Coastal Park.</li> <li>Please do everything possible to acquire a nearshore California Coastal Trail and protect blufftop open space on Las Varas Ranch!</li> <li>M UUUUUUUUUUUUUUUUUUUUUUUUUUUUUUUUUUUU</li></ul>	port your rearised to fully address project impacts act Report is revised to fully address project impacts tect historic informal public coastal access to Edwards Point. quire dedication of an easement for a nearshore California Coastal Trail. port the County's Coastal Plan that identifies Edwards Point as a Coastal Park. port the County's Coastal Plan that identifies Edwards Point as a Coastal Park. e do everything possible to acquire a nearshore California Coastal Trail and e do everything possible to acquire a nearshore California Coastal Trail and it blufftop open space on Las Varas Ranch! community of Residence nature Int Name
Ms. Janet Wolf, Chair <b>Santa Barbara County</b> <b>Board of Supervisors</b> 123 East Anapamu Street Santa Barbara, CA 93101	Ms. Janet Wolf, Chair <b>Santa Barbara County</b> <b>Board of Supervisors</b> 123 East Anapamu Street Santa Barbara, CA 93101	Ms. Janet Wolf, Chair Santa Barbara County Board of Supervisors 123 East Anapamu Street Santa Barbara, CA 93101 Trail along the Gaviota Coasta
5		

ۍ

cerned about use improved that the Board of Super d access. I respectfully request that the Board of Super Print Name Please do everything possible to acquire a nearshore California Coastal Trail and protect blufftop open space on Las Varas Ranch! I am concerned about the impacts of the Las Varas Ranch development on coastal trails and access. I respectfully request that the Board of Supervisors: Protect historic informal public coastal access to Edwards Point. Support your Planning Commission and ensure that the project Environmental Impact Report is revised to fully address project impacts. Support the County's Coastal Plan that identifies Edwards Point as a Coastal Park. • Require dedication of an easement for a nearshore California Coastal Trail. , \_ . \_ g Commission and ensure that the project Environmental \* (° - N -----÷ 2 2 27 . • j v · ,' Community of Residence 5.20 | - 5  $\overline{\mathcal{M}}$ ुः • २ • २ व . . Santa Barbara County Board of Supervisors 123 East Anapamu Street Santa Barbara, CA 93101 caironia coastal Trail along the Gaviota Coast www.sbtrails org Ms. Janet Wolf, Chair 4 . . · • + +1 × 13 · .

. •

. ·



	<ul> <li>Protect historic informal public coastal access to Edwards Point.</li> <li>Require dedication of an easement for a nearshore California Coastal Trail.</li> <li>Support the County's Coastal Plan that identifies Edwards Point as a Coastal Park.</li> <li>Please do everything possible to acquire a nearshore California Coastal Park.</li> <li>Please do everything possible to acquire a nearshore California Coastal Park.</li> <li>Please do everything possible to acquire a nearshore California Coastal Park.</li> <li>Please do everything possible to acquire a nearshore California Coastal Park.</li> <li>Please do everything possible to acquire a nearshore California Coastal Trail and protect blufftop open space on Las Varas Ranch!</li> <li>Synactic</li> <li>Sy</li></ul>	I crose do everything possible to acquire a nearshore California Coastal Park, protect blufftop open space on Las Varas Ranch!           I I I I I I I I I I I I I I I I I I I	L Coastal	<ul> <li>I am concerned about the impacts of the Las Varas Ranch development on coastal trails and access. I respectfully request that the Board of Supervisors: Impact Report your Planning Commission and ensure that the project Environmental Impact Report is revised to fully address project impacts.</li> <li>Protect historic informal public coastal access to Edwards Point.</li> <li>Require dedication of an easement for a nearshore California Coastal Trail.</li> <li>Support the County's Coastal Plan that identifies Edwards Point as a Coastal Park.</li> <li>Please do everything possible to acquire a nearshore California Coastal Trail and protect blufftop open space on Las Varas Ranch!</li> </ul>	Print Name	<ul> <li>I am concerned about the impacts of the Las Varas Ranch development on coastal trails and access. I respectfully request that the Board of Supervisors:</li> <li>Support your Planning Commission and ensure that the project Environmental Impact Report is revised to fully address project impacts.</li> <li>Protect historic informal public coastal access to Edwards Point.</li> <li>Require dedication of an easement for a nearshore California Coastal Trail.</li> <li>Support the County's Coastal Plan that identifies Edwards Point as a Coastal Park.</li> </ul>
	Ms. Janet Wolf, Chair <b>Santa Barbara County</b> <b>Board of Supervisors</b> 123 East Anapamu Street Santa Barbara, CA 93101	Ms. Janet Wolf, Chair Santa Barbara County Board of Supervisors 123 East Anapamu Street Santa Barbara, CA 93,101	Board of Supervisors 123 East Anapamu Street Santa Barbara, CA 93101 Trail along the Gaviote Coast Www.sbrails.org	California Coastal Trail along the Gaviota Coast www.sbtrails.org	Ms. Janet Wolf, Chair Santa Barbara County Board of Supervisors 123 East Anapamu Street Santa Barbara, CA 93101	California Coastal Trai along the Gaviota Coast www.sbtrails org
	5					
·				• • • • • • • • • • • • • • • • • • •	•	
					•	•
	<b>۵</b>					
						:

Signature Fint Name Fint Name Fint Name Fint Name Fint Name Fint Name Fint Name Fint Name Support your Planning Commission and ensure that the provise for Support your Planning Commission and ensure that the provise for Support your Planning Commission and ensure that the provise for Support your Planning Commission and ensure that the provise for Support your Planning Commission and ensure that the provise for Support your Planning Commission and ensure that the provise for Support your Planning Commission and ensure that the provise for Support your Planning Commission and ensure that the provise for Support your Planning Commission and ensure that the provise for Support your Planning Commission and ensure that the provise for Support your Planning Commission and ensure that the provise for Support your Planning Commission and ensure that the provise for Support your Planning Commission and ensure that the provise for Support your Planning Commission and ensure that the provise for Support your Planning Commission and ensure that the provise for Support your Planning Commission and ensure that the provise for Support your Planning Commission and ensure that the provise for Support your Planning Commission and ensure that the provise for Support your Planning Commission and ensure that the provise for Support your Planning Commission and ensure that the provise for Support your Planning Commission and ensure that the provise for Support your Planning Commission and ensure that the provise for Support your Planning Commission and ensure that the provise for Support your Planning Commission and ensure that the provise for Support your Planning Commission and ensure that the provise for Support your Planning Commission and ensure that the provise for the provise for the plan	<ul> <li>I am concerned about the impacts of the Las Varas Ranch development on coastal trails and access. I respectfully request that the Board of Supervisors:</li> <li>Support your Planning Commission and ensure that the project Environmental Impact Report is revised to fully address project impacts.</li> <li>Protect historic informal public coastal access to Edwards Point.</li> <li>Require dedication of an easement for a nearshore California Coastal Trail.</li> <li>Support the County's Coastal Plan that identifies Edwards Point as a Coastal Park.</li> <li>Please do everything possible to acquire a nearshore California Coastal Trail and protect blufftop open space on Las Varas Ranch!</li> </ul>
Ms. Janet Wolf, Chair Santa Barbara County Board of Supervisors 123 East Anapamu Street Santa Barbara, CA 93101 California Coastal Trail along the Gaviota Coast	California Coastal Trail along the Gaviota Coast www.sbtrails.org

Impact Report is revised to fully address project impacts. Protect historic informal public coastal access to Edwards Point. Require dedication of an easement for a nearshore California Coastal Trail. Support the County's Coastal Plan that identifies Edwards Point as a Coastal Park. Please do everything possible to acquire a nearshore California Coastal Trail and protect blufftop open space on Las Varas Ranch! Support The Name State S	<ul> <li>Support the County's Coastal Plan that identifies Edwards Point as a Coastal Park.</li> <li>Please do everything possible to acquire a nearshore California Coastal Trail and protect blufftop open space on Las Varas Ranch!</li> <li>Signature Torono Las Varas Ranch State Community of Residence</li> <li>I am concerned about the impacts of the Las Varas Ranch development on coastal trails and access. I respectfully request that the Board of Supervisors:</li> <li>Support your Planning Commission and ensure that the project Environmental</li> </ul>	<ul> <li>Dear Chair Wolf and Board Members,</li> <li>I am concerned about the impacts of the Las Varas Ranch development on coastal trails and access. I respectfully request that the Board of Supervisors:</li> <li>Support your Planning Commission and ensure that the project Environmental Impact Report is revised to fully address project Impacts.</li> <li>Protect historic informal public coastal access to Edwards Point.</li> <li>Require dedication of an easement for a nearshore California Coastal Trail.</li> </ul>	Aneture Back Barret SB Print Name SB	<ul> <li>Protect historic informal public coastal access to Edwards Point.</li> <li>Require dedication of an easement for a nearshore California Coastal Trail.</li> <li>Support the County's Coastal Plan that identifies Edwards Point as a Coastal Park.</li> <li>Please do everything possible to acquire a nearshore California Coastal Trail and protect blufftop open space on Las Varas Ranch!</li> </ul>
Ms. Janet Wolf, Chair Santa Barbara County Board of Supervisors 123 East Anapamu Street Santa Barbara, CA 93101	Ms. Janet Wolf, Chair Santa Barbara County Board of Supervisors 123 East Anapamu Street Santa Barbara, CA 93101 Trail along the Gaviota Coast	Supporting the California Coastai Trail along the Gaviota Coast www.sbtrails.org	Ms. Janet Wolf, Chair Santa Barbara County Board of Supervisors 123 East Anapamu Street Santa Barbara, CA 93101	, , , , ,
\$			· · · · · · · · · · · · · · · · · · ·	
٩				

Print Nante lease do everything possible to acquire a nearshore California Coastal Trail and rotect blufftop open space on Las Varas Ranch! lister. n concerned advantance in proceed that the Board of Supervisors: Is and access. I respectfully request that the Board of Supervisors: Support your Planning Commission and ensure that the project Environmental Impact Report is revised to fully address project impacts. Support the County's Coastal Plan that identifies Edwards Point as a Coastal Park. Require dedication of an easement for a nearshore California Coastal Trail. Protect historic informal public coastal access to Edwards Point. Support your Planning Commission and ensure that the project Environmental Impact Report is revised to fully address project impacts. I am concerned about the impacts of the Las Varas Ranch development on coastal trails and access. I respectfully request that the Board of Supervisors: . . LING AS 1 . . . e to ra board iviembers, ø Nort--1000 Community of Residence • 12-Ms. Janet Wolf, Chair **Board of Supervisors** Santa Barbara County Santa Barbara, CA 93101 123 East Anapamu Street Supporting the California Coast Trail along the Gaviota Coast www.sbtrails.orr COLUMN ST ٠, 1 1 1.1500

• •

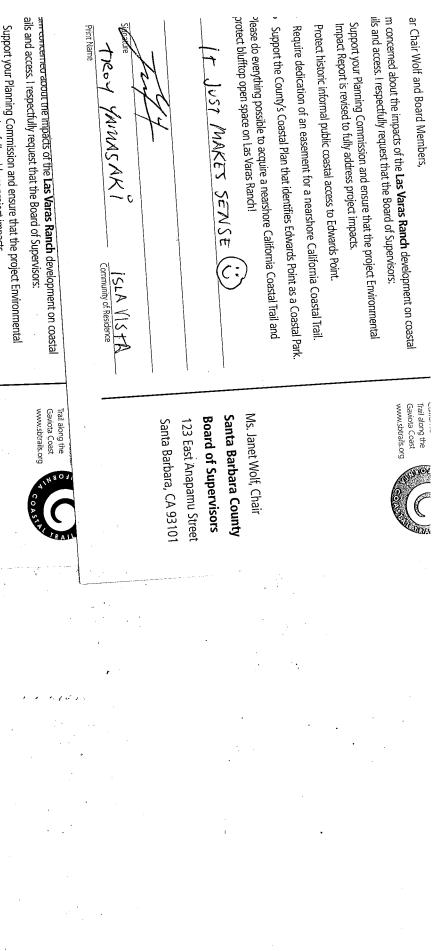
<ul> <li>Protect instoric informal public coastal access to environment for a nearshore California Coastal Trail.</li> <li>Support the County's Coastal Plan that identifies Edwards Point as a Coastal Park.</li> <li>Please do everything possible to acquire a nearshore California Coastal Trail and protect bluffop open space on Las Varas Ranch!</li> <li>A. A. A</li></ul>	<ul> <li>Dear Chair Wolf and board interrupers,</li> <li>I am concerned about the impacts of the Las Varas Ranch development on coastal trails and access. I respectfully request that the Board of Supervisors:</li> <li>Support your Planning Commission and ensure that the project Environmental Impact Report is revised to fully address project impacts.</li> </ul>	CONTRACTOR COmmunity of Residence	<ul> <li>Support the County's Coastal Plan that identifies Edwards Point as a Coastal Park.</li> <li>Please do everything possible to acquire a nearshore California Coastal Trail and protect blufftop open space on Las Varas Ranch!</li> <li>Mcch. U.S. More, word, where the U.S. COM.</li> <li>Mcch. U.S. More, word, where the U.S. Com.</li> </ul>	<ul> <li>I am concerned about the impacts of the Las Varas Ranch development on coastal trails and access. I respectfully request that the Board of Supervisors:</li> <li>Support your Planning Commission and ensure that the project Environmental Impact Report is revised to fully address project impacts.</li> <li>Protect historic informal public coastal access to Edwards Point.</li> <li>Require dedication of an easement for a nearshore California Coastal Trail.</li> </ul>	Signeture Busbeth Rodrigue's Coletar (A Print Name	<ul> <li>Protect historic informal public coastal access to Edwards Point.</li> <li>Protect historic informal public coastal access to Edwards Point.</li> <li>Require dedication of an easement for a nearshore California Coastal Trail.</li> <li>Support the County's Coastal Plan that identifies Edwards Point as a Coastal Park.</li> <li>Please do everything possible to acquire a nearshore California Coastal Trail and protect blufftop open space on Las Varas Ranch!</li> </ul>
Ms. Janet Wolf, Chair <b>Santa Barbara County</b> <b>Board of Supervisors</b> 123 East Anapamu Street Santa Barbara, CA 93101	Gaifornia Coasta Frail along the Gaviota Coast www.sbtrails.org	123 East Anapamu Street Santa Barbara, CA 93101	- <b>-</b>	California Coastal Trail along the Gaviota Coast www.sbtrails.org	<b>Board of Supervisors</b> 123 East Anapamu Street Santa Barbara, CA 93101	Ms. Janet Wolf, Chair Santa Barbara County
ŝ					<u>.</u>	
٠.	· · · · · · · · · · · · · · · · · · ·					

MONique Junture Junture ase do everything possible to acquire a nearshore California Coastal Trail and nect blufftop open space on Las Varas Ranch! Support the County's Coastal Plan that identifies Edwards Point as a Coastal Park. Require dedication of an easement for a nearshore California Coastal Trail. Protect historic informal public coastal access to Edwards Point. support your Planning Commission and ensure that the project ETIVIIUTITIES inspect Report is revised to fully address project impacts. I am concerned about the impacts of the Las Varas Ranch development on coastal trails and access. I respectfully request that the Board of Supervisors:
Support your Planning Commission and ensure that the project Environmental Impact Report is revised to fully address project impacts. Dear Chair Wolf and Board Members, Tapia ŝ Community of Residence Santa Barbara County Ms. Janet Wolf, Chair Santa Barbara, CA 93101 **Board of Supervisors** 123 East Anapamu Street Supporting the California Coastal Trail along the Gaviota Coast www.sbtrails.org ------٠., 1 1 14 15 15 , . • . '

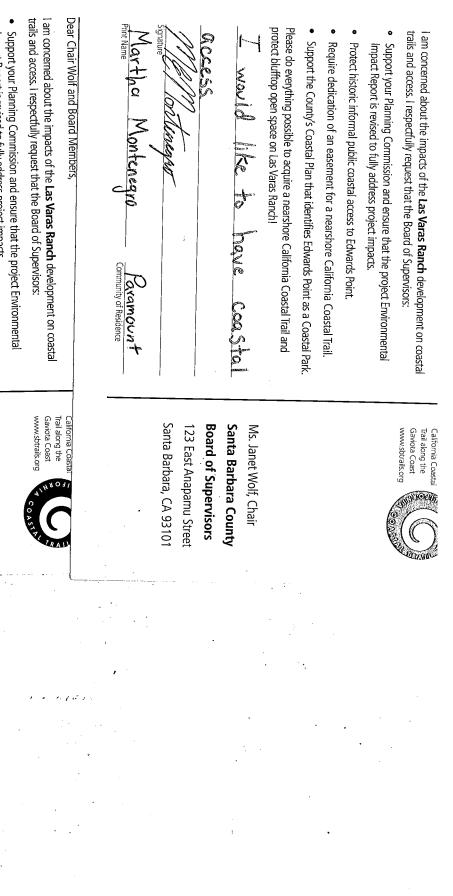
	<ul> <li>Protect historic informal public coastal access to Edwards Point.</li> <li>Require dedication of an easement for a nearshore California Coastal Trail.</li> <li>Support the County's Coastal Plan that identifies Edwards Point as a Coastal Park.</li> <li>Please do everything possible to acquire a nearshore California Coastal Park.</li> <li>Please do everything possible to acquire a nearshore California Coastal Trail and protect bufftop open space on Las Varas Ranch!</li> </ul>	Dear Chair Wolf and Board Members.         I am concerned about the impacts of the Las Varas Ranch development on coastal trails and access. I respectfully request that the Board of Supervisors: Impact Report your Planning Commission and ensure that the project Environmental public coastal project impacts.         Protect historic informal public coastal access to Edwards Point.         Require dedication of an easement for a nearshore California Coastal Trail.         Support the County's Coastal Plan that identifies Edwards Point as a Coastal Park.         Support the County's Coastal Plan that identifies Edwards Point as a Coastal Park.         Please do everything possible to acquire a nearshore California Coastal Trail and please do everything possible to acquire a nearshore California Coastal Trail and protect blufftop open space on Las Varas Ranch!         Word Amarian Market Market California Coastal Trail and protect blufftop open space on Las Varas Ranch!	Signific Stations Significant Alexandre Significant Alexandre Statisticant Statisticant Significant Si	<ul> <li>Dear Chair Wolf and Board Members,</li> <li>I am concerned about the impacts of the Las Varas Ranch development on coastal trails and access. I respectfully request that the Board of Supervisors:</li> <li>Support your Planning Commission and ensure that the project Environmental Impact Report is revised to fully address project impacts.</li> <li>Protect historic informal public coastal access to Edwards Point.</li> <li>Require dedication of an easement for a nearshore California Coastal Trail.</li> <li>Support the County's Coastal Plan that identifies Edwards Point as a Coastal Park.</li> <li>Please do everything possible to acquire a nearshore California Coastal Trail and protect blufftop open space on Las Varas Ranch!</li> </ul>	<ul> <li>Protect historic informal public coastal access to Edwards Point.</li> <li>Protect historic informal public coastal access to Edwards Point.</li> <li>Require dedication of an easement for a nearshore California Coastal Trail.</li> <li>Support the County's Coastal Plan that identifies Edwards Point as a Coastal Park.</li> <li>Please do everything possible to acquire a nearshore California Coastal Park.</li> <li>Please do everything possible to acquire a nearshore California Coastal Park.</li> <li>Please do everything possible to acquire a nearshore California Coastal Trail and protect blufftop open space on Las Varas Ranch!</li> </ul>
	Ms. Janet Wolf, Chair <b>Santa Barbara County</b> <b>Board of Supervisors</b> 123 East Anapamu Street Santa Barbara, CA 93101	Trail along the Gaviota Coast www.sbtrails.org M.S. Janet Wolf, Chair Santa Barbara County Board of Supervisors 123 East Anapamu Street Santa Barbara, CA 93101	Ms. Janet Wolf, Chair Santa Barbara County Board of Supervisors 123 East Anapamu Street Santa Barbara, CA 93101	California Coastai Tail along the Gavora Coast www.sbtrails.org	Ms. Janet Wolf, Chair Santa Barbara County Board of Supervisors 123 East Anapamu Street Santa Barbara, CA 93101
ι	4				
				•	
υ.					

Dear Chair Wolf and Board Members, I am concerned about the impacts of the Las Varas Ranch development on coastal trails and access. I respectfully request that the Board of Supervisors: • Support your Planning Commission and ensure that the project Environmental	Francisco Providence Internet	NATA NIM Tandillo	Please do everything possible to acquire a nearshore California Coastal Trail and protect blufftop open space on Las Varas Ranch!	<ul> <li>Require dedication of an easement for a nearshore California Coastal Trail.</li> <li>Support the County's Coastal Plan that identifies Edwards Point as a Coastal Park.</li> </ul>	<ul> <li>trails and access. I respectfully request that the Board of Supervisors:</li> <li>Support your Planning Commission and ensure that the project Environmental Impact Report is revised to fully address project impacts.</li> <li>Protect historic information. In the project in the project Supervisor in the project in t</li></ul>
Supporting the California Coastal Trail along the Gaviota Coast www.sbtrails.org	Santa Barbara, CA 93101	Santa Barbara County Board of Supervisors	Ms. Janet Wolf, Chair		Tail along the Gaviota Coast www.sbtrails.org
,					
• • • • • • • • • • • •				• •	• • •

<ul> <li>trails and access. I respectfully request that the Board of Supervisors:</li> <li>Support your Planning Commission and ensure that the project Environmental Impact Report is revised to fully address project impacts.</li> <li>Protect historic informal public coastal access to Edwards Point.</li> <li>Require dedication of an easement for a nearshore California Coastal Trail.</li> <li>Support the County's Coastal Plan that identifies Edwards Point as a Coastal Park.</li> <li>Please do everything possible to acquire a nearshore California Coastal Park.</li> <li>Please do everything possible to acquire a nearshore California Coastal Trail and protect blufftop open space on Las Varas Ranch!</li> <li>MALANALANALANALANALANALANALANALANALANALA</li></ul>	Dear Chair Wolf and Board Members, I am concerned about the impacts of the Las Varas Ranch development on coastal	Print Jame UCSB Community of Residence	Please do everything possible to acquire a nearshore California Coastan near one protect blufftop open space on Las Varas Ranch! The cost is a beautiful place & Maring the trail will be tails	<ul> <li>alls and access. In expression and ensure that the project Environmental Impact Report is revised to fully address project impacts.</li> <li>Protect historic informal public coastal access to Edwards Point.</li> <li>Protect historic informal public coastal access to Edwards Point.</li> <li>Require dedication of an easement for a nearshore California Coastal Trail.</li> <li>Require dedication of an easement for a nearshore California a Coastal Plan that identifies Edwards Point as a Coastal Plan that Identifies Edwards Point Plan that Identifies Edwards Point Plan that Identifies Edwards Point Plan that Identifies Edwards Plan that Id</li></ul>	Signature MWDM Crawbard ISIA USIA	<ul> <li>Support your Planning Commission and ensure that the project impacts.</li> <li>Protect Report is revised to fully address project impacts.</li> <li>Protect historic informal public coastal access to Edwards Point.</li> <li>Require dedication of an easement for a nearshore California Coastal Trail.</li> <li>Support the County's Coastal Plan that identifies Edwards Point as a Coastal Park.</li> <li>Please do everything possible to acquire a nearshore California Coastal Trail and protect blufftop open space on Las Varas Ranch!</li> </ul>
Ms. Janet Wolf, Chair Santa Barbara County Board of Supervisors 123 East Anapamu Street Santa Barbara, CA 93101	Supporting the Galifornia Coastal Trail along the Gaviora Coast		Ms. Janet Wolf, Chair Santa Barbara County Board of Supervisors 123 East Anapamu Street Santa Barbara, CA 93101		<b>Board of Supervisors</b> 123 East Anapamu Street Santa Barbara, CA 93101	Ms. Janet Wolf, Chair Santa Barbara County
	· · · · · · · · · · · · · · · · · · ·				1	
۰. ۲		· · · · · · · · · · · · · · · · · · ·	•			•



	Vame Community of Residence	ture the second s		support the County's Coastal Plan that identifies Edwards Point as a Coastal Park. ase do everything possible to acquire a nearshore California Coastal Trail and tect bluffop open space on Las Varas Ranch!	Protect historic informal public coastal access to Edwards Point. Require dedication of an easement for a nearshore California Coastal Trail.	ils and access. I respectfully request that the Board of Supervisors: Support your Planning Commission and ensure that the project Environmental Impact Report is revised to fully address project impacts.	Print Name Print Name Continuity of Residence	Signature 1 Local margar	to me	Coastyl Access is jugertant	<ul> <li>Support the County's Coastain rain that mentiones contains rount as a Coastain rain.</li> <li>Please do everything possible to acquire a nearshore California Coastal Trail and protect blufftop open space on Las Varas Ranch!</li> </ul>	<ul> <li>Protect historic informal public coastal access to Edwards Point.</li> <li>Require dedication of an easement for a nearshore California Coastal Trail.</li> <li>Connort the Country's Coastal Plan that identifies Edwards Point as a Coastal Park</li> </ul>	<ul> <li>Support your Planning Commission and ensure that the project Environmental Impact Report is revised to fully address project impacts.</li> </ul>	I am concerned about the impacts of the Las Varas Ranch development on coastal trails and access. I respectfully request that the Board of Supervisors:		Print Name (Indy Montenear o Community of Residence	Chard in 1 1011 Brought	D DN .		Please do everything possible to acquire a nearshore California Coastal Trail and protect blufftop open space on Las Varas Ranch!	<ul> <li>Require dedication of an easement for a nearmore comorning course muni- support the County's Coastal Plan that identifies Edwards Point as a Coastal Park.</li> </ul>	<ul> <li>Protect historic informal public coastal access to Edwards Point.</li> </ul>	Impact Report is revised to fully address project impacts.
		123 East Anapamu Street Santa Barbara, CA 93101	wis. Janet Wolf, Chair Santa Barbara County Board of Supervisors			Gaviota Coast www.sbtrails.org		Santa Barbara, CA 93101	Board of Supervisors	- Santa Barbara County				California Coastal			Santa Barbara, CA 93101	Board of Supervisors 123 East Anapamu Street	Santa Barbara County	Mr Ispot Wolf Chair	3		
			<u>.</u>						······································				· · · · · · · · · · · · · · · · · · ·	<u></u>	·	, ,					у Э		
			•						·					· · · · · · · · · · · · · · · · · · ·		• • •		• •	۹.		•	:	
	<b>دی</b> ب													. *						•	J	· . ·	




. ·

Support the County's Coastal Plan that identifies Edwards Point as a Coastal Park. Support the County's Coastal Plan that identifies Edwards Point as a Coastal Irail and tase do everything possible to acquire a nearshore California Coastal Irail and
support are convergent to acquire a nearshore California Coastal Trail and tase do everything possible to acquire a nearshore California Coastal Trail and stare do everything open space on Las Varas Ranch!

	Signature	William		
	n Cone '	i Cirly	>	
	Communit			
l	in Carte			

Ms. Janet Wolf, Chair **Board of Supervisors** Santa Barbara County Santa Barbara, CA 93101 123 East Anapamu Street



- Protect historic informal public coastal access to Edwards Point.
- Require dedication of an easement for a nearshore California Coastal Trail.

Please do everything possible to acquire a nearshore California Coastal Trail and protect blufftop open space on Las Varas Ranch! Support the County's Coastal Plan that identifies Edwards Point as a Coastal Park.

Santa Barbara County Board of Supervisors

Santa Barbara, CA 93101 123 East Anapamu Street Ms. Janet Wolf, Chair

Mallory Santa Barbara Community of Residence

т алт сопсетпеи ароит the Impacts of the **Las varas Ranch** development on coasta trails and access. I respectfully request that the Board of Supervisors:

- Support your Planning Commission and ensure that the project Environmental Impact Report is revised to fully address project impacts.
- Protect historic informal public coastal access to Edwards Point
- Require dedication of an easement for a nearshore California Coastal Trail
- Please do everything possible to acquire a nearshore California Coastal Trail and protect blufftop open space on Las Varas Ranch! Support the County's Coastal Plan that identifies Edwards Point as a Coastal Park.

H

want coostal access!

Storey H. Olbon

Santa Barbara, CA 93101 123 East Anapamu Street

Stacey K. Ulson

SUO Community of 1

**Board of Supervisors** Santa Barbara County Ms. Janet Wolf, Chair

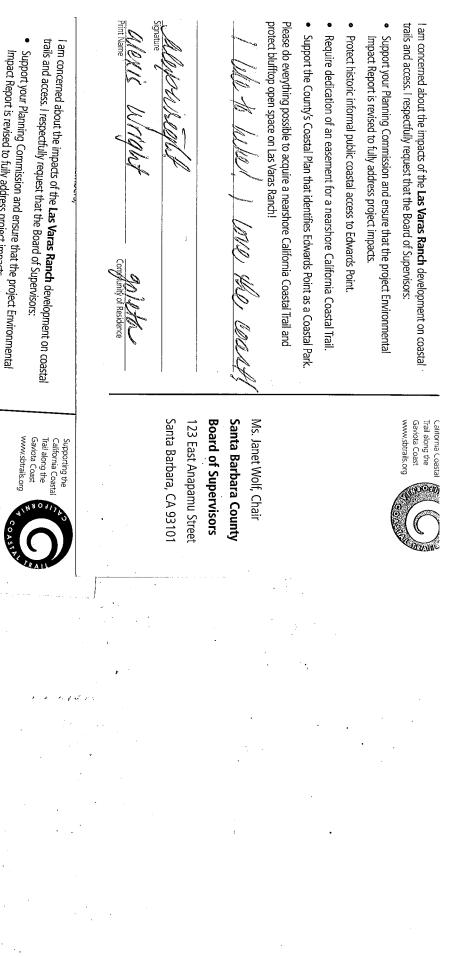
Protect historic informal public coastal access to Euv Please do everything possible to acquire a nearshore California Coastal Trail and protect blufftop open space on Las Varas Ranch! I am concerned about the impacts of the Las Varas Ranch development on coastal trails and access. I respectfully request that the Board of Supervisors: Dear Chair Wolf and Board Members, Do the Support the County's Coastal Plan that identifies Edwards Point as a Coastal Park. Require dedication of an easement for a nearshore California Coastal Trail. Protect historic informal public coastal access to Edwards Point. Support your Planning Commission and ensure that the project Environmental Impact Report is revised to fully address project impacts. Hung, I like to hages 5: Re <u>Lsla Vista</u> Community of Residence ting the nia Coas

**Board of Supervisors** Santa Barbara County Ms. Janet Wolf, Chair 123 East Anapamu Street

Santa Barbara, CA 93101

Require dedication of an easement for a nearshore California Coastal Trail.

<ul> <li>Support your Planning Commission and ensure that the project Environmental Impact Report is revised to fully address project Impacts.</li> <li>Protect historic informal public coastal access to Edwards Point.</li> <li>Require dedication of an easement for a nearshore California Coastal Trail.</li> <li>Support the County's Coastal Plan that identifies Edwards Point as a Coastal Plant open space on Las Varas Ranch!</li> <li>Unce the Marker Marker</li></ul>	<ul> <li>I am concerned about the Impacts on une Las voids voids in the Board of Supervisors:</li> <li>Support your Planning Commission and ensure that the project Environmental Impact Report is revised to fully address project impacts.</li> <li>Protect historic informal public coastal access to Edwards Point.</li> <li>Require dedication of an easement for a nearshore California Coastal Trail.</li> <li>Support the County's Coastal Plan that identifies Edwards Point as a Coastal Park.</li> <li>Please do everything possible to acquire a nearshore California Coastal Park.</li> <li>JUW AWC POWAA.</li> <li>JUW AWC POWAA.</li> <li>For Name</li> <li>Print Name</li> <li>Community of Residence</li> </ul>	Protect historic informal public coastal access to Edwards Point. Require dedication of an easement for a nearshore California Coastal Trail. Support the County's Coastal Plan that identifies Edwards Point as a Coastal Park. Please do everything possible to acquire a nearshore California Coastal Park. protect blufftop open space on Las Varas Ranch! Link H hite Link Guite Guit
Ms. Janet Wolf, Chair <b>Santa Barbara County</b> <b>Board of Supervisors</b> 123 East Anapamu Street Santa Barbara, CA 93101	Ms. Janet Wolf, Chair Santa Barbara County 123 East Anapamu Street Santa Barbara, CA 93101	Ms. Janet Wolf, Chair Santa Barbara County Board of Supervisors 123 East Anapamu Street Santa Barbara, CA 93101
5		
		2 2 2
ى ب	· · · ·	



• •

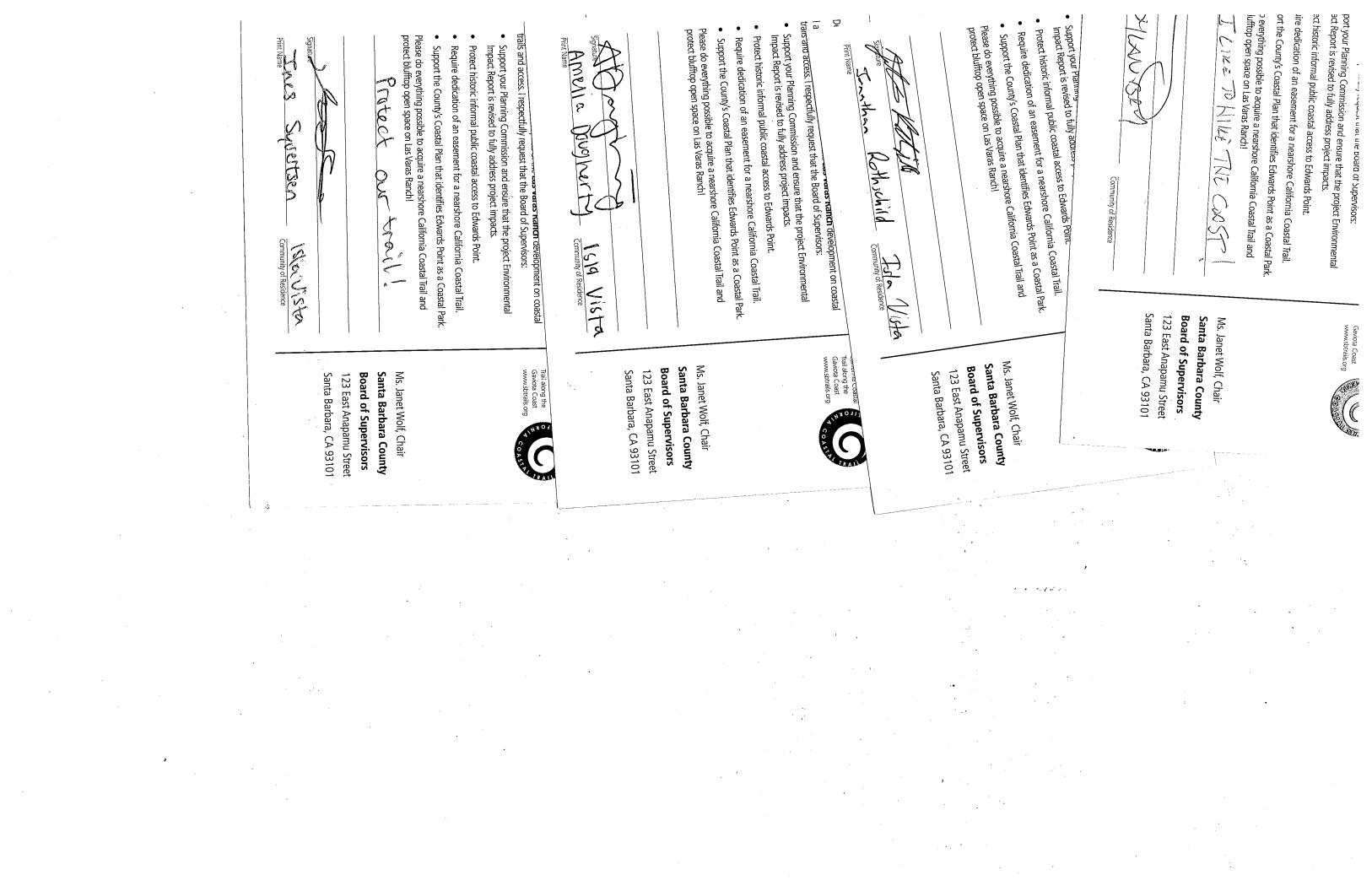
Signate Signat	<ul> <li>Protect historic informal public coastal access to Edwards Point.</li> <li>Require dedication of an easement for a nearshore California Coastal Trail.</li> <li>Support the County's Coastal Plan that identifies Edwards Point as a Coastal Park.</li> <li>Please do everything possible to acquire a nearshore California Coastal Trail and protect blufftop open space on Las Varas Ranch!</li> </ul>	<ul> <li>ualls and access rrespectivity request that the board or supervisors.</li> <li>Support your Planning Commission and ensure that the project Environmental Impact Report is revised to fully address project impacts.</li> </ul>	Signeture Signeture Cassandra Mancièni Isla Vista Phint Name	<ul> <li>Support the County's Coastal Plan that identifies Edwards Point as a Coastal Park.</li> <li>Please do everything possible to acquire a nearshore California Coastal Trail and protect blufftop open space on Las Varas Ranch!</li> </ul>	<ul> <li>Impact Report is revised to fully address project impacts.</li> <li>Protect historic informal public coastal access to Edwards Point.</li> <li>Require dedication of an easement for a nearshore California Coastal Trail.</li> </ul>	Print Name		Support the County's Coastal Plan that identifies Edwards Point as a Coastal Park. Please do everything possible to acquire a nearshore California Coastal Trail and protect blufftop open space on Las Varas Ranch!
<b>Board of Supervisors</b> 123 East Anapamu Street Santa Barbara, CA 93101	Ms. Janet Wolf, Chair Santa Barbara County	www.sbtrails.org	Santa Barbara, CA 93101	Ms. Janet Wolf, Chair Santa Barbara County Board of Supervisors			<b>Board of Supervisors</b> 123 East Anapamu Street Santa Barbara, CA 93101	Ms. Janet Wolf, Chair <sup>^</sup> Santa Barbara County
 \$	• • •	· · · · · · · · · · · · · · · · · · ·	· · ·			· ·		
		•	•	· · · · · · · · · · · · · · · · · · ·	•		ч. ч.	· · ·
					Υ.			•

· ·

Print Name Require dedication of an easement for a nearshore California Coastal Trail. • Protect historic informal public coastal access to Edwards Point. ٠ IS IMPORTANT TO MAINTAIN - HAR EAUTIN'S Board of Supervisors 15 IMPORTANT TO MAINTAIN - HAR EAUTIN'S Board of Supervisors 123 East Anapamu Street VATURAL DEAUTIN'S anta Barbara, CA 93101 Please do everything possible to acquire a nearshore California Coastal Trail and protect blufftop open space on Las Varas Ranch! I love the coustine and it Protect historic informal public coastal access to Edwards Point. I am concerned about the impacts of the Las Varas Ranch development on coastal trails and access. I respectfully request that the Board of Supervisors: Support your Planning Commission and ensure that the project Environmental Impact Report is revised to fully address project impacts. Support the County's Coastal Plan that identifies Edwards Point as a Coastal Park. Require dedication of an easement for a nearshore California Coastal Trail. Support your Planning Commission and ensure that the project Environmental Impact Report is revised to fully address project impacts. Mounth Community of Residence Irai along the Gaviota Coast www.sbtrails.org Ms. Janet Wolf, Chair 1 4 1.151

	<ul> <li>Support your Planning Commission and ensure that the project Environmental Impact Report is revised to fully address project impacts.</li> <li>Protect historic informal public coastal access to Edwards Point.</li> <li>Require dedication of an easement for a nearshore California Coastal Trail.</li> <li>Support the County's Coastal Plan that identifies Edwards Point as a Coastal Park.</li> <li>Please do everything possible to acquire a nearshore California Coastal Irail and please do everything possible to acquire a nearshore California Coastal Irail and protect blufftop open space on Las Varas Ranch!</li> <li>Signesure Rowing Rowing Community of Residence</li> </ul>	<ul> <li>Protect historic informal public coastal access to Edwards Point.</li> <li>Require dedication of an easement for a nearshore California Coastal Trail.</li> <li>Support the County's Coastal Plan that identifies Edwards Point as a Coastal Park.</li> <li>Please do everything possible to acquire a nearshore California Coastal Trail and protect blufftop open space on Las Varas Ranch!</li> <li>Tim (Hoo'SETNG: UCSB FOR SIS TEADUS AND THE BEACH!</li> <li>Signature</li> <li>Monusika Tuker</li> <li>Print Name</li> </ul>	Signature Signature Mirranda Miller-incarastan Print Name De De Support your Planning Commission and ensure that the project Environmental Impact Report is revised to fully address project impacts.	<ul> <li>Dear Chain www.</li> <li>I am concerned about the impacts of the Las Varas Ranch development on coorsectivity and access. I respectfully request that the Board of Supervisors: Impact access. I respectfully request that the Board of Supervisors. Impact Report your Planning Commission and ensure that the project Environmental Impact. Protect historic informal public coastal access to Edwards Point.</li> <li>Protect historic informal public coastal access to Edwards Point.</li> <li>Require dedication of an easement for a nearshore California Coastal Trail.</li> <li>Support the County's Coastal Plan that identifies Edwards Point as a Coastal Park.</li> <li>Support the County's Coastal Plan that identifies Edwards Point as a Coastal Plant Please do everything possible to acquire a nearshore California Coastal Trail and Please do everything possible to acquire a nearshore California Coastal Trail and Please do everything possible to acquire a nearshore California Coastal Trail and Please do everything possible to acquire a nearshore California Coastal Trail and Please do everything possible to acquire a nearshore California Coastal Trail and Please do everything possible to acquire a nearshore California Coastal Trail and Please do everything possible to acquire a nearshore California Coastal Trail and Please do everything possible to acquire a nearshore California Coastal Trail and Please do everything possible to acquire a nearshore California Coastal Trail and Please do everything possible to acquire a nearshore California Coastal Trail and Please do everything the tast that the tast that the protect Plant that the protect Plant that the protect Plant the County's Coastal Trail and Plant that the protect Plant that the plant that the</li></ul>	Signature Houldoon Rummer Print Name Consultations Community of Residence	<ul> <li>and access. I respectfully request that the Board of Supervisors:</li> <li>Support your Planning Commission and ensure that the project Environmental Impact Report is revised to fully address project impacts.</li> <li>Protect historic informal public coastal access to Edwards Point.</li> <li>Require dedication of an easement for a nearshore California Coastal Trail.</li> <li>Support the County's Coastal Plan that identifies Edwards Point as a Coastal Park.</li> <li>Please do everything possible to acquire a nearshore California Coastal Trail and protect blufftop open space on Las Varas Ranch!</li> </ul>
	Ms. Janet Wolf, Chair Santa Barbara County Board of Supervisors 123 East Anapamu Street Santa Barbara, CA 93101	Ms. Janet Wolf, Chair Santa Barbara County Board of Supervisors 123 East Anapamu Street Santa Barbara, CA 93101	Support Californ Trail aloi Gaviota	Ms. Janet Wolf, Chair Santa Barbara County Board of Supervisors 123 East Anapamu Street	Ms. Janet Wolf, Chair Santa Barbara County Board of Supervisors 123 East Anapamu Street Santa Barbara, CA 93101	Irail along the Gaviota Coast www.sbtrails.org
۵.						

Dear Chan www.	Finit Name Conductor	Kinhon ?		Please do everything possible to acquire a nearshore California Coastal Trail and protect blufftop open space on Las Varas Ranch!	<ul> <li>Require dedication of an easement for a nearshore California Coastal Trail.</li> <li>Support the County's Coastal Plan that identifies Edwards Point as a Coastal Park.</li> </ul>	<ul> <li>Protect historic informal public coastal access to Edwards Point.</li> </ul>	<ul> <li>Support your Planning Commission and ensure that the project Environmental Impact Report is raised to fully obtained and the project Environmental</li> </ul>	r ann voncenned access I respectfully required that the Board of Crown are the transforment on coastal
www.sbtrails.org	Santa Barbara, CA 93 101	Board of Supervisors 123 East Anapamu Street	Ms. Janet Wolf, Chair <b>Santa Barbara County</b>					Irail along the Gaviota Coast
 ۱۰۰۰ - ۲۰۰۰ ۱۰۰۰ - ۲۰۰۰ ۱۰۰۰ - ۲۰۰۰ ۱۰۰۰ - ۲۰۰۰		· · ·	· · · · · ·					
• • • • <b>•</b> • • • •			• • • •			•		



Impact Report is revised to fully address project impacts. Protect historic informal public coastal access to Edwards Point. Require dedication of an easement for a nearshore California Coastal Trail. Support the County's Coastal Plan that identifies Edwards Point as a Coastal Park. Please do everything possible to acquire a nearshore California Coastal Trail and protect blufftop open space on Las Varas Ranch! DeCQ USE <u>a costal Trail Wb w.ld Be an</u> Wan aring way to have accues to cur be autiful signature Sarah Haberfeld isla Vista Fint Name	Park as a ce	ark.
Ms. Janet Wolf, Chair <b>Santa Barbara County</b> <b>Board of Supervisors</b> 123 East Anapamu Street Santa Barbara, CA 93101	Ms. Janet Wolf, Chair Santa Barbara County Board of Supervisors J 23 East Anapamu Street Santa Barbara, CA 93101 Santa Barbara County Board of Supervisors 123 East Anapamu Street Santa Barbara, CA 93101	www.dbralls.org
ţ		
۰		

Aby Inu Please do everything possible to acquire a nearshore California Coastal Trail and protect blufftop open space on Las Varas Ranch! Protect historic informal public coastal access to Edwards Point. I am concerned about the impacts of the Las Varas Ranch development on coastal trails and access. I respectfully request that the Board of Supervisors: עבמו כוומוו אאטוו מוומ מטמומ ואופווומפוצ, Support the County's Coastal Plan that identifies Edwards Point as a Coastal Park. Require dedication of an easement for a nearshore California Coastal Trail. Support your Planning Commission and ensure that the project Environmental Impact Report is revised to fully address project impacts. d Board Members, Mande cille 15/W/JVA Community of Residence stal California Coas Trail along the Gaviota Coast 123 East Anapamu Street Santa Barbara, CA 93101 Santa Barbara County Board of Supervisors supporting the California Coastal Trail along the Gaviota Coast www.sbtrails.org Ms. Janet Wolf, Chair N NO JIT . . · · 1 6 1.1500 . .

Ms. Janet Wolf, Chair Santa Barbara County Board of Supervisors 123 East Anapamu Street Santa Barbara County Board of Supervisors 123 East Anapamu Street Santa Barbara, CA 93101 Ms. Janet Wolf, Chair Santa Barbara, CA 93101 Ms. Janet Wolf, Chair Santa Barbara, CA 93101	<ul> <li>Protect historic informal public coastal access to Edwards Point.</li> <li>Protect historic informal public coastal access to Edwards Point.</li> <li>Require dedication of an easement for a nearshore California Coastal Trail.</li> <li>Support the County's Coastal Plan that identifies Edwards Point as a Coastal Trail and protect bufftop open space on Las Varas Ranch!</li> <li><u>Flease do everything possible to acquire a nearshore California Coastal Trail and protect bufftop open space on Las Varas Ranch!</u></li> <li><u>Flease do everything to the high difference on Las Varas Ranch!</u></li> <li><u>Alific difference to the high difference on Las Varas Ranch!</u></li> <li><u>Flicture the high difference on Las Varas Ranch!</u></li> <li><u>Buildure the high difference on Las Varas Ranch!</u><!--</th--><th>Signature Landon Lanking Community of Residence</th><th><ul> <li>I am concerned about the impacts of the Las Varas Ranch development on coastal trails and access. I respectfully request that the Board of Supervisors: Impact Report your Planning Commission and ensure that the project Environmental Protect historic informal public coastal access to Edwards Point.</li> <li>Require dedication of an easement for a nearshore California Coastal Trail. Please do everything possible to acquire a nearshore California Coastal Park.</li> </ul></th><th>• Support the County's Coastal Plan that identifies Edwards Point as a Coastal Park. Please do everything possible to acquire a nearshore California Coastal Trail and protect bufftop open space on Las Varas Ranch! To Sussian ble development Signature Signature Pintr Name Pintr Name</th></li></ul>	Signature Landon Lanking Community of Residence	<ul> <li>I am concerned about the impacts of the Las Varas Ranch development on coastal trails and access. I respectfully request that the Board of Supervisors: Impact Report your Planning Commission and ensure that the project Environmental Protect historic informal public coastal access to Edwards Point.</li> <li>Require dedication of an easement for a nearshore California Coastal Trail. Please do everything possible to acquire a nearshore California Coastal Park.</li> </ul>	• Support the County's Coastal Plan that identifies Edwards Point as a Coastal Park. Please do everything possible to acquire a nearshore California Coastal Trail and protect bufftop open space on Las Varas Ranch! To Sussian ble development Signature Signature Pintr Name Pintr Name
	Ms. Janet Wolf, Chair Santa Barbara County Board of Supervisors 123 East Anapamu Street Santa Barbara, CA 93101	Ms. Janet Wolf, Chair Santa Barbara County Board of Supervisors 123 East Anapamu Street Santa Barbara, CA 93101	Supporting the California Costal Gaviota Cost Www.sbtrails.org	Ms. Janet Wolf, Chair Santa Barbara County Board of Supervisors 123 East Anapamu Street Santa Barbara, CA 93101

Sur rase do everything possible to acquire a nearshore California Coastal Trail and vtect blufftop open space on Las Varas Ranch! Support the County's Coastal Plan that identifies Edwards Point as a Coastal Park. Protect historic informal public coastal access to Edwards Point. Require dedication of an easement for a nearshore California Coastal Trail. R Support your Planning Commission and ensure that the project Environmental Impact Report is revised to fully address project impacts. ٠ ٠ Macine Medina anni Require dedication of an easement for a nearshore California Coastal Trail. Protect historic informal public coastal access to Edwards Point. Support your Planning Commission and ensure that the project Environmental Impact Report is revised to fully address project impacts. Junn Jup the 22.110 Et cuany rede Coast had Ista Vista Community of Residence pristing 123 East Anapamu Street Santa Barbara, CA 93101 Ms. Janet Wolf, Chair Santa Barbara County Board of Supervisors Gaviota Coast www.sbtrails.org TRAIL 1 1 1.151

• . •

year Chair Wolf and board wenteers am concerned about the impacts of the Las Varas Ranch development on coastal and access. I respectfully request that the Board of Supervisors: Impact Report your Planning Commission and ensure that the project Environmental Impact Report is revised to fully address project impacts. Protect historic informal public coastal access to Edwards Point. Require dedication of an easement for a nearshore California Coastal Irail. Support the County's Coastal Plan that identifies Edwards Point as a Coastal Plant. Support the County's Coastal Plan that identifies Edwards Point as a Coastal Plant. Prease do everything possible to acquire a nearshore California Coastal Irail and Please do everything possible to acquire a nearshore California Coastal Plant. Support builtitop open space on Las Varas Ranch! Support builtitop open space on Las Varas Ranch! Support Nume A Chart Activity of Residence Print: Name	<ul> <li>Fails and access. I respectfully request that the Board of Supervisors:</li> <li>Support your Planning Commission and ensure that the project Environmental Impact Report is revised to fully address project Impacts.</li> <li>Protect historic informal public coastal access to Edwards Point.</li> <li>Require dedication of an easement for a nearshore California Coastal Trail.</li> <li>Support the County's Coastal Plan that identifies Edwards Point as a Coastal Park.</li> <li>Please do everything possible to acquire a nearshore California Coastal Trail and protect bluffop open space on Las Varas Ranch!</li> <li>Wuduud J. Cuesowa!</li> <li>Wichael Torbah ' Inc. Vista Community of Residence</li> </ul>	<ul> <li>Support your Planning Commission and ensure that the project Environmental Impact Report is revised to fully address project Impacts.</li> <li>Protect historic informal public coastal access to Edwards Point.</li> <li>Require dedication of an easement for a nearshore California Coastal Trail.</li> <li>Support the County's Coastal Plan that identifies Edwards Point as a Coastal Park.</li> <li>Please do everything possible to acquire a nearshore California Coastal Trail and protect blufftop open space on Las Varas Ranch!</li> <li>Contract Dufftop open space on Las Varas Ranch!</li> <li>Community Graster Coastal Variant Vari</li></ul>
Gaviota Coast www.sbtrails.org Ms. Janet Wolf, Chair Santa Barbara County 123 East Anapamu Street Santa Barbara, CA 93101	Ms. Janet Wolf, Chair Santa Barbara County Board of Supervisors 123 East Anapamu Street Santa Barbara, CA 93101	Ms. Janet Wolf, Chair <b>Santa Barbara County</b> <b>Board of Supervisors</b> 123 East Anapamu Street Santa Barbara, CA 93101
د. 	·	

-

<ul> <li>Protect historic informal public coastal access to Edwards Point.</li> </ul>	<ul> <li>Support your Planning Commission and ensure that the project Environmental Impact Report is revised to fully address project impacts.</li> </ul>	trails and access. I respectfully request that the Board of Supervisors:		Print Name Community of Residence	Ogen May			live rebore walks	protect blufftop open space on Las Varas Ranch!	Please do evenything possible to acquire a nearshore California Coastal Trail and	<ul> <li>Support the County's Coastal Plan that identifies Edwards Point as a Coastal Park.</li> </ul>	<ul> <li>Require dedication of an easement for a nearshore California Coastal Trail.</li> </ul>	<ul> <li>Protect historic informal public coastal access to Edwards Point.</li> </ul>	<ul> <li>Support your Planning Commission and ensure that the project Environmental Impact Report is revised to fully address project impacts.</li> </ul>	1 am concerned about the impacts of the Las Varas Ranch development on coastal trails and access. I respectfully request that the Board of Supervisors:	Dear Chair Wolf and Board Members,
		Irair along the Gaviota Coast			Santa Barbara, CA 93101	123 East Anapamu Street	Board of Supervisors	Santa Barbara County	Ms. Janet Wolf, Chair						Gawint Cost www.sbtrails.org	California Coastal
			 				- ·				.'. 1					
•				· · · ·							÷					
•				<b>r</b> .							·	<b>,</b>				
		1 * *.	1515												ć ,	
			•													
		·	••												•	
•																
								1					•			

. •. •

đ I am concerned about the impacts of the Las varas manner was to a law the board of Supervisors: trails and access. I respectfully request that the Board of Supervisors. Support the County's Coastal Plan that identifies Edwards Point as a Coastal Park.
 Please do everything possible to acquire a nearshore California Coastal Trail and protect blufftop open space on Las Varas Ranch! Please do everything possible to acquire a nearshore California Coastal Trail and protect blufftop open space on Las Varas Ranch! Require dedication of an easement for a nearshore California Coastal Trail. peautitul. I would like to see it be Protect historic informal public coastal access to Edwards Point. Require dedication of an easement for a nearshore California Coastal Trail. Impact Report is revised to fully address project impacts. Please do everything possible to acquire a nearshore California Coastal Trail and protect blufftop open space on Las Varas Ranch! Michael Fanelli Protect historic informal public coastal access to Edwards Point. Support your Planning Commission and ensure that the project Environmental Impact Report is revised to fully address project impacts. Print Name oppressate our coastline! This area looks preathtakingly Sign Support the County's Coastal Plan that identifies Edwards Point as a Coastal Park. Please respect our right to Mize D. Jamle Support the County's Coastal Plan that identifies Edwards Point as a Coastal Park. Require dedication of an easement for a nearshore California Coastal Trail. producer (abuda P Ryan Community of Residence Community of Residence Community of Residence S Ms. Janet Wolf, Chair Santa Barbara County **Board of Supervisors** Santa Barbara, CA 93101 123 East Anapamu Street 123 East Anapamu Street Santa Barbara, CA 93101 Santa Barbara County Ms. Janet Wolf, Chair Santa Barbara, CA 93101 **Board of Supervisors** Santa Barbara County Ms. Janet Wolf, Chair **Board of Supervisors** 123 East Anapamu Street

. • . •

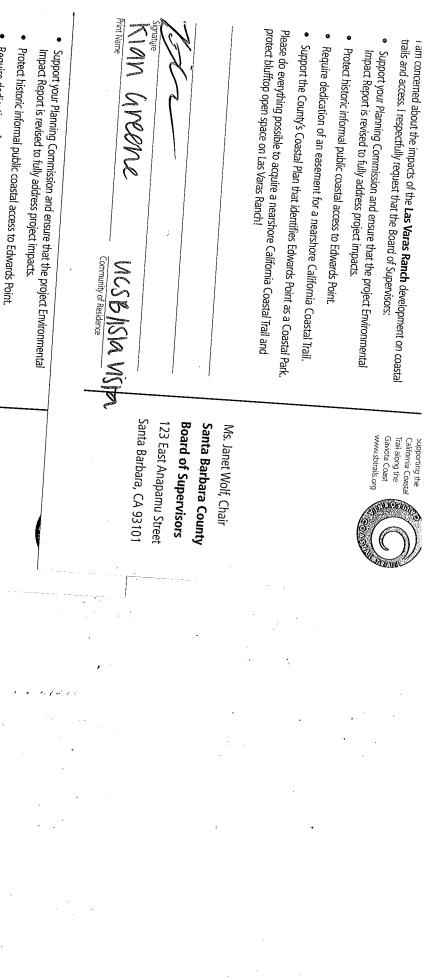
Protect historic informal public coastal access to Edwards Point.

I am concerned about the impacts of the Las Varas Kanch Versidence trails and access. I respectfully request that the Board of Supervisors: • Support your Planning Commission and ensure that the project Environmental Impact Report is revised to fully address project impacts.	Signature Ryan Linhert and Constants	<ul> <li>Support the County's Coastal Plan that identifies Edwards Point as a Coastal Park.</li> <li>Please do everything possible to acquire a nearshore California Coastal Trail and protect blufftop open space on Las Varas Ranch!</li> </ul>	<ul> <li>I am concerned about the impacts of the Las Varas Ranch development on coastal trails and access. I respectfully request that the Board of Supervisors:</li> <li>Support your Planning Commission and ensure that the project Environmental Impact Report is revised to fully address project impacts.</li> <li>Protect historic informal public coastal access to Edwards Point.</li> <li>Require dedication of an easement for a nearshore California Coastal Trail</li> </ul>
www.sbtraik.org	Santa Barbara County Board of Supervisors 123 East Anapamu Street Santa Barbara, CA 93101	Ms. Janet Wolf, Chair	Cellurina Coasta Trail along the Gaviota Coast www.sbtrails.org
· · · · · · · · · · · · · · · · · · ·			
			•
	1		
		•	
		. <u>.</u>	

	<ul> <li>Support the County's Coastal Plan that identifies Edwards Point as a Coastal Park.</li> <li>Please do everything possible to acquire a nearshore California Coastal Trail and protect blufftop open space on Las Varas Ranch!</li> <li>W. J. L. L.</li></ul>	INDUCC       UESTERMAN       Ms. Janet Wolf, Chair         214       HillView       Dri Ve       Goleta       Santa Barbara County         Sonaue       Sonta Barbara County       Board of Supervisors       123 East Anapamu Street         Auborau       Community of Residence       Santa Barbara, CA 93101         Support your Pranung community of Residence       Community of Residence       Santa Barbara, CA 93101         Support s revised to fully address project impacts.       Protect historic informal public coastal access to Edwards Point.       Renuire dedication of an accompart for a postphoro California Content Tail	fully Com I to t pub astal	Print Name	<ul> <li>Impact Report is revised to fully address project impacts.</li> <li>Protect historic informal public coastal access to Edwards Point.</li> <li>Require dedication of an easement for a nearshore California Coastal Trail.</li> <li>Support the County's Coastal Plan that identifies Edwards Point as a Coastal Park.</li> <li>Please do everything possible to acquire a nearshore California Coastal Trail and protect blufftop open space on Las Varas Ranch!</li> </ul>
·	\$				
. نه					

Im Amber Ready Please do everything possible to acquire a nearshore California Coastal Trail and protect blufftop open space on Las Varas Ranch! Autop to make this happen. Support the County's Coastal Plan that identifies Edwards Point as a Coastal Park. Require dedication of an easement for a nearshore California Coastal Trail. Protect historic informal public coastal access to Edwards Point. Support your Planning Commission and ensure that the project Environmental Impact Report is revised to fully address project impacts. <sup>1</sup> am concerned about the impacts of the **Las Varas Ranch** development on coastal trails and access. I respectfully request that the Board of Supervisors: Thank you so much By your effects Support your Plan Tam concerned above that the Board of Super-trails and access. I respectfully request that the Board of Superthe s ירווואבוצ, ISIA Vista Community of Residence Santa Barbara County Board of Supervisors Santa Barbara, CA 93101 123 East Anapamu Street Ms. Janet Wolf, Chair -----4 1. 1 at 1.5 • .

• . •



	Signature Paris Fictor Dicez Print Name Community of Residence		<ul> <li>Protect historic involution power comment for a nearshore California Coastal Trail.</li> <li>Require dedication of an easement for a nearshore California Coastal Park.</li> <li>Support the County's Coastal Plan that identifies Edwards Point as a Coastal Park.</li> <li>Please do everything possible to acquire a nearshore California Coastal Trail and protect blufftop open space on Las Varas Ranch!</li> </ul>	<ul> <li>I am concerned about the impacts of the Las Varas Kanch development on coaster trails and access. I respectfully request that the Board of Supervisors: trails and access. I respectfully request that the ensure that the project Environmental</li> <li>Support your Planning Commission and ensure that the project Environmental Impact Report is revised to fully address project impacts.</li> </ul>	Signature ()))))))))) ())))))) ())))))) Print Name Print Name ())))))))) ()))))) ()))))))))))))))	• Support the County's Coastal Plan that identifies Edwards Point as a Coastal Park. Please do everything possible to acquire a nearshore California Coastal Trail and protect blufftop open space on Las Varias Ranch! DON 1 + DOCL Neg Coastal Trail and Coastal	<ul> <li>trails and access. I respectfully request that the Board of Supervisors:</li> <li>Support your Planning Commission and ensure that the project Environmental Impact Report is revised to fully address project impacts.</li> <li>Protect historic informal public coastal access to Edwards Point.</li> <li>Require dedication of an easement for a nearshore California Coastal Trail.</li> </ul>	Christopher Berry Isle Viste Phristopher Berry Community of Residence Phrint Name		tect blufftop open space on Las Varas Ranch!	Impact Report is revised to July available Protect historic informal public coastal access to Edwards Point. Protect historic informal public coastal access to Edwards Point. Require dedication of an easement for a nearshore California Coastal Trail. Support the County's Coastal Plan that identifies Edwards Point as a Coastal Park.	r concerned access. I respectfully request that the Board of Supervisors. s and access. I respectfully request that the Board of Supervisors. Support your Planning Commission and ensure that the project Environmental	Re Lauren Dykmann Coleta me Cauren Dykman Community of Residence	ease leave the beauty public!	equire dedication of an easement for a nearshore California Coastal Trail. Ipport the County's Coastal Plan that identifies Edwards Point as a Coastal Park. e do everything possible to acquire a nearshore California Coastal Trail and t blufftop open space on Las Varas Ranch!	concerned about the impacts of the Las Varas Ranch development on coastal and access. I respectfully request that the Board of Supervisors: upport your Planning Commission and ensure that the project Environmental spact Report is revised to fully address project impacts. otect historic informal public coastal access to Edwards Point.
		<b>Board of Supervisors</b> 123 East Anapamu Street Santa Barbara, CA 93101	Ms. Janet Wolf, Chair Santa Barbara County	Gaviota Coast www.sbtrails.org 7 co.As.t.	123 East Anapamu Street Santa Barbara, CA 93101	Ms. Janet Wolf, Chair Santa Barbara County Board of Supervisors	www.sbrails.org		123 East Anapamu Street Santa Barbara, CA 93101	Ms. Janet Wolf, Chair Santa Barbara County Board of Supervisors			123 East Anapamu Street Santa Barbara, CA 93101	Ms. Janet Wolf, Chair Santa Barbara County Board of Supervisors		Trail along the Gaviota Coast www.sbtrails.org
		3							] ~ .							
								• • •	• • <sup>- 1</sup> •							
۵											•					
	· ·							• • •	• •	· · · ·					•	
										· · ·	· .					

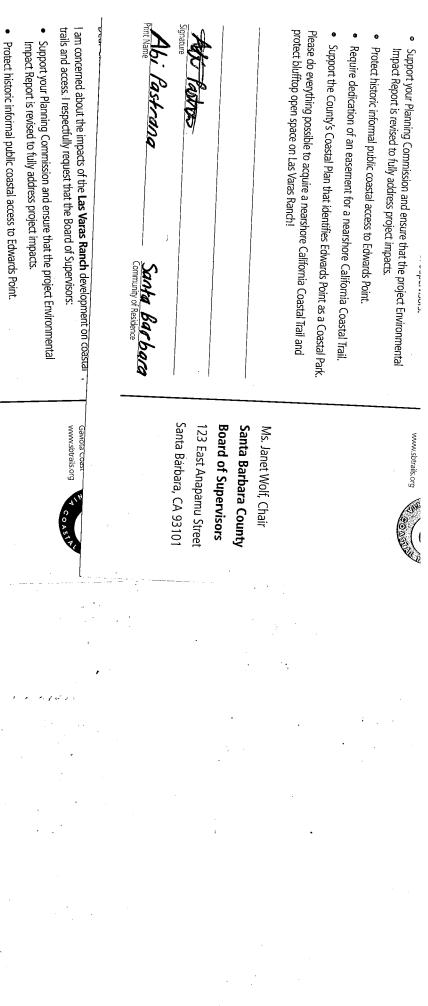
rconcenned access. I respectfully request that the Board of Supervisors. s and access. I respectfully request that the Board of Supervisors. Support your Planning Commission and ensure that the project Environmental Impact Report is revised to fully address project impacts.	March Dykman Goleta	Lauren Dyrmen	ease leave the beauty public!	<ul> <li>Point as a Coastal Plan that Identifies Edwards Point as a Coastal Park.</li> <li>do everything possible to acquire a nearshore California Coastal Trail and t blufftop open space on Las Varas Ranch!</li> </ul>	equire dedication of an easement for a nearshore California Coastal Trail.	upport your Planning Commission and ensure that the project Environmental spact Report is revised to fully address project impacts. otect historic informal public coastal access to Edwards Point.	concerned about the impacts of the Las Varas Ranch development on coastal and access. I respectfully request that the Board of Supervisors:
		123 East Anapamu Street Santa Barbara, CA 93101	Ms. Janet Wolf, Chair Santa Barbara County Board of Supervisors				Trail along the Gaviota Coast www.sbtrails.org
· · · · · · · · · · · · · · · · · · ·							

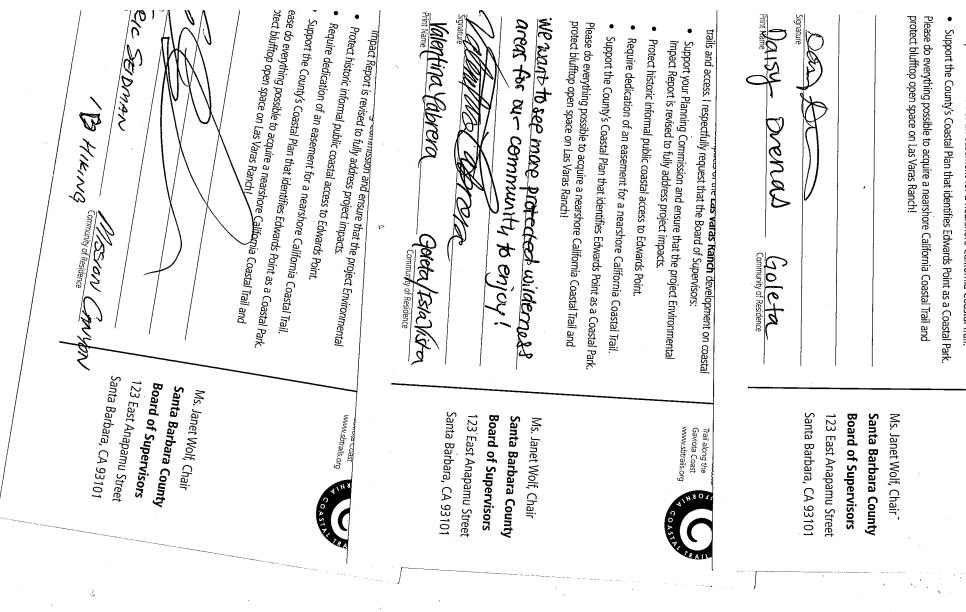
	123 East Anapamu Street Santa Barbara, CA 93101	Mars Constant of the
	Ms. Janet Wolf, Chair Santa Barbara County	<ul> <li>trails and access. I responsely</li> <li>Support your Planning Commission and ensure that the project Environmental Impact Report is revised to fully address project impacts.</li> <li>Protect historic informal public coastal access to Edwards Point.</li> <li>Require dedication of an easement for a nearshore California Coastal Trail.</li> <li>Support the Counity's Coastal Plan that identifies Edwards Point as a Coastal Park.</li> <li>Support the Counity's Coastal Plan that identifies Edwards Point as a Coastal Park.</li> <li>Please do everything possible to acquire a nearshore California Coastal Trail and Please do everything possible to acquire a nearshore California Coastal Trail and</li> </ul>
		R
	1,1,2,2,4,4,4,4	Print Name Welch Community of Residence
· ·	Santa Barbara, CA 93101	Signature Welch
	Board of Supervisors	
	Ms. Janet Wolf, Chair	Please do everything possible to acquire a nearshore California Coastal Trail and protect blufftop open space on Las Varas Ranch!
		<ul> <li>Require dedication of an easement for a nearshore California Coastal Trail.</li> <li>Support the County's Coastal Plan that identifies Edwards Point as a Coastal Park.</li> </ul>
	• .	<ul> <li>Protect historic informal public coastal access to Edwards Point.</li> </ul>
·		<ul> <li>Support your Planning Commission and ensure that the project Environmental Impact Report is revised to fully address project impacts.</li> </ul>
, ,		
<u>.</u>		Print Name Vanica Flores Isla Vista, CA
	Santa Barbara, CA 93101	y my flag
	Board of Supervisors	
	Ms. Janet Wolf, Chair Santa Barbara County	, און איז
		Please do everything possible to acquire a nearshore California Coastal Trail and
		<ul> <li>Require dedication of an easement, for a measure comorne concerns a coastal Park.</li> <li>Support the County's Coastal Plan that identifies Edwards Point as a Coastal Park.</li> </ul>
,		<ul> <li>Protect historic informal public coastal access to Edwards Point.</li> </ul>

Baby Londovade

Schow Uista, CA

-3-





Trails and access. I respectfully request that the Board of Supervisors:	<ul> <li>Support your Planning Commission and ensure that the project Environmental Impact Report is revised to fully address project impacts.</li> <li>Protect historic informal public coastal access to Edwards Point.</li> <li>Require dedication of an easement for a nearshore California Coastal Trail.</li> <li>Support the County's Coastal Plan that identifies Edwards Point as a Coastal Park.</li> <li>Please do everything possible to acquire a nearshore California Coastal Trail and protect blufftop open space on Las Varas Ranch!</li> </ul>	
www.sbtails.org	Ms. Janet Wolf, Chair Santa Barbara County Board of Supervisors 123 East Anapamu Street Santa Barbara, CA 93101	
· · · / · · ·		

Signature Elina Mellberg Coleta Print Name Community of Residence	protect blufftop open space on Las Varas Ranch!	<ul> <li>Support your Planning Commission and ensure that the project Environmental Impact Report is revised to fully address project impacts.</li> <li>Protect historic informal public coastal access to Edwards Point.</li> <li>Require dedication of an easement for a nearshore California Coastal Trail.</li> <li>Support the County's Coastal Plan that identifies Edwards Point as a Coastal Park.</li> </ul>	Dear Chair Wolf and Board Members, I am concerned about the impacts of the Las Varas Ranch development on coastal trails and access. I respectfully request that the Board of Supervisors:	TEV-YUAN GOUETA Print Name KAO-港でマリーていAN Community of Residence	Signature	Please do everything possible to acquire a nearshore California Coastal Trail and protect blufftop open space on Las Varas Ranch!	<ul> <li>Protect historic informal public coastal access to Edwards Point.</li> <li>Require dedication of an easement for a nearshore California Coastal Trail.</li> <li>Support the Country's Coastal Day that identifies Educate Data Data.</li> </ul>	<ul> <li>Support your Planning Commission and ensure that the project Environmental Impact Report is revised to fully address project impacts.</li> </ul>	I am concerned about the impacts of the Las Varas Ranch development on coastal trails and access. I respectfully request that the Board of Supervisors:	Dear Chair Wolf and Board Members,
	Ms. Janet Wolf, Chair Santa Barbara County Board of Supervisors 123 East Anapamu Street Santa Barbara, CA 93101		Supporting the California Coastal Trail along the Gavida Coast www.sbtrails.org		Ms. Janet Wolf, Chair Santa Barbara County Board of Supervisors 123 East Anapamu Street Santa Barbara, CA 93101				Trail along the Gaviota Coast	Supporting the California Coastal
Mile Mathesen Santa Barbara	riease do everything possible to acquire a nearshore California Coastal Irail and protect blufftop open space on Las Varas Ranch!	<ul> <li>Support your Planning Commission and ensure that the project Environmental Impact Report is revised to fully address project impacts.</li> <li>Protect historic informal public coastal access to Edwards Point.</li> <li>Require dedication of an easement for a nearshore California Coastal Trail.</li> <li>Support the County's Coastal Plan that identifies Edwards Point as a Coastal Park.</li> </ul>	Dear Chair Wolf and Board Members, I am concerned about the impacts of the Las Varas Ranch development on coastal trails and access. I respectfully request that the Board of Supervisors:	Maximilian Winter Santa Barbaro	N. W. Mufo	<ul> <li>Support the County's Coastal Plan that identifies Edwards Point as a Coastal Park.</li> <li>Please do everything possible to acquire a nearshore California Coastal Trail and protect blufftop open space on Las Varas Ranch!</li> </ul>	<ul> <li>Protect historic informal public coastal access to Edwards Point.</li> <li>Require dedication of an easement for a nearshore California Coastal Trail.</li> </ul>	<ul> <li>Support your Planning Commission and ensure that the project Environmental Impact Report is revised to fully address project impacts.</li> </ul>	I am concerned about the impacts of the Las Varas Ranch development on coastal trails and access. I respectfully request that the Board of Supervisors:	Dear Chair Wolf and Board Members,
	Ms. Jan <b>Santa</b> Board 123 Ea:		Supporting California ( Trail along Gaviota Cc	~	Ms. Jan Santa Board 123 Ea: Santa E				California ( Trail along Gaviota Cc www.sbtra	Supporting

<ul> <li>I am concerned about the impacts of the Las Varas Ranch development on coastal trails and access. I respectfully request that the Board of Supervisors:</li> <li>Support your Planning Commission and ensure that the project Environmental Impact Report is revised to fully address project impacts.</li> <li>Protect historic informal public coastal access to Edwards Point.</li> <li>Require dedication of an easement for a nearshore California Coastal Trail.</li> <li>Support the County's Coastal Plan that identifies Edwards Point as a Coastal Park.</li> <li>Please do everything possible to acquire a nearshore California Coastal Trail and protect blufftop open space on Las Varas Ranch!</li> </ul>	<ul> <li>Dear Chair Wolf and Board Members,</li> <li>Iam concerned about the impacts of the Las Varas Ranch development on coastal trails and access. I respectfully request that the Board of Supervisors:</li> <li>Support your Planning Commission and ensure that the project Environmental Impact Report is revised to fully address project impacts.</li> <li>Protect historic informal public coastal access to Edwards Point.</li> <li>Require dedication of an easement for a nearshore California Coastal Trail.</li> <li>Support the County's Coastal Plan that identifies Edwards Point as a Coastal Park.</li> <li>Please do everything possible to acquire a nearshore California Coastal Trail and protect blufftop open space on Las Varas Ranch!</li> </ul>
California Coast Trail along the Gavicus Coast www.sbtrails.org MS. Janet Wolf, Chair Santa Barbara County Board of Supervisors 123 East Anapamu Street Santa Barbara, CA 93101	Supporting the Galifornia Coastal Trail along the Gavicuta Coasta www.sbtrails.org MS. Janet Wolf, Chair Santa Barbara County Board of Supervisors 123 East Anapamu Street Santa Barbara, CA 93101
<ul> <li>Dear Chair Wolf and Board Members,</li> <li>Iam concerned about the impacts of the Las Varas Ranch development on coastal trails and access. I respectfully request that the Board of Supervisors:</li> <li>Support your Planning Commission and ensure that the project Environmental Impact Report is revised to fully address project impacts.</li> <li>Protect historic informal public coastal access to Edwards Point.</li> <li>Require dedication of an easement for a nearshore California Coastal Trail.</li> <li>Support the County's Coastal Plan that identifies Edwards Point as a Coastal Park.</li> <li>Please do everything possible to acquire a nearshore California Coastal Trail and protect blufftop open space on Las Varas Ranch!</li> </ul>	<ul> <li>Dear Chair Wolf and Board Members,</li> <li>Iam concerned about the impacts of the Las Varas Ranch development on coastal trails and access. I respectfully request that the Board of Supervisors:</li> <li>Protect Nistoric informal public coastal access to Edwards Point.</li> <li>Require dedication of an easement for a nearshore California Coastal Trail.</li> <li>Support the County's Coastal Plan that identifies Edwards Point as a Coastal Park.</li> <li>Please do everything possible to acquire a nearshore California Coastal Trail and protect blufftop open space on Las Varas Ranch!</li> </ul>
California Trail along Gaviota Cu www.sbtri <b>Santa</b> <b>Board</b> 123 Ea Santa [	Supporting California C Trail along t Gaviota Co www.sbtra Board 123 Eas Santa B

Signature Signature Hysisten Finit Jame Scunta Bourbourg Community of Residence	<ul> <li>Protect historic informal public coastal access to Edwards Point.</li> <li>Protect historic informal public coastal access to Edwards Point.</li> <li>Require dedication of an easement for a nearshore California Coastal Trail.</li> <li>Support the County's Coastal Plan that identifies Edwards Point as a Coastal Park.</li> <li>Please do everything possible to acquire a nearshore California Coastal Trail and protect blufftop open space on Las Varas Ranch!</li> </ul>	1 development on coastal pervisors: project Environmental	Andreas Bratnes Andreas Bratnes Goldes Andreas Bratnes Goldes		lease do everything possible to acquire a nearshore California Coastal Trail and rotect blufftop open space on Las Varas Ranch!		<ul> <li>Support your Planning Commission and ensure that the project Environmental Impact Report is revised to fully address project impacts.</li> <li>Protect historic informal public coastal access to Edwards Doint</li> </ul>	stal	2
Santa Barbara, CA 93101	Ms. Janet Wolf, Chair Santa Barbara County Board of Supervisors 123 East Anapamu Street	Supporting the California Coastal Trail along the Gaviota Coast www.sbtrails.org	Santa Barbara, CA 93101	MS. Janet Wolf, Chair Santa Barbara County Board of Supervisors				Trail along the o Gaviota Coast www.sbtrails.org 7 Co A Salary	Supporting the California Coastal
Signature, MARTINA MAGUTTI GOLETA Print Name Community of Residence	<ul> <li>Impact Report is revised to fully address project impacts.</li> <li>Protect historic informal public coastal access to Edwards Point.</li> <li>Require dedication of an easement for a nearshore California Coastal Trail.</li> <li>Support the County's Coastal Plan that identifies Edwards Point as a Coastal Park.</li> <li>Please do everything possible to acquire a nearshore California Coastal Trail and protect blufftop open space on Las Varas Ranch!</li> </ul>	<ul> <li>Dear Chair Wolf and Board Members,</li> <li>I am concerned about the impacts of the Las Varas Ranch development on coastal trails and access. I respectfully request that the Board of Supervisors:</li> <li>Support your Planning Commission and ensure that the project Environmental</li> </ul>	Signature THCLIEHOCJEIMCO SB Phint Name	please of thanks.	<ul> <li>Support the County's Coastal Plan that Identifies Edwards Point as a Coastal Park.</li> <li>Please do everything possible to acquire a nearshore California Coastal Trail and protect blufftop open space on Las Varas Ranch!</li> </ul>	<ul> <li>Require dedication of an easement for a nearshore California Coastal Trail.</li> </ul>	<ul> <li>Support your Planning Commission and ensure that the project Environmental Impact Report is revised to fully address project impacts.</li> </ul>	I am concerned about the impacts of the Las Varas Ranch development on coastal trails and access. I respectfully request that the Board of Supervisors:	Dear Chair Wolf and Board Members,
Santa B	Ms. Jan Santa I Board	Supportin <u>c</u> California ( Trail along Gaviota Cc www.sbtra	 Santa I	Ms. Jar Santa Board				Trail along Gaviota C www.sbtr	Supportin California

<ul> <li>Dear Chair Wolf and Board Members,</li> <li>Iam concerned about the impacts of the Las Varas Ranch development on coastal trails and access. I respectfully request that the Board of Supervisors:</li> <li>Protect historic informal public coastal access to Edwards Point.</li> <li>Require dedication of an easement for a nearshore California Coastal Trail.</li> <li>Support the County's Coastal Plan that identifies Edwards Point as a Coastal Park.</li> <li>Please do everything possible to acquire a nearshore California Coastal Trail and protect blufftop open space on Las Varas Ranch!</li> </ul>	<ul> <li>Dear Chair Wolf and Board Members,</li> <li>Iam concerned about the impacts of the Las Varas Ranch development on coastal trails and access. I respectfully request that the Board of Supervisors:</li> <li>Protect historic informal public coastal access to Edwards Point.</li> <li>Require dedication of an easement for a nearshore California Coastal Trail.</li> <li>Support the County's Coastal Plan that identifies Edwards Point as a Coastal Trail and protect bluffop open space on Las Varas Ranch!</li> <li>Signature</li> <li>Signature</li> <li>Saki Veda</li> <li>Camping or the count of the acquire dedication of an easement for a nearshore California Coastal Trail and protect bluffop open space on Las Varas Ranch!</li> </ul>
Supporting the	Supporting the
California Coastal	California Coastal
Trail along the	Trail along the
Gaviota Coast	Gavicta Coast
www.sbtrails.org	www.sbtrails.org
Ms. Janet Wolf, Chair	Ms. Janet Wolf, Chair
Santa Barbara County	Santa Barbara County
Board of Supervisors	Board of Supervisors
123 East Anapamu Street	123 East Anapamu Street
Santa Barbara, CA 93101	Santa Barbara, CA 93101
<ul> <li>Dear Chair Wolf and Board Members,</li> <li>Iam concerned about the impacts of the Las Varas Ranch development on coastal trails and access. I respectfully request that the Board of Supervisors:</li> <li>Support your Planning Commission and ensure that the project Environmental Impact Report is revised to fully address project impacts.</li> <li>Protect historic informal public coastal access to Edwards Point.</li> <li>Require dedication of an easement for a nearshore California Coastal Trail.</li> <li>Support the County's Coastal Plan that identifies Edwards Point as a Coastal Park.</li> <li>Please do everything possible to acquire a nearshore California Coastal Trail and protect blufftop open space on Las Varas Ranch!</li> </ul>	<ul> <li>Dear Chair Wolf and Board Members,</li> <li>Iam concerned about the impacts of the Las Varas Ranch development on coastal trails and access. I respectfully request that the Board of Supervisors:</li> <li>Support your Planning Commission and ensure that the project Environmental Impact Report is revised to fully address project impacts.</li> <li>Protect historic informal public coastal access to Edwards Point.</li> <li>Require dedication of an easement for a nearshore California Coastal Trail.</li> <li>Support the County's Coastal Plan that identifies Edwards Point as a Coastal Park.</li> <li>Please do everything possible to acquire a nearshore California Coastal Trail and protect blufftop open space on Las Varas Ranch!</li> </ul>
Supportin	Supporting
California	California (
Trail along	Trail along)
Gaviota C	Gaviota Cc
vwww.sbtr	www.sbtra
<b>Ms. Jat</b>	<b>Santa</b>
<b>Santa</b>	<b>Board</b>
123 Ea	123 Ea:
Santa	Santa B

Community of Residence Board of Supervisors 123 East Anapamu Street Santa Barbara, CA 93101	<ul> <li>Protect historic informal public coastal access to Edwards Point.</li> <li>Require dedication of an easement for a nearshore California Coastal Trail.</li> <li>Support the County's Coastal Plan that identifies Edwards Point as a Coastal Park.</li> <li>Please do everything possible to acquire a nearshore California Coastal Trail and protect blufftop open space on Las Varas Ranch!</li> <li>Ms. Janet Wolf, Chair</li> <li>Ms. Janet Wolf, Chair</li> </ul>	Dear Chair Wolf and Board Members, I am concerned about the impacts of the Las Varas Ranch development on coastal trails and access. I respectfully request that the Board of Supervisors: • Support your Planning Commission and ensure that the project Environmental	Board of Supervisors 123 East Anapamu Street Santa Barbara, CA 93101 Community of Residence	<ul> <li>Impact Report is revised to fully address project impacts.</li> <li>Protect historic informal public coastal access to Edwards Point.</li> <li>Require dedication of an easement for a nearshore California Coastal Trail.</li> <li>Support the County's Coastal Plan that identifies Edwards Point as a Coastal Park.</li> <li>Please do everything possible to acquire a nearshore California Coastal Trail and protect blufftop open space on Las Varas Ranch!</li> <li>Ms. Janet Wolf, Chair</li> <li>Santa Barbara County</li> </ul>	<ul> <li>Support your Planning Commission and ensure that the project Fnvironmental</li> <li>Support your Planning Commission and ensure that the project Fnvironmental</li> </ul>
treet 3101 Strature Jenna Nykänen Goleta Print Name Community of Residence		<ul> <li>Dear Chair Wolf and Board Members,</li> <li>I am concerned about the impacts of the Las Varas Ranch development on coastal trails and access. I respectfully request that the Board of Supervisors:</li> <li>Support your Planning Commission and ensure that the project Environmental</li> </ul>	rreet 101 Signature Print Name With Community of Hesidence		<ul> <li>I am concerned about the impacts of the Las Varas Ranch development on coastal trails and access. I respectfully request that the Board of Supervisors:</li> <li>Support your Planning Commission and ensure that the project Environmental</li> </ul>
<b>Board</b> 123 Εε Santa	Ms. Jar <b>Santa</b>	Supportin California Trail along Gaviota C www.sbtr	<b>Board</b> 123 Ea Santa [	Ms. Jar <b>Santa</b>	Trail along Gaviota Cu www.sbtr

<ul> <li>Dear Chair Wolf and Board Members,</li> <li>Iam concerned about the impacts of the Las Varas Ranch development on coastal trails and access. I respectfully request that the Board of Supervisors:</li> <li>Protect nistoric informal public coastal access to Edwards Point.</li> <li>Require dedication of an easement for a nearshore California Coastal Trail.</li> <li>Support the County's Coastal Plan that identifies Edwards Point as a Coastal Park.</li> <li>Please do everything possible to acquire a nearshore California Coastal Trail and protect blufftop open space on Las Varas Ranch!</li> </ul>	<ul> <li>Dear Chair Wolf and Board Members,</li> <li>Iam concerned about the impacts of the Las Varas Ranch development on coastal trails and access. I respectfully request that the Board of Supervisors:</li> <li>Protect historic informal public coastal access to Edwards Point.</li> <li>Require dedication of an easement for a nearshore California Coastal Trail.</li> <li>Support the County's Coastal Plan that identifies Edwards Point as a Coastal Plan.</li> <li>Please do everything possible to acquire a nearshore California Coastal Trail and protect bluffop open space on Las Varas Ranch!</li> </ul>
Supporting the	Supporting the
California Coastat	California Coasti
Trail along the	Trail along the
Gaviota Coast	Gavicta Coast
www.sbtrails.org	www.sbrails.org
MS. Janet Wolf, Chair	MS. Janet Wolf, Chair
Santa Barbara County	Santa Barbara County
Board of Supervisors	Board of Supervisors
123 East Anapamu Street	123 East Anapamu Street
Santa Barbara, CA 93101	Santa Barbara, CA 93101
<ul> <li>Dear Chair Wolf and Board Members,</li> <li>Iam concerned about the impacts of the Las Varas Ranch development on coastal trails and access. I respectfully request that the Board of Supervisors:</li> <li>Protect historic informal public coastal access to Edwards Point.</li> <li>Require dedication of an easement for a nearshore California Coastal Trail.</li> <li>Support the County's Coastal Plan that identifies Edwards Point as a Coastal Park.</li> <li>Please do everything possible to acquire a nearshore California Coastal Trail and protect blufftop open space on Las Varas Ranch!</li> </ul>	<ul> <li>Dear Chair Wolf and Board Members,</li> <li>Iam concerned about the impacts of the Las Varas Ranch development on coastal trails and access. I respectfully request that the Board of Supervisors:</li> <li>Support your Planning Commission and ensure that the project Environmental Impact Report is revised to fully address project impacts.</li> <li>Protect historic informal public coastal access to Edwards Point.</li> <li>Require dedication of an easement for a nearshore California Coastal Trail.</li> <li>Support the County's Coastal Plan that identifies Edwards Point as a Coastal Park.</li> <li>Please do everything possible to acquire a nearshore California Coastal Trail and protect blufftop open space on Las Varas Ranch!</li> <li>WARAWA</li> <li>Samaure, WARAWA</li> <li>Samaure, California Coastal Trail and protect blufftop open space on Las Varas Ranch!</li> </ul>
Supporting	Supporting
California C	California C
Trail along t	Trail along t
Gaviota Co	Gaviota Coi
www.sbtrai	www.sbtrai
Board	<b>Board</b>
123 Eas	123 Eas
Santa B	Santa B

<ul> <li>Dear Chair Wolf and Board Members,</li> <li>Iam concerned about the impacts of the Las Varas Ranch development on coastal trails and access. I respectfully request that the Board of Supervisors:</li> <li>Support your Planning Commission and ensure that the project Environmental Impact Report is revised to fully address project Impacts.</li> <li>Protect historic informal public coastal access to Edwards Point.</li> <li>Require dedication of an easement for a nearshore California Coastal Trail.</li> <li>Support the County's Coastal Plan that identifies Edwards Point as a Coastal Park.</li> <li>Please do everything possible to acquire a nearshore California Coastal Trail and protect blufftop open space on Las Varas Ranch!</li> <li>Tawart Hac Hac Hac Luit Luit.</li> <li>Support Marker Santa Barta Bar</li></ul>	<ul> <li>Dear Chair Wolf and Board Members,</li> <li>Iam concerned about the impacts of the Las Varas Ranch development on coastal trails and access. I respectfully request that the Board of Supervisors:</li> <li>Support your Planning Commission and ensure that the project Environmental Impact Report is revised to fully address project impacts.</li> <li>Protect historic informal public coastal access to Edwards Point.</li> <li>Require dedication of an easement for a nearshore California Coastal Trail.</li> <li>Support the County's Coastal Plan that identifies Edwards Point as a Coastal Park.</li> <li>Please do everything possible to acquire a nearshore California Coastal Trail and protect blufftop open space on Las Varas Ranch!</li> <li>Monsure</li> </ul>
Supporting the California Coasta Trail along the Gaviota Coast www.sbtrails.org Ms. Janet Wolf, Chair Santa Barbara County Board of Supervisors 123 East Anapamu Street Santa Barbara, CA 93101	Supporting the California Coastal Trail along the Gaviata Coast www.sbtrails.org Ms. Janet Wolf, Chair Santa Barbara County Board of Supervisors 123 East Anapamu Street Santa Barbara, CA 93101
<ul> <li>Dear Chair Wolf and Board Members,</li> <li>Iam concerned about the impacts of the Las Varas Ranch development on coastal trails and access. I respectfully request that the Board of Supervisors:</li> <li>Support your Planning Commission and ensure that the project Environmental impact Report is revised to fully address project impacts.</li> <li>Protect historic informal public coastal access to Edwards Point.</li> <li>Require dedication of an easement for a nearshore California Coastal Trail.</li> <li>Support the County's Coastal Plan that identifies Edwards Point as a Coastal Park.</li> <li>Please do everything possible to acquire a nearshore California Coastal Trail and protect blufftop open space on Las Varas Ranch!</li> <li>Synder Ward, Ward, Carta, Coastal Trail and protect blufftop open space on Las Varas Ranch!</li> <li>Synder Ward, Ward, Carta, Coastal Trail and protect blufftop open space on Las Varas Ranch!</li> </ul>	<ul> <li>Dear Chair Wolf and Board Members,</li> <li>Iam concerned about the impacts of the Las Varas Ranch development on coastal trails and access. I respectfully request that the Board of Supervisors:</li> <li>Support your Planning Commission and ensure that the project Environmental Impact Report is revised to fully address project impacts.</li> <li>Protect historic informal public coastal access to Edwards Point.</li> <li>Require dedication of an easement for a nearshore California Coastal Trail.</li> <li>Support the County's Coastal Plan that identifies Edwards Point as a Coastal Park.</li> <li>Please do everything possible to acquire a nearshore California Coastal Trail and protect builtfop open space on Las Varas Ranch!</li> <li>WO MOMA THO THILL</li> <li>Momentary Control of Area Control of Area Coastal Trail and protect builtfop open space on Las Varas Ranch!</li> <li>Momentary Control of Area Coastal Trail and protect builtfop open space on Las Varas Ranch!</li> <li>Momentary Control of Area Control of Area Coastal Trail on the trained of the t</li></ul>
Supporting California - Trail along Gaviota Co www.sbtrra Board 123 Ea Santa E	Supportini California Trail along Gaviota C www.sbtr <b>Santa</b> <b>Board</b> 123 Ea Santa I

<ul> <li>Dear Chair Wolf and Board Members,</li> <li>Iam concerned about the impacts of the Las Varas Ranch development on coastal trails and access. I respectfully request that the Board of Supervisors:</li> <li>Protect historic informal public coastal access to Edwards Point.</li> <li>Require dedication of an easement for a nearshore California Coastal Trail.</li> <li>Support the County's Coastal Plan that identifies Edwards Point as a Coastal Park.</li> <li>Please do everything possible to acquire a nearshore California Coastal Trail and protect bufftop open space on Las Varas Ranch!</li> <li>Signature</li> <li>Signature</li> <li>Print Name</li> <li>Print Name</li> </ul>	<ul> <li>Dear Chair Wolf and Board Members,</li> <li>Iam concerned about the impacts of the Las Varas Ranch development on coastal trails and access. I respectfully request that the Board of Supervisors:</li> <li>Protect historic informal public coastal access to Edwards Point.</li> <li>Require dedication of an easement for a nearshore California Coastal Trail.</li> <li>Support the County's Coastal Plan that identifies Edwards Point as a Coastal Park.</li> <li>Please do everything possible to acquire a nearshore California Coastal Trail and protect blufftop open space on Las Varas Ranch!</li> <li>Suparting Description of a Coastal Trail and protect blufftop open space on Las Varas Ranch!</li> </ul>
Supporting the California Coastal Trail along the Gaviota Coast www.sbtrails.org Ms. Janet Wolf, Chair Santa Barbara County Board of Supervisors 123 East Anapamu Street Santa Barbara, CA 93101	Supporting the Galiconia Coastal Trail along the Gaviora Coasta www.sbtrails.org Ms. Janet Wolf, Chair Santa Barbara County Board of Supervisors 123 East Anapamu Street Santa Barbara, CA 93101
<ul> <li>Dear Chair Wolf and Board Members,</li> <li>Iam concerned about the impacts of the Las Varas Ranch development on coastal trails and access. I respectfully request that the Board of Supervisors:</li> <li>Protect historic informal public coastal access to Edwards Point.</li> <li>Require dedication of an easement for a nearshore California Coastal Trail.</li> <li>Support the County's Coastal Plan that identifies Edwards Point as a Coastal Park.</li> <li>Please do everything possible to acquire a nearshore California Coastal Trail and protect blufftop open space on Las Varas Ranch!</li> <li>Signature</li> <li>Signature</li> <li>Torryy OL:Wio</li> </ul>	<ul> <li>Dear Chair Wolf and Board Members,</li> <li>Iam concerned about the impacts of the Las Varas Ranch development on coastal trails and access. I respectfully request that the Board of Supervisors:</li> <li>Protect historic informal public coastal access to Edwards Point.</li> <li>Require dedication of an easement for a nearshore California Coastal Trail.</li> <li>Support the County's Coastal Plan that identifies Edwards Point as a Coastal Park.</li> <li>Please do everything possible to acquire a nearshore California Coastal Trail and protect blufftop open space on Las Varas Ranch!</li> </ul>
Supporting California ( Trail along Gaviota Cc www.sbtra <b>Board</b> 123 Ea: Santa E	Supporting California Trail along Gaviota Cr www.sbtra <b>Santa</b> <b>Board</b> 123 Ea Santa E

<ul> <li>Require dedication of an easement for a nearshore California Coastal Trail.</li> <li>Support the County's Coastal Plan that identifies Edwards Point as a Coastal Park.</li> <li>Please do everything possible to acquire a nearshore California Coastal Trail and protect blufftop open space on Las Varas Ranch!</li> <li>Signature</li> <li>TAT IANA</li> <li>FAIA</li> <li>DVES</li> <li>GOLETA</li> <li>Print Name</li> </ul>	<ul> <li>Dear Chair Wolf and Board Members,</li> <li>I am concerned about the impacts of the Las Varas Ranch development on coastal trails and access. I respectfully request that the Board of Supervisors:</li> <li>Support your Planning Commission and ensure that the project Environmental Impact Report is revised to fully address project impacts.</li> <li>Protect historic informal public coastal access to Edwards Point.</li> </ul>
Ms. Janet Wolf, Chair <b>Santa Barbara County</b> <b>Board of Supervisors</b> 123 East Anapamu Street Santa Barbara, CA 93101	Supporting the California Coastal Trail along the Gaviota Coast www.sbtrails.org
<ul> <li>Require dedication of an easement for a nearshore California Coastal Trail.</li> <li>Support the County's Coastal Plan that identifies Edwards Point as a Coastal Park.</li> <li>Please do everything possible to acquire a nearshore California Coastal Trail and protect blufftop open space on Las Varas Ranch!</li> <li>AMANDA ISACSSON COLETA Community of Residence</li> </ul>	<ul> <li>Dear Chair Wolf and Board Members,</li> <li>I am concerned about the impacts of the Las Varas Ranch development on coastal trails and access. I respectfully request that the Board of Supervisors:</li> <li>Support your Planning Commission and ensure that the project Environmental Impact Report is revised to fully address project impacts.</li> <li>Protect historic informal public coastal access to Edwards Point.</li> </ul>
	<ul> <li>Irie dedication of an easement for a nearshore California Coastal Trail.</li> <li>In the County's Coastal Plan that identifies Edwards Point as a Coastal Park.</li> <li>In the county's Coastal Plan that identifies Edwards Point as a Coastal Park.</li> <li>In the county's Coastal Plan that identifies Edwards Point as a Coastal Park.</li> <li>In the county's Coastal Plan that identifies Edwards Point as a Coastal Park.</li> <li>In the county's Coastal Plan that identifies Edwards Point as a Coastal Park.</li> <li>In the county's Coastal Plan that identifies Edwards Point as a Coastal Park.</li> <li>In the county's Coastal Plan that identifies Edwards Point as a Coastal Park.</li> <li>In the county's Coastal Plan that identifies Edwards Point as a Coastal Park.</li> <li>In the county's Coastal Plan that identifies Edwards Point as a Coastal Park.</li> <li>In the county's Coastal Plan that identifies Edwards Point as a Coastal Park.</li> <li>In the county's Coastal Plan that identifies Edwards Point as a Coastal Plan that identifies Edwards Plan that</li></ul>

Supporting California C Trail along t Gaviota Co www.sbtra

Ms. Jan Santa | Board 123 Eas Santa B