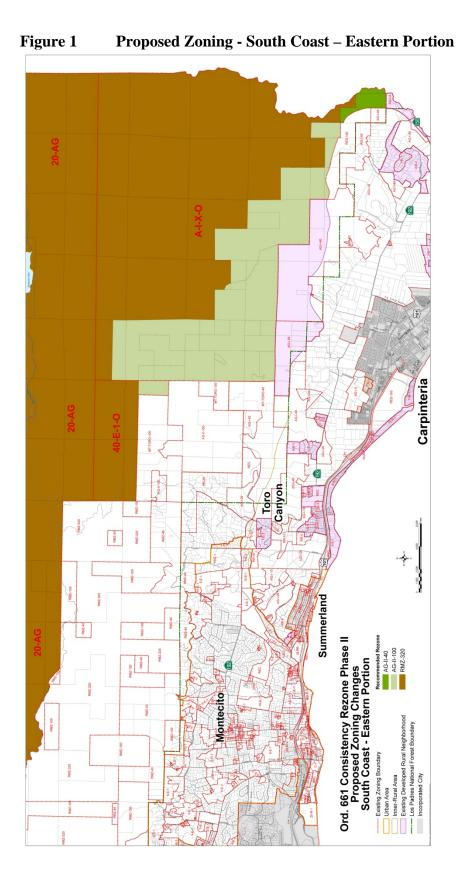
ATTACHMENT 8 Figures



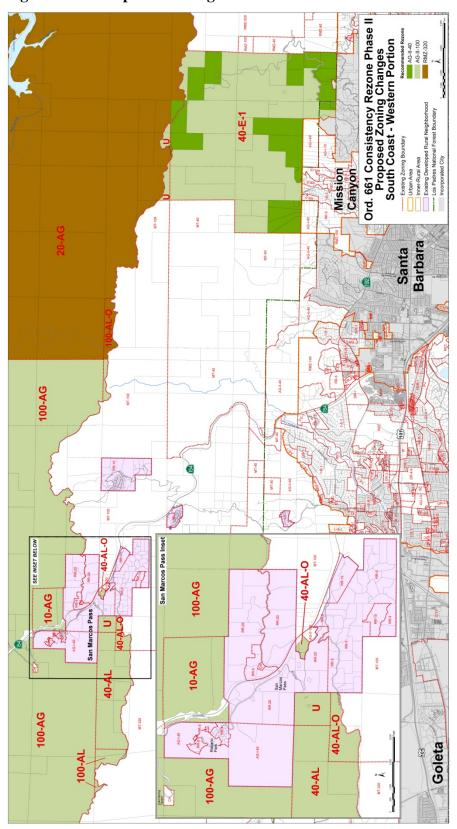


Figure 2 Proposed Zoning - South Coast – Western Portion

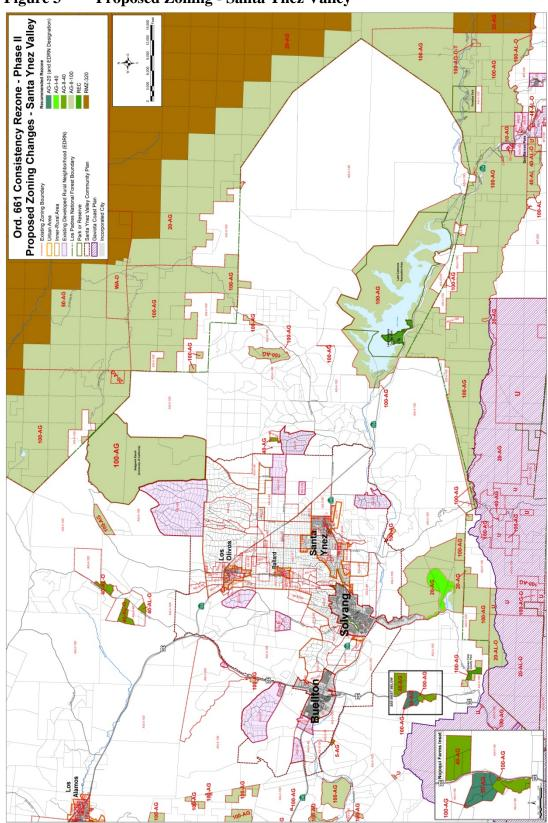


Figure 3 Proposed Zoning - Santa Ynez Valley

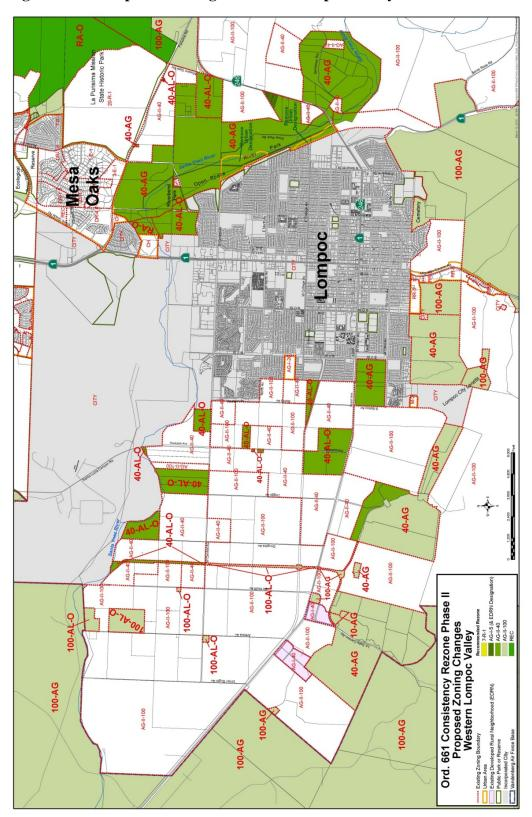


Figure 4 Proposed Zoning - Western Lompoc Valley

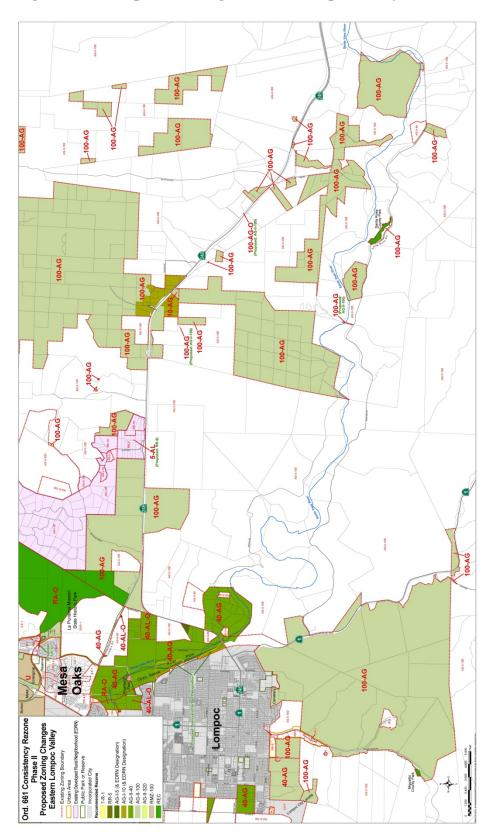


Figure 5 Proposed Zoning - Eastern Lompoc Valley

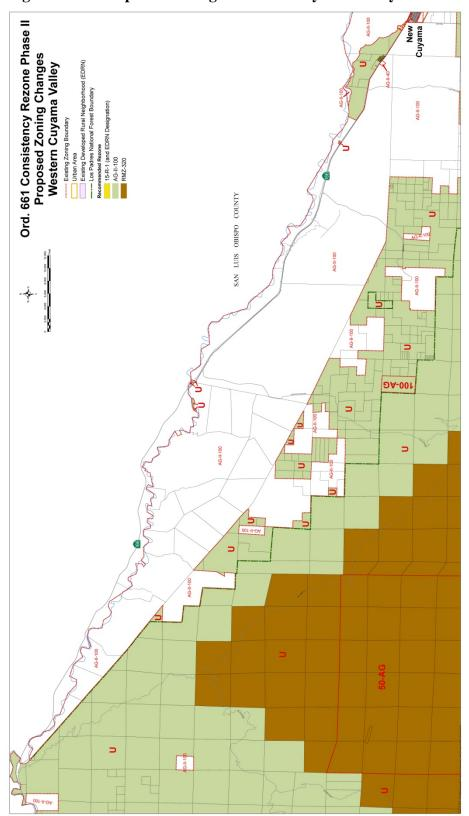


Figure 6 Proposed Zoning - Western Cuyama Valley

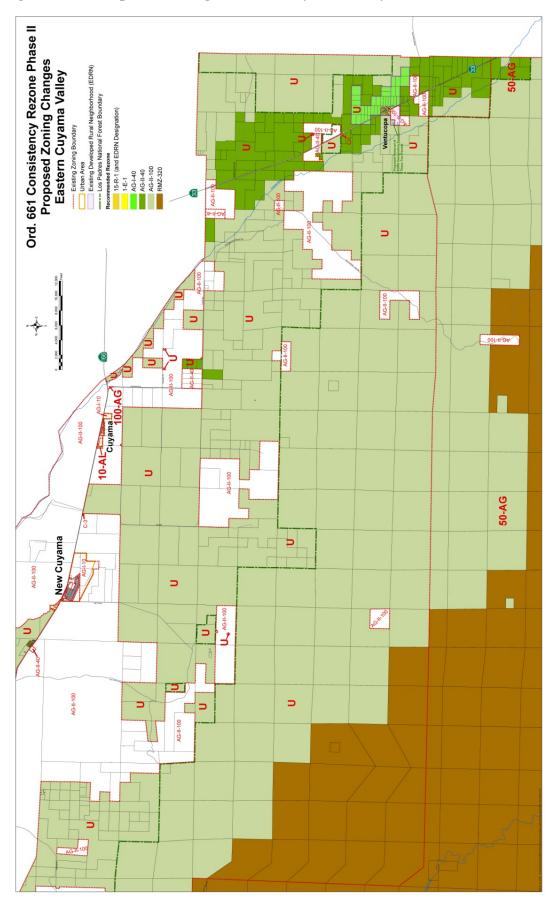


Figure 7 Proposed Zoning - Eastern Cuyama Valley

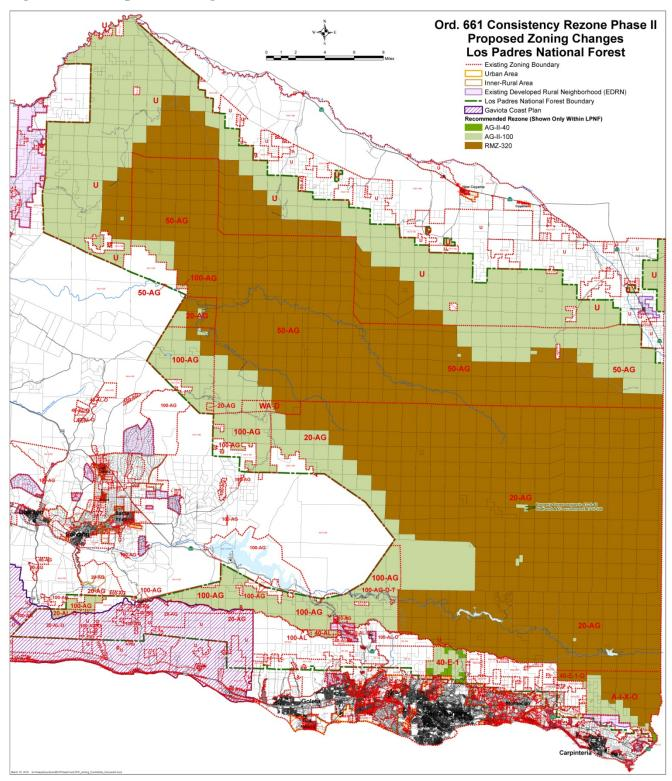
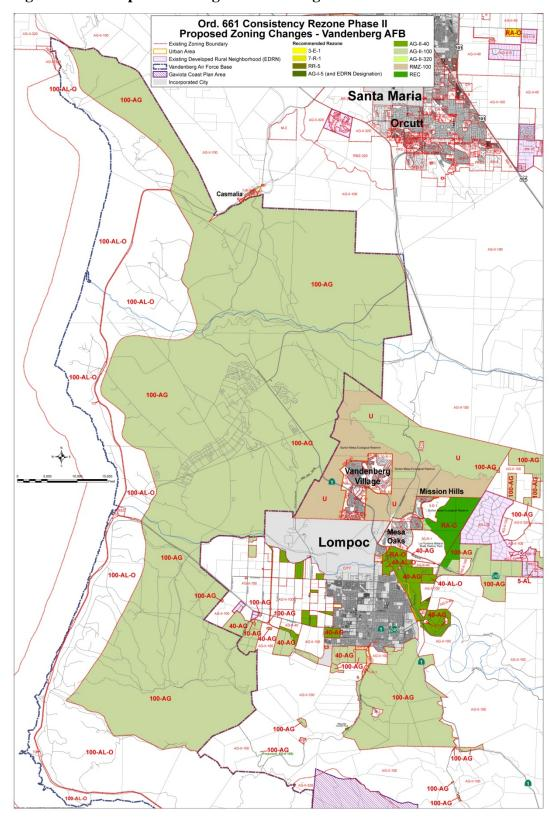
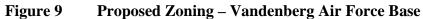
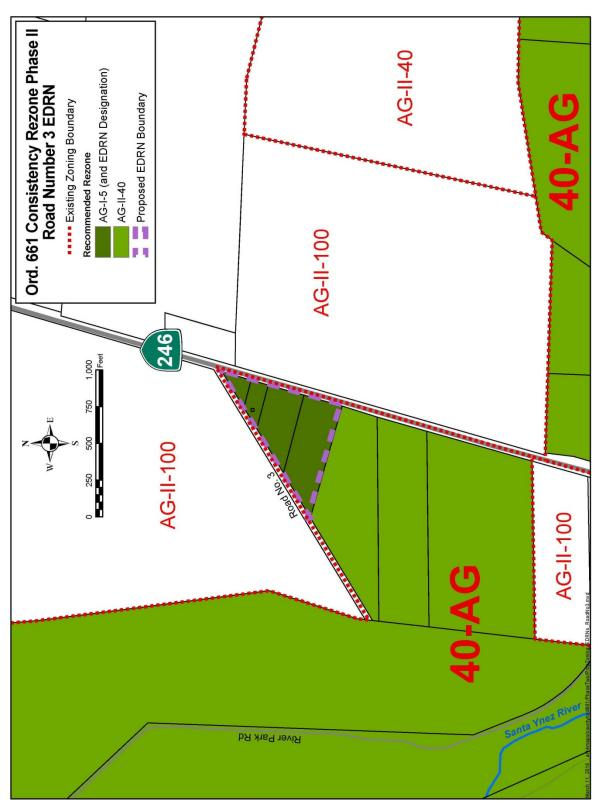


Figure 8 Proposed Zoning – Los Padres National Forest









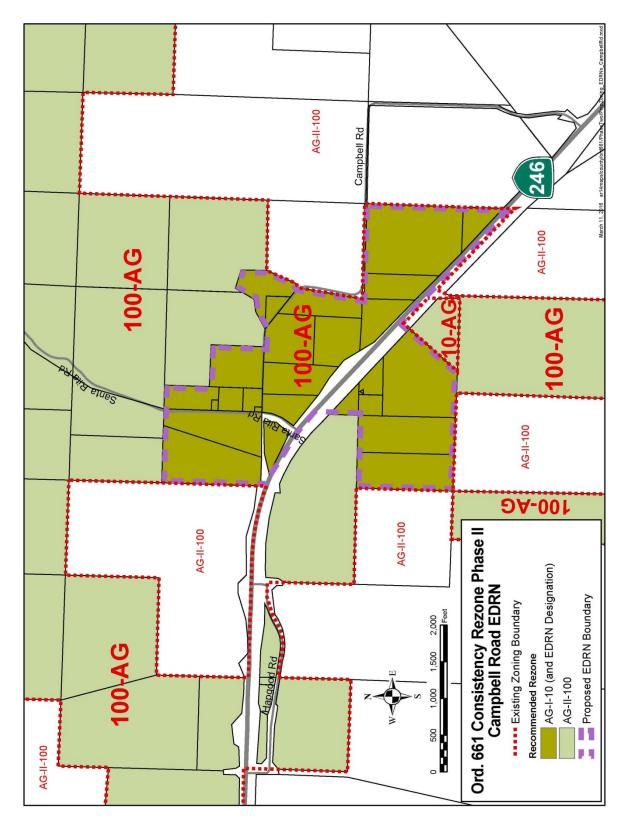


Figure 11 Campbell Rd Area EDRN

Figure 12 Nojoqui EDRN

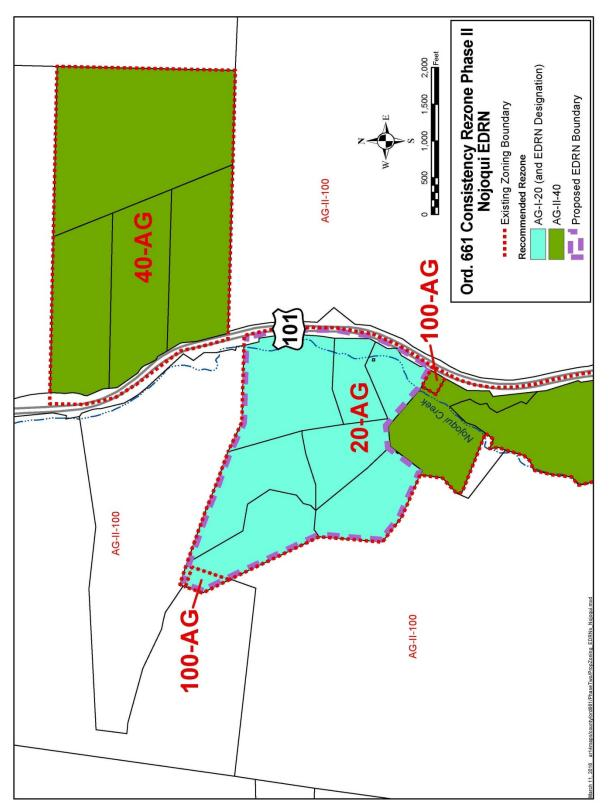
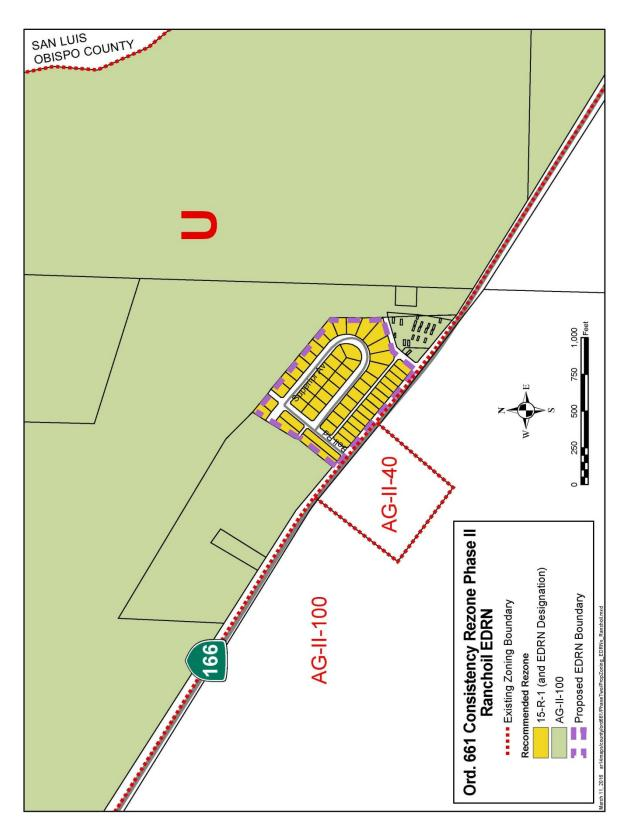


Figure 13 Ranchoil EDRN



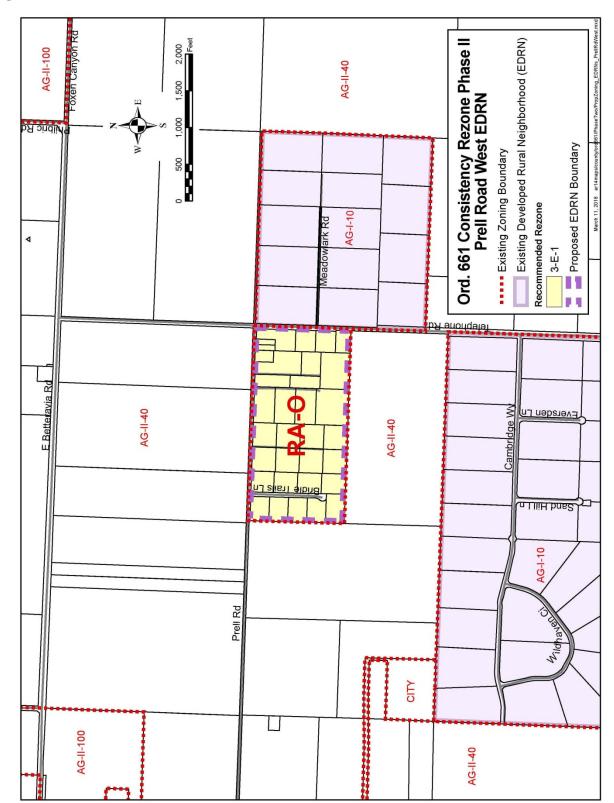


Figure 14Prell Road West EDRN

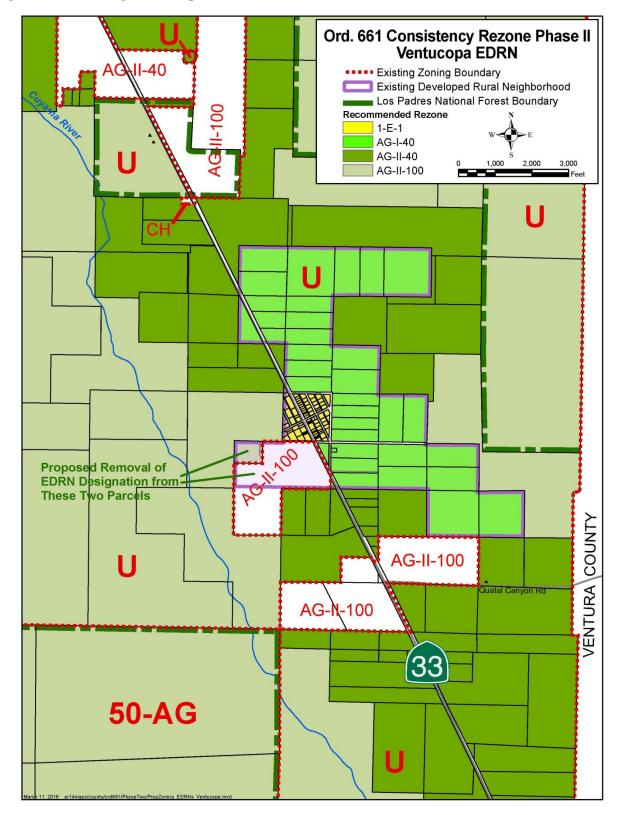


Figure 15 - Existing Ventucopa EDRN

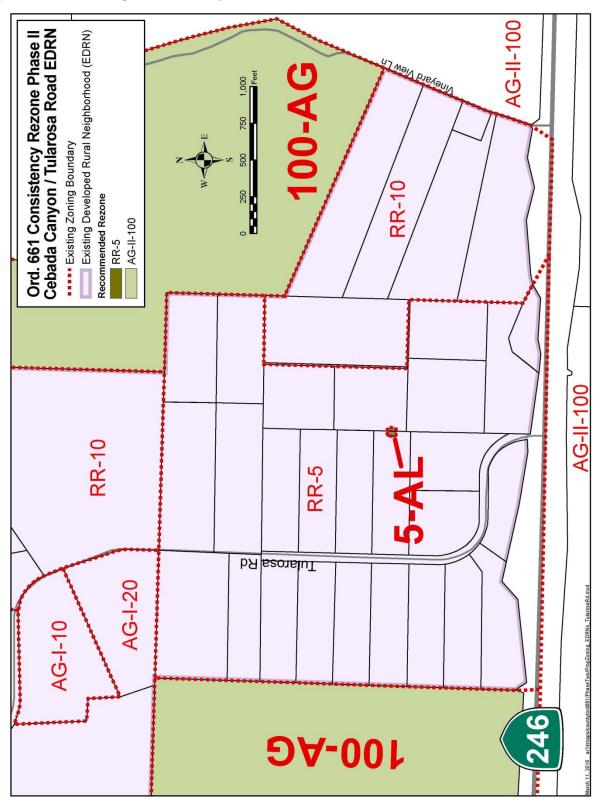


Figure 16 Existing Cebada Canyon/Tularosa EDRN

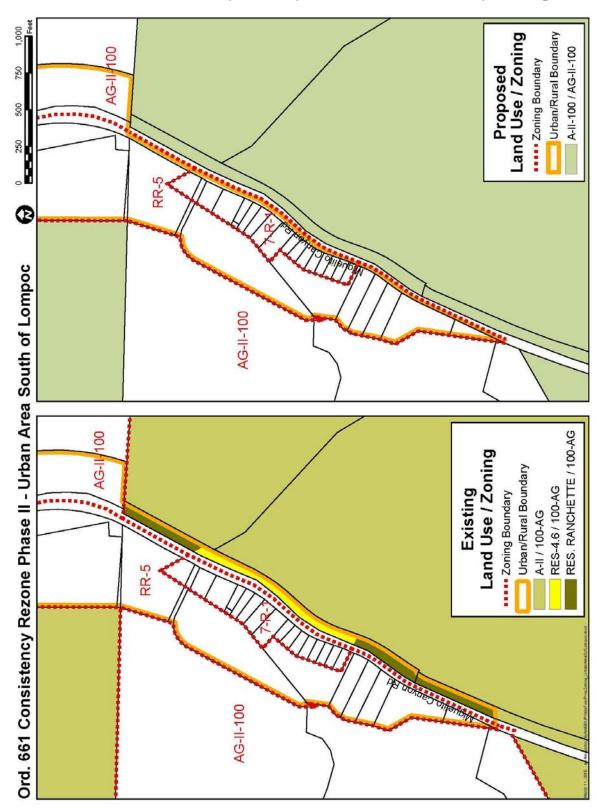


Figure 17 Urban\Rural Boundary Line Adjustment - South of the City of Lompoc

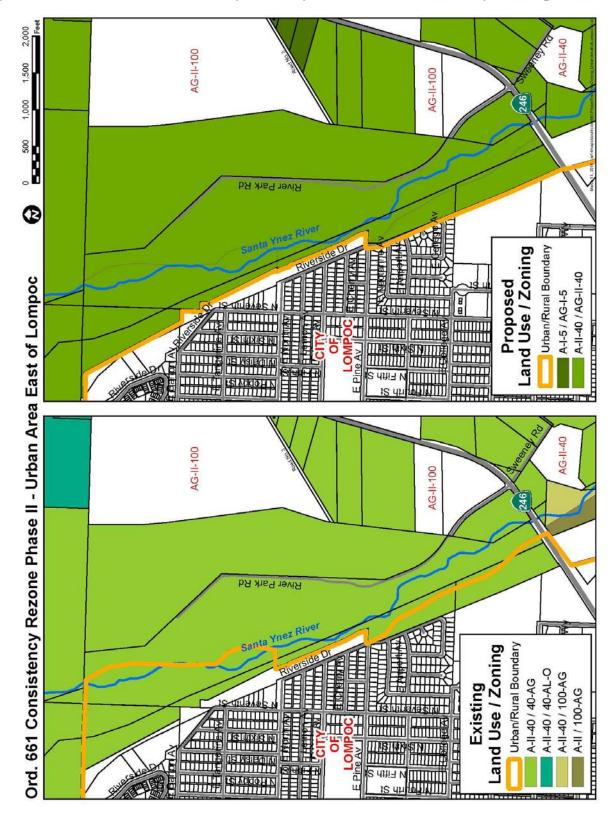


Figure 18 Urban \Rural Boundary Line Adjustment - East of the City of Lompoc