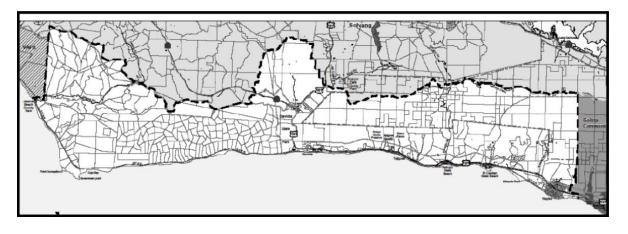


GAVIOTA COAST PLAN

Board of Supervisors Hearing November 8, 2016

Plan Process & Background

- 2
- Gaviota Planning Advisory Committee (GavPAC)
- Draft Gaviota Coast Plan
- Planning Commission & Board of Supervisors Initiation (2013)
- Environmental Impact Report (EIR)
- Planning Commission Adoption Hearings



Gaviota Coast Plan Overview

Balance

- Resource Protection
- Coastal Access
- Working Agriculture
- New Goals, Policies,
 Development Standards,
 Actions
- Ordinance Amendments

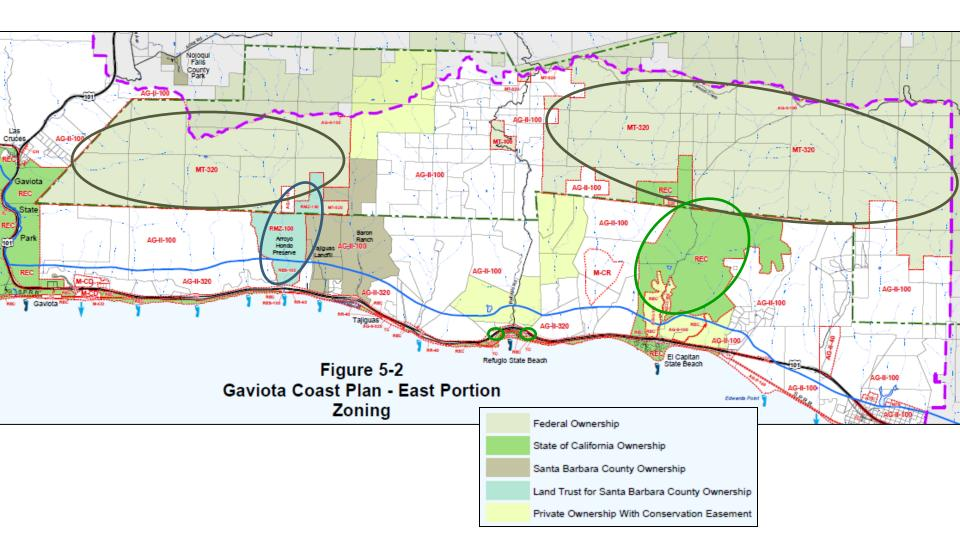


Gaviota Coast Plan

Board of Supervisors Draft Final October 2016

Planning and Development Department County of Santa Barbara

Gaviota Coast Plan Overview



Principal Changes to Plan

- Revised & New Policies, Development Standards, & Actions
- Design Guidelines
- Steep Slope Guidelines
- Trail Siting Guidelines
- ESH Overlay Map
 - Inland Riparian Corridors



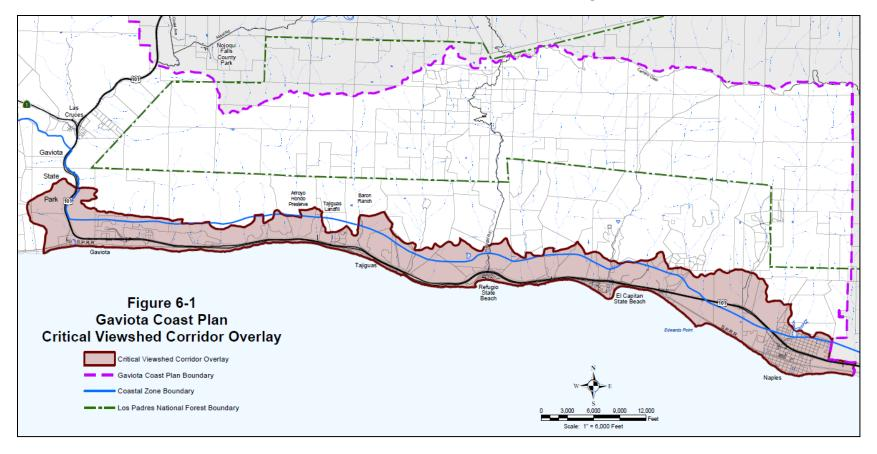
Board of Supervisors Draft Final October 2016

Planning and Development Department County of Santa Barbara

- Expanded Land Use Incentives Program
- Refined & Clarified Parks, Recreation, & Trails

Ordinance Amendments Overview

Critical Viewshed Corridor Overlay



Principal Changes to Ordinances

- Land Use Incentives Program
 - Landowner Action Dedicate Trail Easement
 - □ Incentive 2nd Dwelling
 - Action LU-4 and Action LU-5
- Gaviota Agricultural Tiered Permit Structure
 - Coastal Zone No Permit Exemption Level Of Use
- Categorical Exclusion Process New Action AG-7


Environmental Impact Report

- 8
- Significant & Unavoidable Four Alternatives
 - Biological Resources
 - Cultural Resources
 - Agricultural Resources
- Significant & Mitigable
 - Visual Resources
 - Geologic Hazards
 - Transportation/Circulation

□ EIR Revision Letter

Consistency Analysis

Coastal Land Use Plan Comprehensive Plan



Staff Recommendation

Make the Required Findings, including CEQA Findings

Certify the Final EIR including Revision Letter

Adopt the Gaviota Coast Plan