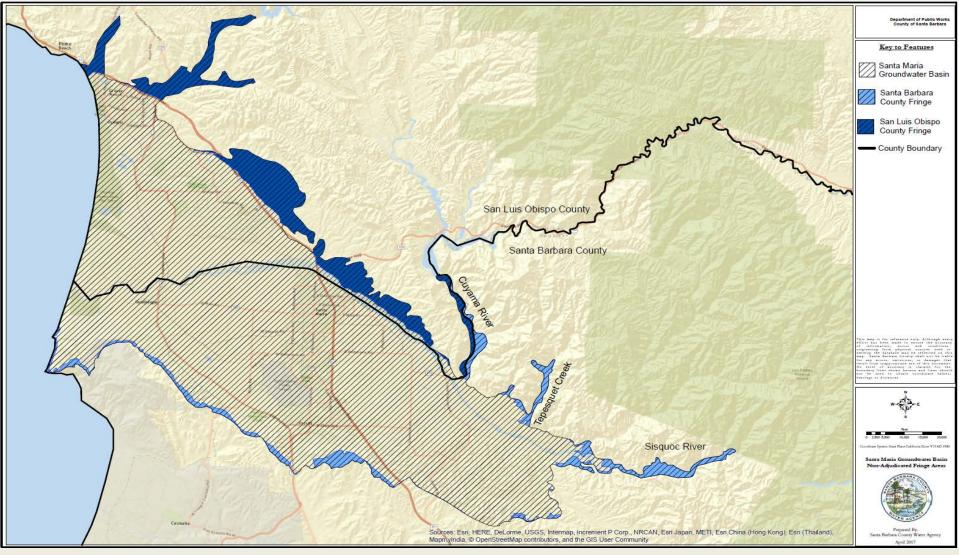
Santa Maria Groundwater Basin Fringe Basin Boundary Modification

Santa Barbara County Water Agency Board of Directors May 8, 2018

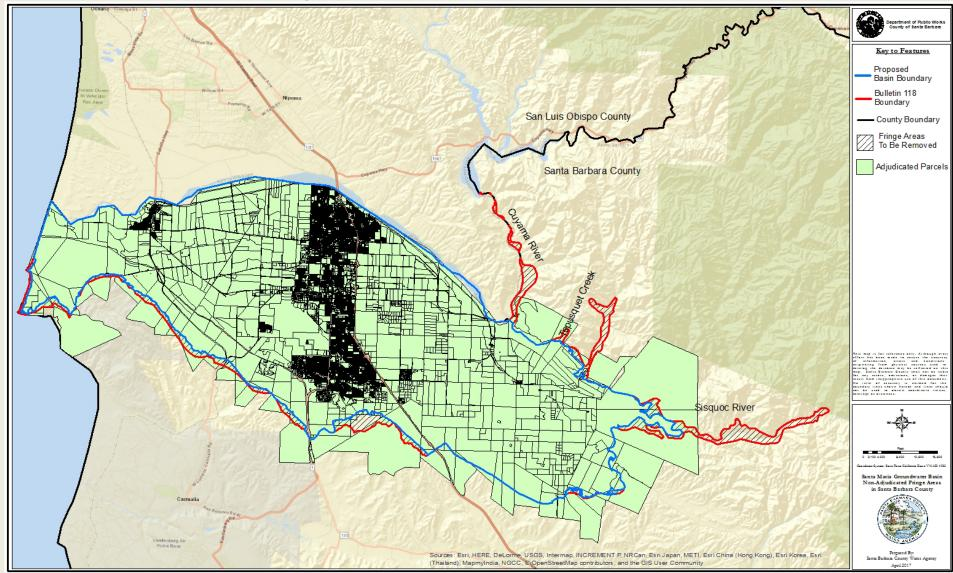
Santa Maria Groundwater Basin



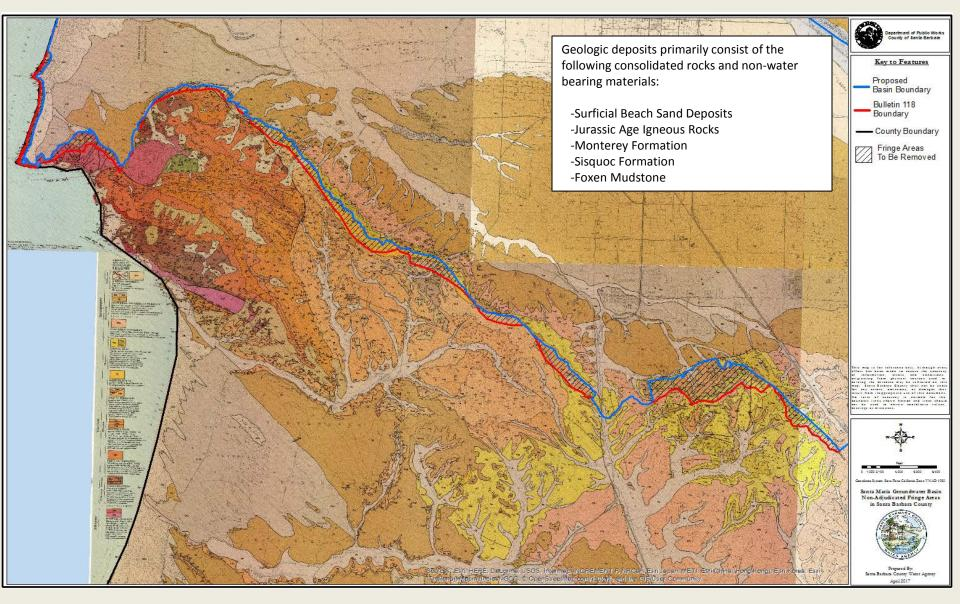
Santa Maria Fringe Basin Boundary Modification

- Many parcels are split by the adjudicated basin boundary, but are included in the Stipulation
- Non-water-bearing formations
- Lack of significant pumping
- Limited opportunity for future development
- Barriers to groundwater flow
- Limited contribution to the greater Santa Maria Basin

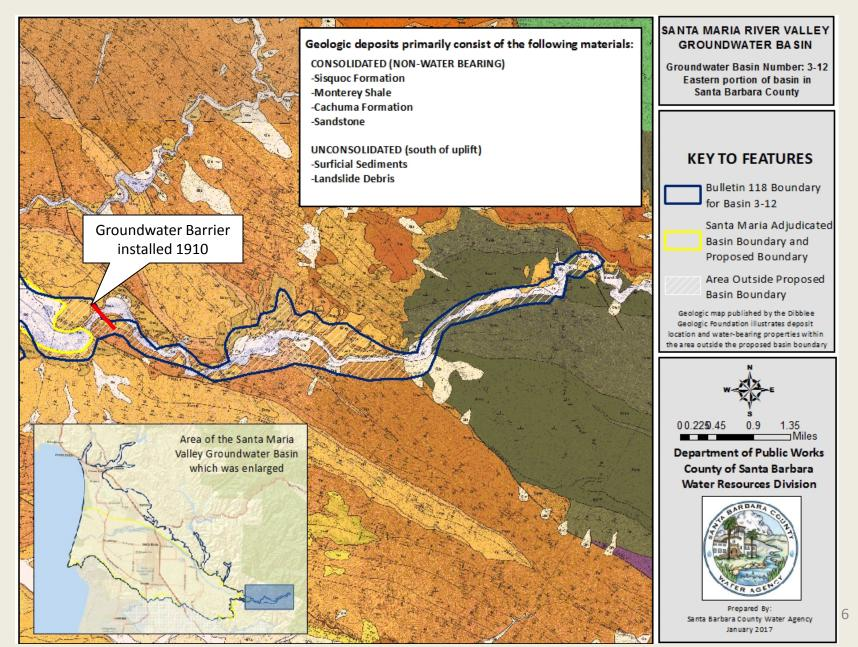
Adjudicated Parcels



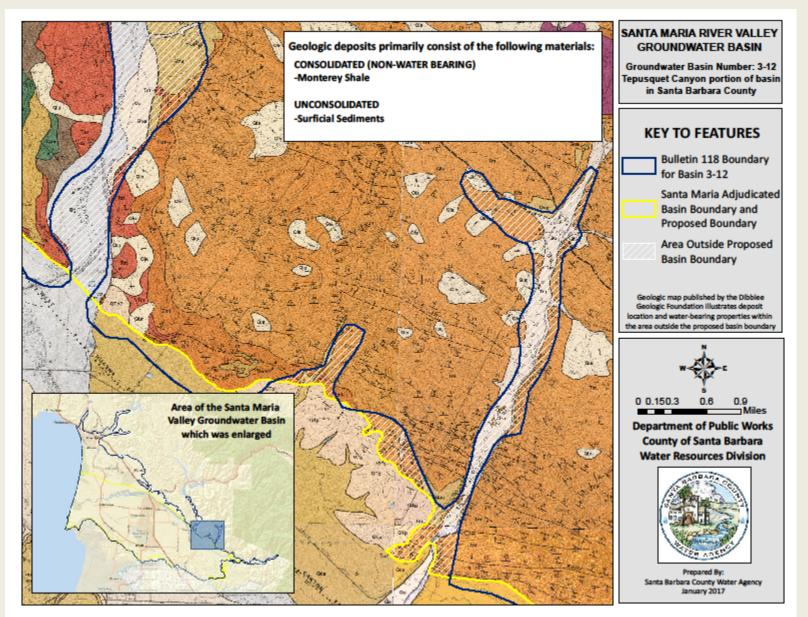
Southern Fringe



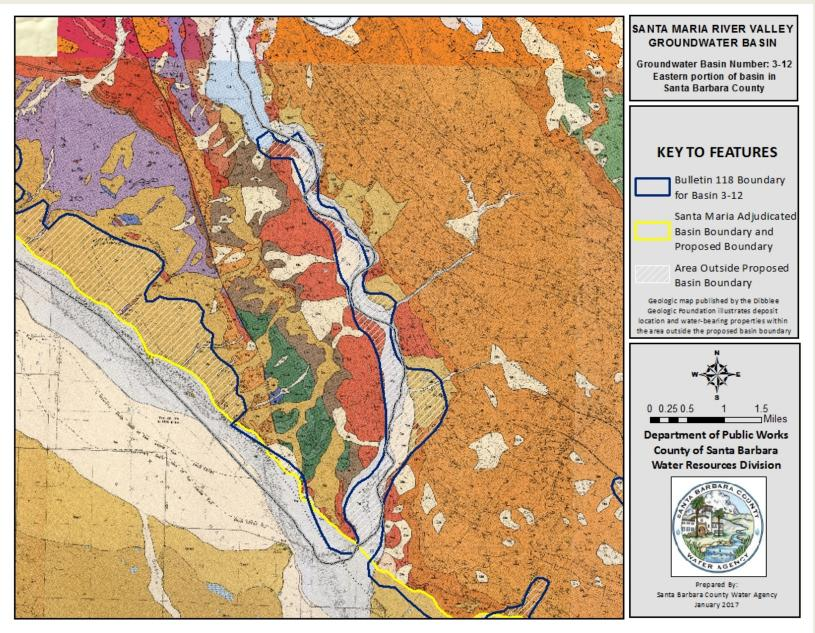
Sisquoc River



Tepusquet Creek



Lower Cuyama (Ziegler Canyon)



Recommendation

- Receive and file this report;
- Adopt resolutions entitled:
 - "Resolution to Submit a Basin Boundary Modification for the Santa Maria River Valley Groundwater Basin Fringe Areas within the County of Santa Barbara" and
 - "Resolution Of Support For The Santa Maria River Valley Groundwater Basin Boundary Modification Request By The Santa Maria Basin Fringe Areas - County Of San Luis Obispo Groundwater Sustainability Agency"; and
- Determine that the proposed actions are not a project under the California Environmental Quality Act.