

Applicant Appeal:

Lompoc Stone Mining Area Expansion Vesting Determination and Reclamation Plan Revision Project

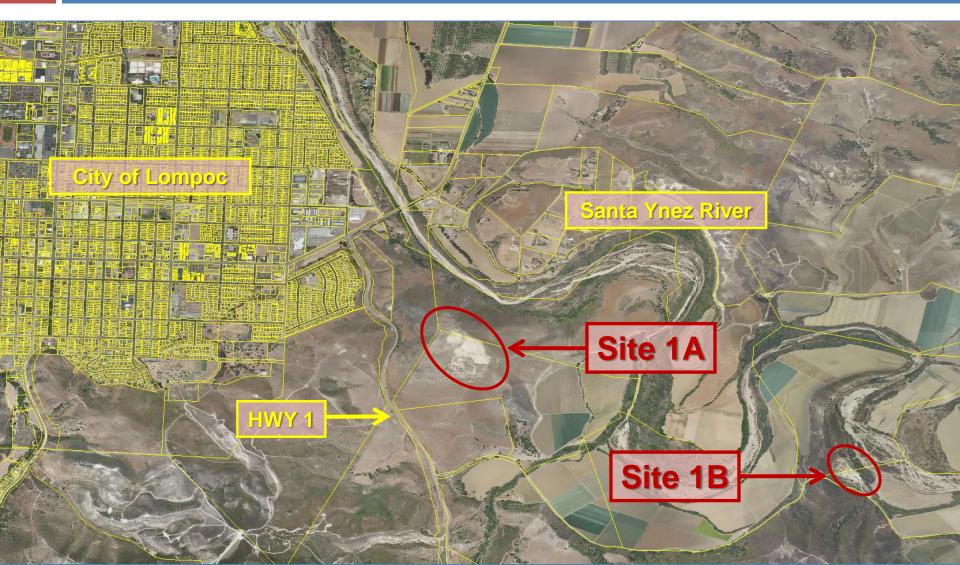
18APL-00000-00006

16DET-00000-00004

10RVP-00000-00048

Site Vicinity Map





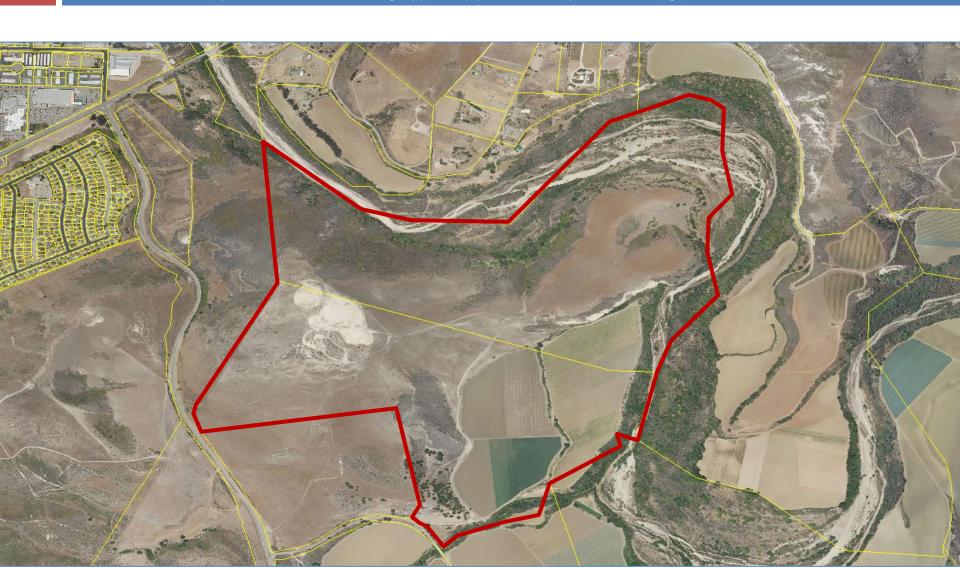
Background



- □ Original Planning Commission hearing 1/11/17
- Commission requested preparation of findings for approval of vesting request and updated CEQA
- Project returned to Planning Commission 2/28/18;
 motion to approve failed to pass, deemed denial
- Applicant timely appealed to Board of Supervisors

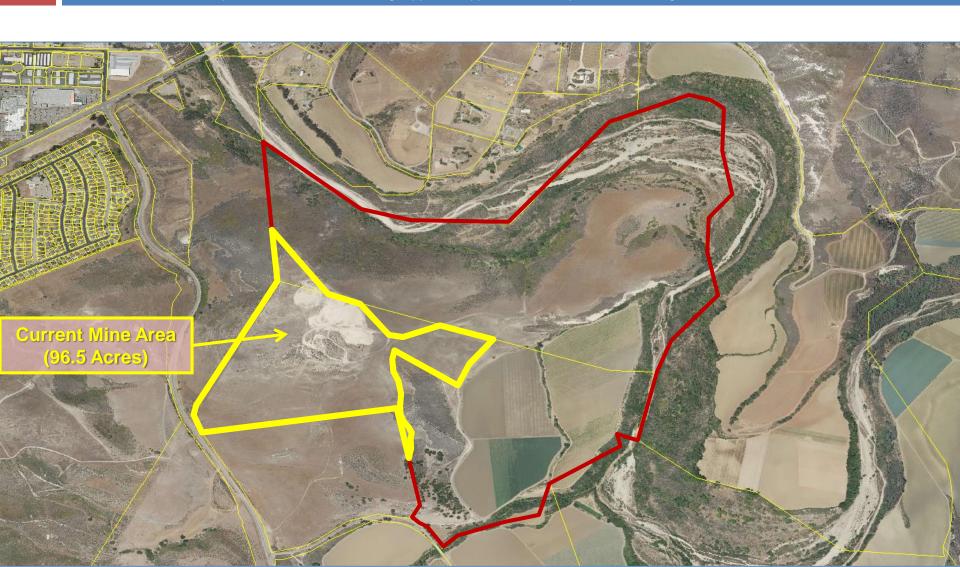
Mining Area: Site 1A





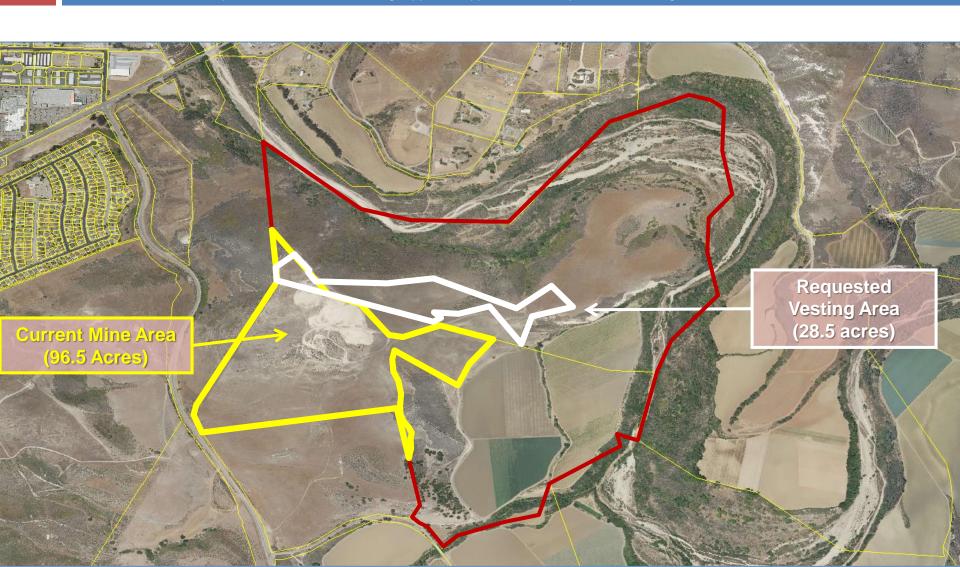
Mining Area: Site 1A





Mining Area: Site 1A





Project Description



- Vesting Determination
 - Request for 28.5 acres on APN 083-060-009
 - Would allow mining expansion without a CUP

- Reclamation Plan Revision
 - Would incorporate requested 28.5 acres into Reclamation Plan
 - □ Previous 3.5-acre expansion of Site 1B requires inclusion in the Reclamation Plan

Environmental Review



- □ Circulation:
 - □ Draft MND circulated: Mar 12 Apr 11, 2017
 - Revised Draft MND re-circulated: Nov 1 Dec 4, 2017

- Potentially significant impacts in the areas of aesthetics/visual resources, air quality, biological resources, cultural resources, geologic resources, and hazardous materials/risk of upset
- Twelve mitigation measures incorporated

Aesthetics – Existing Setting





Aesthetics - Proposed Phasing



Board of Supervisors 05.08.2018 Hearing: Applicant Appeal of the Lompoc Stone Vesting Determination and Reclamation Plan Revision Proposed Expansion Area Coastal Scrub Annual Grassland Ruderal/Disturbed RI 2017, Sid Goldstien-Civil Engineer, Inc.

Policy & LUDC Consistency



- Consistent with Comprehensive Plan policies
- Compliant with LUDC
 - Reclamation Plan Performance Standards
- Conforms to State SMARA requirements
- Vesting Determination is key

Vesting Findings



- Three findings required for Vesting Determination
 - Vested rights continue with no substantial changes
 - Operations commenced and incurred substantial liabilities prior to 1/1/1976
 - Desired excavation area clearly intended to be excavated prior to 1958 Zoning Ordinance 971

Applicant Evidence



- Vesting evidence provided by the Applicant:
 - Aerial photographs
 - 1958 USGS Map denoting mining site
 - Signed declarations of intent to mine expansion area
 - 1950 Geologic Map showing geologic formation on site

Staff Recommendations - Approval



- Conceptually grant the appeal, Case No.18APL-00000-00006;
- Conceptually make the required findings for approval of the project, including CEQA findings;
- Conceptually adopt the MND, Case No. 12NGD-00000-00022, and conceptually adopt the mitigation monitoring program contained in the conditions of approval;
- Conceptually grant de novo approval of the project, Case Nos. 16DET-00000-00004 and 10RVP-00000-00048, subject to the conditions of approval; and
- Direct staff to refer the revised Reclamation Plan to the Division of Mine Reclamation (DMR) for review and approval and then return to the Board for final action after receiving direction from DMR.

County and State Review Process



- □ Step 1: County takes Conceptual Action
- Step 2: State Department of Conservation, Division of Mining & Reclamation (DMR) review period
 - DMR provides comments to County for consideration
- □ Step 3: County takes Final Action

Staff Recommendations - Denial



Board of Supervisors 05.08.2018 Hearing: Applicant Appeal of the Lompoc Stone Vesting Determination and Reclamation Plan Revision

Alternatively, in order to deny the appeal and project:

- Make the required findings for denial of the appeal and project, Case Nos. 18APL-00000-00006, 16DET-00000-00004 and 10RVP-00000-00048;
- Determine that denial of the appeal and project is exempt from CEQA pursuant to CEQA Guideline Section 15270(a);
 and
- Deny the appeal and project, Case Nos. 18APL-00000-00006, 16DET-00000-00004 and 10RVP-00000-00048.



End of Presentation