EASTERN GOLETA VALLEY ESH/RC LAND USE & ZONING OVERLAYS MAP UPDATE

Photo: Debbie Johnson, AIS



Board of Supervisors August 14, 2018

Background

EGVCP Policies and Actions

Environmentally Sensitive Habitat (ESH)

Riparian Corridor (RC)

Land Use and Development Code (LUDC)

ESH and RC Overlays – Permit Regulations

Background

ESH/RC Overlay Map

Most likely locations (but not all)

Board of Supervisors Direction

Action ECO-EGV-5A




Use of ESH/RC Overlay Map

- Tool to <u>Assist</u> with ESH/RC Determination
- Snapshot in Time
- One of Several Factors
- ESH/RC Determination
 - Must be made at time of development
 - Conditions on the ground
 - Map first step
 - Other biological resources

Project Description – Two Components

- 1. GIS/Vegetation Database & Map
- 2. ESH/RC Overlay Map





1. GIS/Vegetation Database & Map

- 6
- High Resolution Aerial Imagery
- Photo Interpretation
 - Field Reconnaissance and Data Gathering
 - Ground Truth
- National Standards
- Vegetation Alliances





Photo Interpretation




Ceanothus megacarpus



Ceanothus crassifolius

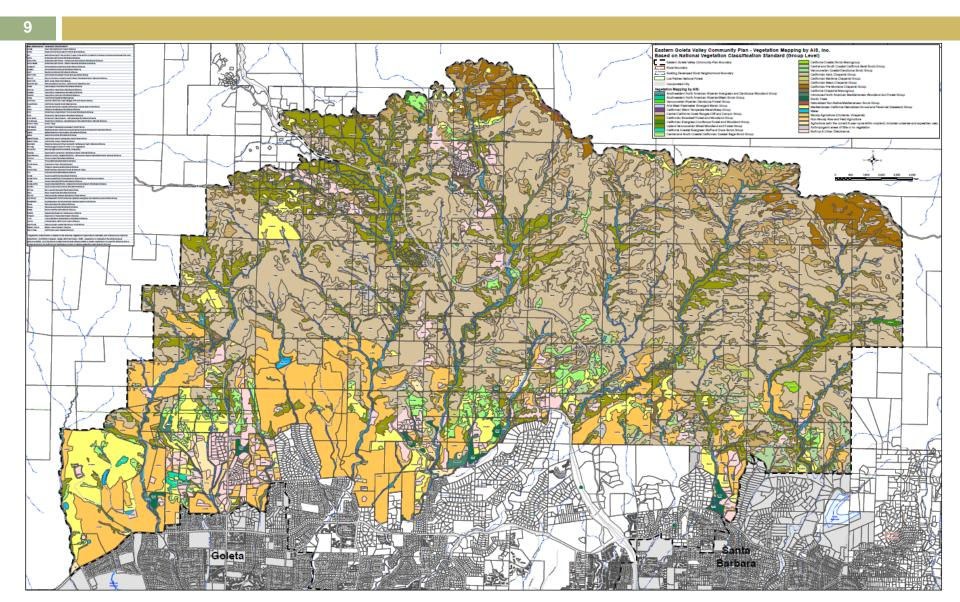
PHOTO SIGNATURE – TERRAIN SIGNATURE

8



• View of vegetation in the field

Vegetation Map



2. Updating the ESH/RC Overlays Map

- Rural Area & EDRNs Only
- 🗆 Criteria
 - Policy ECO-EGV-5.4
 - All Riparian Habitats & Stream Corridors
 - Including non-native species if within stream corridors

2. Updating the ESH/RC Overlays Map

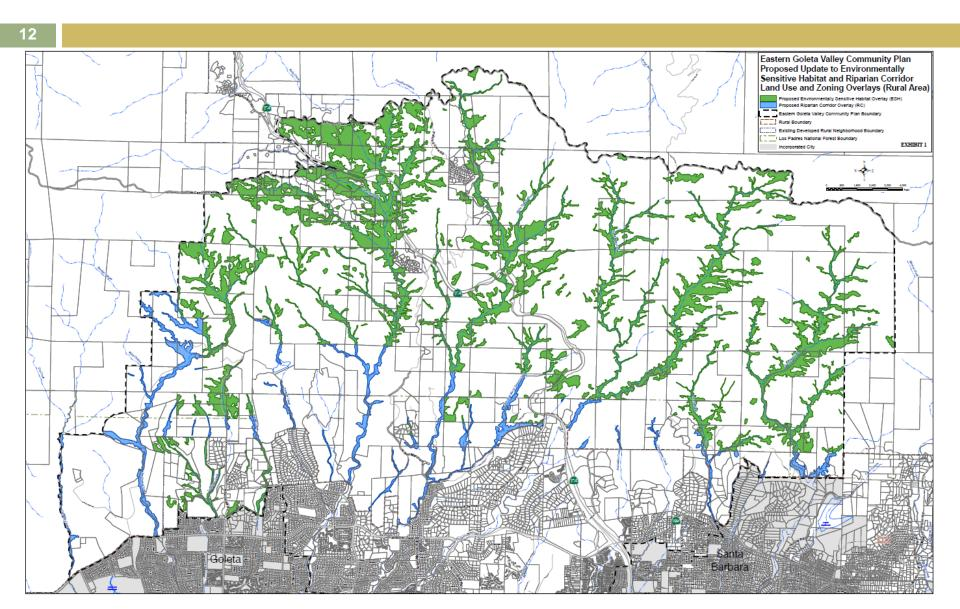
Criteria (continued)

Global/State Rarity Rankings

■ G1/S1, G2/S2, G3/S3



Proposed Update ESH/RC Overlays



Revised ESH/RC Overlay Map


ESH and RC Mapped Acreage			
	Existing	Proposed	Change
ESH	1,939	2,175	+ 236
RC	393	329	- 64

- **Qualifying Chaparral Added** Coastal Sage Scrub Added

Public Outreach

Community Meeting

□ March 27, 2018



Planning Commission

- 🗆 May 2, 2018
 - Disclaimer Limitations of ESH/RC Overlay Map
 - Revise and Enlarge Text
 - Website Tools to Increase Prominence
 - Biological Resources Data Layer
 - New Web Pages
 - ESH/Biological Resources
 - Fuel Management Near ESH
- Unanimous Recommendation for Approval

Staff Recommendation

- 16
- Follow the Recommended Actions on pp. 1-2 of Board Letter
 - Make Findings for Approval
 - Determine No Additional Environmental Review Document Shall be Prepared
 - Adopt a Resolution Amending ESH/RC Land Use Overlay for Rural Area
 - Adopt an Ordinance Amending ESH/RC Zoning Overlay Map for Rural Area

EASTERN GOLETA VALLEY ESH/RC LAND USE & ZONING OVERLAYS MAP UPDATE

Photo: Debbie Johnson, AIS



Board of Supervisors August 14, 2018