

BOARD OF SUPERVISORS AGENDA LETTER

Agenda Number:

Clerk of the Board of Supervisors

105 E. Anapamu Street, Suite 407 Santa Barbara, CA 93101 (805) 568-2240

Department Name: Planning and

Development

Department No.: 053

For Agenda Of: December 11, 2018

Placement: Administrative

If Yes, date from:

Vote Required: Majority

TO: Board of Supervisors

FROM: Planning and Dianne M. Black, Director, (805) 568-2086

Development

Contact Info: Jeff Wilson, Deputy Director, (805) 934-6559

Development Review Division

SUBJECT: Investors of America Notice of Nonrenewal of Agricultural Preserve Contract,

Lompoc Area, Fourth Supervisorial District

County Counsel Concurrence

Auditor-Controller Concurrence

As to form: Yes As to form: No

Other Concurrence: N/A

As to form: No

Recommended Actions:

That the Board of Supervisors:

- a) Receive and consider the Agricultural Preserve Advisory Committee (APAC) recommendation to non-renew Agricultural Preserve Contract 69-AP-050B;
- b) Approve the Nonrenewal of Agricultural Preserve Contract 69-AP-050B (Attachment 1) due to non-compliance with Uniform Rule 6-1.1 Nonrenewal; and direct the Clerk of the Board to record the approved Notice of Nonrenewal; and
- c) Find that the proposed action is an administrative activity of the County with will not result in direct or indirect physical changes in the environment and is therefore not a "project" as defined for purposes of the California Environmental Quality Act (CEQA) under State CEQA Guidelines Section 15378(b)(5).

Case No. 18AGP-00000-00024 Hearing Date: December 11, 2018

Page 2 of 16

Summary Text:

On July 7, 2017, the Agricultural Preserve Committee (APAC) reviewed the ongoing eligibility of agricultural contract 69-AP-050B as an agricultural preserve and its consistency with the Uniform Rules. APAC voted 4-0 (Jevremovic absent) to recommend to the Board of Supervisors that the contract be placed in nonrenewal due to failure of the land owner to obtain a replacement contract. Given the owner's decision to not pursue a replacement contract as required by Uniform Rule 6, the APAC is recommending that the Board of Supervisors approve a non-renewal of the existing contract. APAC meeting minutes are included as Attachment 4.

The property went under contract in 1969 (69-AP-050B) and applies to an approximately 235.05-acre identified as Assessor's Parcel Numbers 099-170-048 and 099-210-055. The legal description of the properties is included as Attachment 2. In accordance with Section 6-1.1 of the Santa Barbara County Uniform Rules for Agricultural Preserves and Farmland Security Zones, the property must continue to comply with the Williamson Act and Uniform Rules for the duration of the contract, which would expire on December 31, 2027.

Background:

Government Code §51200 (known as the California Land Conservation Act of 1965 or the Williamson Act) provides that local jurisdictions may establish an agricultural preserve program having the goal of retaining land in an agricultural use. The County of Santa Barbara has adopted such a program, which is codified under the Uniform Rules for Agricultural Preserves and Farmland Security Zones. Both the County's Uniform Rules and the Government Code provide that agricultural preserve contracts between the County and landowners are voluntary.

Section 51245 of the Government Code provides that if either the landowner or the County desires in any year not to renew an agricultural preserve contract, that party shall serve written notice of nonrenewal of the contract upon the other party at least 60 days in advance of the annual renewal date of the contract. Pursuant to Uniform Rule 6-1.7, APAC may recommend that the Board issue a notice of nonrenewal after providing the landowners with notice of the recommendation. APAC held a hearing on the matter on July 7, 2017 and provided notice to the landowners. Upon receiving the Board approved notice of nonrenewal, the Clerk of the Board is required to record the notice of nonrenewal. Upon recordation, the County's role related to the notice of nonrenewal is complete

Fiscal and Facilities Impacts:

Budgeted: Yes

The total estimated cost to process this agricultural preserve non-renewal contract is approximately \$3,000.00. This is a county-initiated case, thus no processing fees were collected. Processing for this project is budgeted in the Permitting Budget Program on page D-272 of the FY 2018-2019 budget.

Case No. 18AGP-00000-00024 Hearing Date: December 11, 2018

Page 3 of 16

Special Instructions:

Clerk of the Board shall distribute copies of the recorded non-renewal contract (with legal description and vicinity map) and Minute Order, as follows:

- David Villalobos, Planning and Development Department, Hearing Support
- Amber Long, Planning and Development Department
- Assessor's Office
- Surveyor's Office
- Clerk Recorder's Office
- Owner: Investors of America, C/O James F. Dierberg, 39 Glen Eagles, St. Louis, MO 63124

Attachments:

- 1. County-Initiated Application for Non-Renewal
- 2. Approved Legal Description
- 3. Vicinity Map
- 4. Excerpt from July 7, 2017 APAC Minutes

Authored by:

Amber Long, Planner, (805) 934-6587 Development Review Division, Planning and Development Department Investors of America Notice of Nonrenewal Agricultural Preserve Contract Case No. 18AGP-00000-00024

Hearing Date: December 11, 2018

Page 4 of 16

ATTACHMENT 1: COUNTY-INITIATED APPLICATION FOR NON-RENEWAL

anta Barbara County A	gricultural F	Preserve Applicat	tion			Pag
				& DEVELOP? APPLICAT		
SITE ADDRESS: Hwy	246 and Dru	m Canyon Road	210			
ASSESSOR PARCEL	NUMBER: 0	99-170-048 and	099-170-055			
PARCEL SIZE (acres/s	q.ft.): Gros	s 170.27 acres			Net	
ZONING: AG-II-100						
COMPREHENSIVE/CO						
Are there previous perr	nits/applicat	ions? ⊠no □ye	es numbers: _			
			(inc	lude permit#	& lot # if tract)	
Did you have a pre-app	lication?	⊠no □yes if	yes, who was t	he planner?_		
Are there previous env	ronmental (CEQA) documen	ts? ⊠no □ye	s numbers: _		
Project description sun	mary: Cour	ty initiated nonre	newal of contra	ct 17AGP-00	000-00026	
	100 - 100 - 100 - 10 - 10 - 10 - 10 - 1		111 1 111/1	Dhone:		FAX:
 Financially Responsible (For this p 	sible Perso	·n		Prilone	All the second second second	FAX:
Mailing Address:				Zip		
2. Owner: Investors of	et	City	State	حاب	FAX	(4)
 Owner: <u>Investors of</u> Mailing Address: 39 	Glen Eagle	s. St. Louis, MO	33124 E-mail:			
	TOTAL TO THE PARTY OF THE PARTY OF	O:1	Stata	/ 10)		EAY.
3. Agent:				Phone: E-n	nail:	FAX:
Mailing Address: Stre	et	City	State	Zip	12011	
4. Arch./Designer:		15		Phone:	Sto	FAX: ite/Reg Lic#
Mailing Address:		211	Chala	Zin		
6 Engineer/Surveyor	. Sueet	Olig		_Phone:		FAX: ite/Reg Lic#
Mailing Address:	***************************************					ite/Reg Lic#
Telmo - Metaleoni Mari Selfes on Ivis	Street	City	State	Phone:		FAX: e/Rea Lic#
6. Contractor: Mailing Address:				_ r nonc	Stat	e/Reg Lic#
Maining Address	Street	City	State	Zi	р	
hereby certify to the	e best of n true and c	ny knowledge, omplete.	the information	on contained	aTrus	ication and all attached
Signature	•		******			******
********	******	*****	MINIMULICE OF	JI V		
Case Numbe Supervisoria Applicable Z Project Plan. DRUM CANY	OF AMERICA	0-00024 ELIGIBILITY CO 10/5/18	Submittel I Receipt Nur	Oate: nber: · Processing		
Zoning Desi, LOMPOC		099-170-048	Comp.Plan	Designation	The same of the same of the same	

Case No. 18AGP-00000-00024 Hearing Date: December 11, 2018

Page 5 of 16

Santa Barbara County Agricultural Preserve Application

Page 2

ASSESSOR'S DESCRIPTION OF PROPERTY Assessor's Parcel No. 099-170-048

TheTax Code Area No.	Book – Page - Parcel	Acreage	Assessed Value Land Only
072-003	Bk 2 - Pg 37-38	136.35	\$1,299,496

(NOTE: Only latest Assessor's Map; do not substitute others.)

STATUS OF OWNERSHIP (check box):
 Fee___; Probate___; Trust___; Escrow
Other:

LAND TENURE (check): Owner-operated__; Rented__; Leased__; Sharecropped___; Other_
The following section must be filled out completely and accurately. Please do not leave any of the boxes blank. If there are no crops or acreage in a particular land class, then indicate that by writing in NONE.

Attach copy of Current Assessor's Map showing proposed Preserve Boundaries

PRESENT LAND USE, CLASS, AND ACREAGE

Land Class	Crop or Use	Soil Class, Rating, or Income/acre	Acreage
PRIME Farmland	vineyards		S45
10		Total Prime Land Acreage	
NONPRIME Farmland Rangeland	vineyards		~70
		Total Nonprime Acreage	
NONFARM and/or Open Space and/or Recreation (This includes all structures. Please indicate what kinds of structures exist on the property.)		Total NonFarm Acreage	

Total Acreage in Preserve

136.35

Case No. 18AGP-00000-00024 Hearing Date: December 11, 2018

Page 6 of 16

Santa Barbara County Agricultural Preserve Application

Page 2

ASSESSOR'S DESCRIPTION OF PROPERTY Assessor's Parcel No. 099-210-055

rcel Acreage Land Only
98.7 \$915,616

STATUS OF OWNERSHIP (check box):
 Fee___; Probate___; Trust___; Escrow
Other:

LAND TENURE (check): Owner-operated__; Rented__; Leased__; Sharecropped___; Other_

The following section must be filled out completely and accurately. Please do not leave any of the boxes blank. If there are no crops or acreage in a particular land class, then indicate that by writing in NONE.

Attach copy of Current Assessor's Map showing proposed Preserve Boundaries

(NOTE: Only latest Assessor's Map; do not substitute others.)

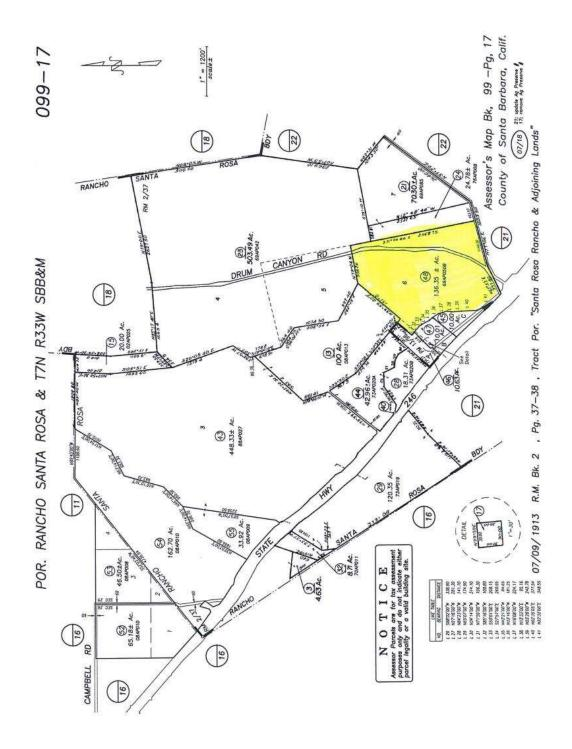
PRESENT LAND USE, CLASS, AND ACREAGE

Land Class	Crop or Use	Soil Class, Rating, or Income/acre	Acreage
PRIME Farmland	vinlyards	Total Prime Land Agreege	~10
NONPRIME Farmland Rangeland	grazing	Total Prime Land Acreage Total Nonprime Acreage	~88
NONFARM and/or Open Space and/or Recreation (This includes all structures. Please indicate what kinds of structures exist on the property.)		Total NonFarm Acreage	

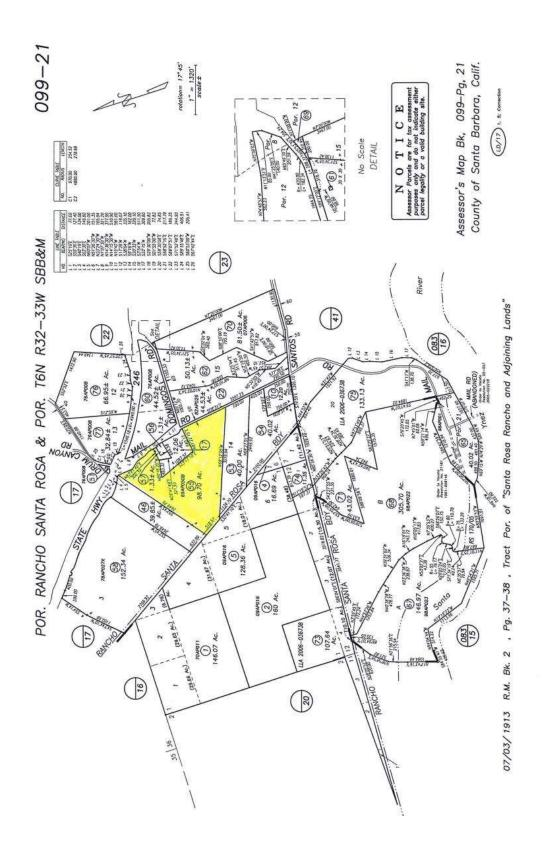
Total Acreage in Preserve

98.7

Page 7 of 16



Page 8 of 16



Case No. 18AGP-00000-00024 Hearing Date: December 11, 2018

Page 9 of 16

ATTACHMENT 2: APPROVED LEGAL DESCRIPTION

County of Santa Barbara Public Works Department

Office of the County Surveyor 123 E. Anapamu Street

Santa Barbara, California 93101 805/568-3020 FAX 805/568-3318

Aleksandar Jevremovic, County Surveyor



TRANSMITTAL

|--|

ADDRESS/DEPARTMENT: Planning and Development

FROM: Aleksandar Jevremovic, County Surveyor

PHONE: 3012

DATE: 11/6/2018

SUBJECT: 18AGP-00000-00024

> Investors of America County Initiated Ag Preserve Non-Renewal APN: 099-210-055 and portion of 099-170-048

QTY	DESCRIPTION
1	Approved Legal Description with exhibit map

ACTION:			
	As Requested		
	For Your Use		
u			
	Approved as Noted For Review and Comment		

Case No. 18AGP-00000-00024 Hearing Date: December 11, 2018

Page 10 of 16

Investors of America Agricultural Preserve County Initiated Non-Renewal No. 18 AGP-00000-00024

Legal Description

APN: Portion of 099-170-048 and all of 099-210-055

Parcel One:

Lot six (6) of a portion of the Rancho Santa Rosa and adjoining lands, in the County of Santa Barbara, State of California, as shown upon Sheet No. 1 of a map thereof recorded July 9, 1913, in Book 2, Pages 37 and 38 of Maps and Surveys, records of said County.

Also excepting therefrom that portion thereof described in the deed from Manuel P. Domingos et ux., to James F. Churchill, et ux., dated February 10, 1945, and recorded March 28, 1945, as Instrument No. 3362 in Book 649, Page 22 of Official Records, records of said County.

Also excepting therefrom that portion thereof described in the deed from Manuel P. Domingos, et ux., to James F. Churchill, et ux., dated April 19, 1946, and recorded January 10, 1947, as Instrument No. 472 in Book 718, Page 168 of Official Records, records of said County.

Parcel Two:

Lot fourteen (14) of the Santa Rosa Rancho, in the County of Sana Barbara, State of California, according to the map of a portion of said Rancho recorded in Book 2, pages 37 and 38 of Maps and Surveys, Records of said County.

Excepting therefrom that portion thereof described in the deed to the Santa Rosa School District, recorded in Book 70, page 241 of Deeds, Records of said County.

Also Excepting that portion thereof described as follows:

Beginning at a point on the course in the westerly line of State Highway 150 having a length of 477.64 feet and a bearing of North 13° 05' 30" West, distant South 13° 05' 30" East, 92.25 feet from the northwest extremity of said course; thence South 76° 09' 30" West, 444.58 feet; thence North 6° 41' 48" East, 321.93 feet; thence North 80° 18' 20" West, 483.32 feet; thence South 23° 17' 10" East, 1087.57 feet; thence North 81° 22' 15" East, 640.17 feet to the westerly line of Mail Road; thence along said westerly line, North 8° 40' 00" West, 62.50 feet; thence North 16° 49' 00" West, 45.00 feet to the beginning of a non-tangent curve concave to the northeast having a radius of 225 feet in the westerly line of said State Highway 150; thence northerly along said

Case No. 18AGP-00000-00024 Hearing Date: December 11, 2018

Page 11 of 16

curve an arc distance of 155.41 feet; thence tangent to said curve, North 13° 05' 30" West, 385.39 feet to the point of beginning.

Also Excepting that portion thereof described as follows:

Beginning at the most easterly corner of said Lot 14, thence North 79° 59' West along the southerly line of said Lot, 47.46 feet to the true point of beginning; thence continuing along said southerly line North 79° 59' West, 750.00 feet; thence North 8° 31' West parallel with the easterly line of said Lot, 750.00; thence South 79° 59' East parallel with the southerly line of said Lot, 750.00 feet to the westerly line of a 50-foot right-of-way recorded in Book 65, Page 243 of Deeds, recorded October 4th, 1898; thence South 8° 31' East along said westerly line 750.00 feet to the true point of beginning.

Also Excepting that portion thereof described as follows:

Beginning at a point in the curved westerly line of State Highway 150, said curve being concave northeasterly having a radius of 5,065.00 feet, distance northwesterly thereon an arc distance of 117.28 feet from the southeasterly extremity of said curve; thence South 76° 09' 30" West, 206.70 feet; thence South 13° 50' 30" East, 210.00 feet; thence South 76° 09' 30" West, 201.96 feet; thence North 6° 41' 48" East, 321.93 feet; thence North 83° 41' 40" East, 300.39 feet to said curved westerly line of State Highway 150; thence southeasterly along said curve an arc distance of 52.06 feet to the true point of beginning.

Also Excepting that portion thereof described as follows:

Beginning at the most westerly corner of said Lot 14, thence 1st South 32° 41 10" East, 637.89 feet along the southwesterly line of said Lot 14 to a point; thence, 2nd North 52° 45' East, 2886.37 feet parallel to the northwesterly line of said Lot 14 to a point on the easterly line of said Lot 14; thence along the Easterly line of said Lot 14 by the following five (5) courses and distances; thence 3rd, North 60° 07' West 189.69 feet to a point; thence, 4th, North 62° 30' West, 146.80 feet to a point; thence 5th, North 48° 19' West, 134.00 feet to a point; thence, 6th, North 55° 36' West, 127.40 feet to a point; thence, 7th, North 25° 10' West, 77.60 feet to the most northerly corner of said Lot 14; thence, 8th, South 52° 45' West, 2649.70 feet along the northwesterly line of said Lot 14 to the point of beginning, and containing 40.00 acres of land.

Also Excepting that portion thereof described as follows:

Beginning at a 1 ½" pipe at the southeast corner of a parcel of land described in Book 1705 on Page 132 of Official Records, Records of said County, as shown more fully in Record of Survey,

Case No. 18AGP-00000-00024 Hearing Date: December 11, 2018

Page 12 of 16

Book 84, on Page 2; thence North 79° 59 00" West, 750.00 feet to a 1 ½" pipe, being the southwest corner of the above mentioned parcel and the TRUE POINT OF BEGINNING; thence continuing on a projection of the last mentioned course North 79° 59' 00" West, 598.28 feet to a 1½" pipe on the westerly boundary line of Lot 14 of the Santa Rosa Rancho; thence along the westerly boundary line, North 32° 45' 26" West, 2102.00 feet to a ½" pipe; thence leaving said boundary line South 69° 27' 01" East, 2449.92 feet to a ½" pipe in the westerly right of way of Mail Road, a 50-foot road; thence along said westerly right of way South 8° 31' 00" East, 405.00 feet to a 1½" pipe, being the northeasterly corner of the parcel of land described in said Book 1705, on Page 132 of Official Records; thence along the northerly property line of said Parcel North 79° 59 00" West, 750.00 feet to a 1½" pipe, being the northwesterly corner of the above mentioned parcel, thence South 8° 31' 00" East, 750.00 feet to a 1½" pipe, being the southwesterly corner of the above mentioned parcel, and the TRUE POINT OF BEGINNING.

Also Excepting that portion thereof described as follows:

Beginning at a ½" pipe at the northwesterly corner of a 40.02-acre parcel of land recorded in Records of Survey in Book 84, on Page 2, in the office of the County Recorder of said County; thence, along the northerly property line of said 40.02-acre parcel, South 69° 27' 01" East 2449.92 feet to ½" pipe on the westerly right of way of Mail Road, said ½" pipe being the northeasterly corner of said 40.02-acre parcel; thence, along the westerly right of way of Mail Road, North 8° 31' 00" West 700.00 feet to a ½" pipe; thence, leaving said right of way, North 68° 12' 05" West 3019.94 feet to a ½" pipe on the westerly boundary line of Lot 14; thence, along said boundary line, South 32° 45' 26" East 1134.10 feet to the point of beginning, containing 40 acres, more or less, as more fully shown in Book 84 on Page 34 of Records of Survey, Records of said County.

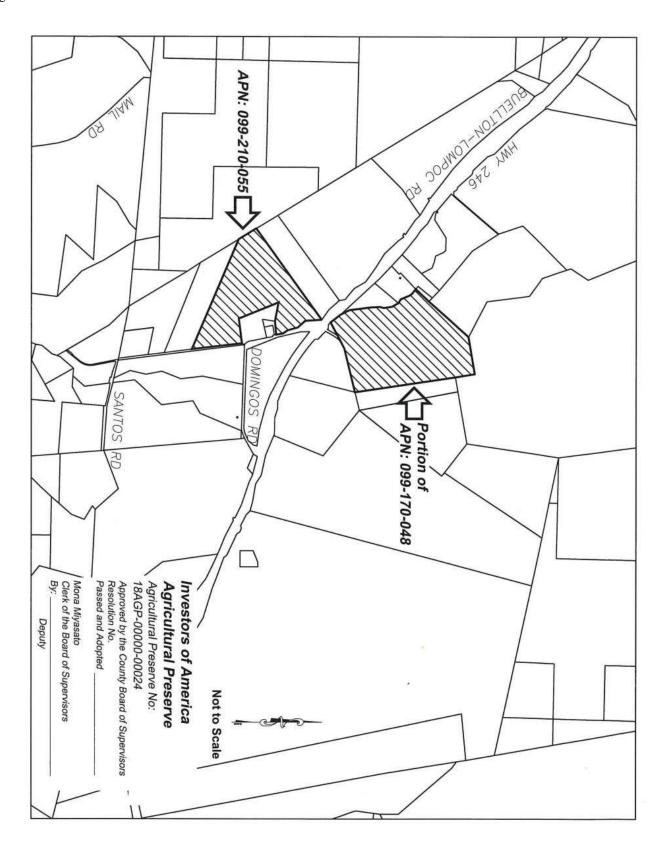
APPROVED AS TO FORM AND SURVEY CONTENT

ALEKSANDAR JEVREMOYC COUNTY SURVEYOR LICENSE EXP. 12 13 1 2 01 9 PLS 8378 COR

Investors of America Notice of Nonrenewal Agricultural Preserve Contract Case No. 18AGP-00000-00024

Hearing Date: December 11, 2018

Page 13 of 16

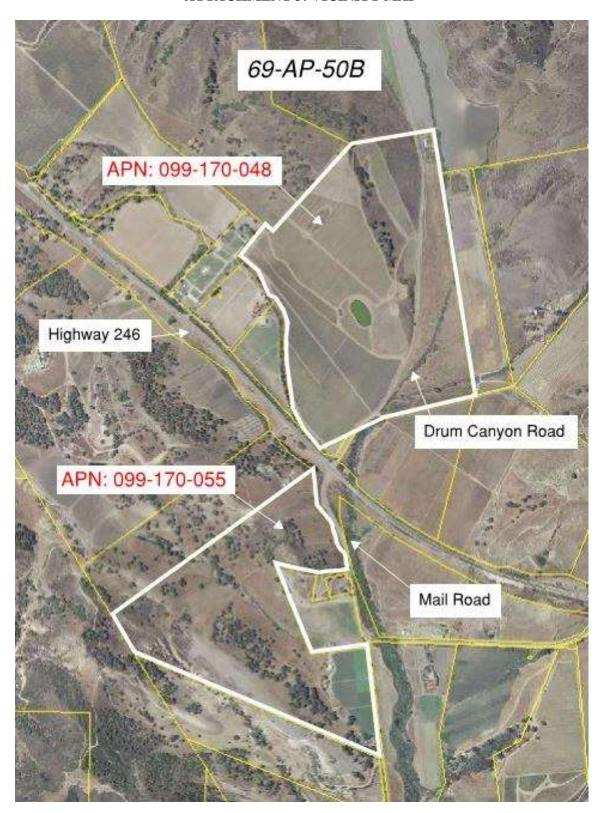


Investors of America Notice of Nonrenewal Agricultural Preserve Contract Case No. 18AGP-00000-00024

Hearing Date: December 11, 2018

Page 14 of 16

ATTACHMENT 3: VICINITY MAP



Page 15 of 16

ATTACHMENT 4: EXCERPT FROM JULY 6, 2018 APAC MINUTES



COUNTY OF SANTA BARBARA

AGRICULTURAL PRESERVE ADVISORY COMMITTEE APPROVED MINUTES MEETING OF JULY 7, 2017 9:00 A.M.

The regular meeting of the Agricultural Preserve Advisory Committee was called to order by Debbie Trupe 9:00 A.M. in the Santa Barbara County Planning and Development, Third Floor Conference Room, 123 E. Anapamu Street, Santa Barbara, CA 93101.

COMMITTEE MEMBERS	PRESENT:
Debbie Trupe, Agricultural Commissioner	×
Sergio Ricardo, Assessor's Office	8
David Lackie, Planning and Development	×
Aleks Jevremovic, County Surveyor	
Royce Larsen, U.C Cooperative Extension .	×

STAFF MEMBERS
Michelle Montez, Deputy County Counsel
Sharon Foster, Planning & Development

NUMBER OF INTERESTED PERSONS:

ADMINISTRATIVE AGENDA:

- I. MEETING CALLED TO ORDER: by Chair, Debbie Trupe
- II. PUBLIC COMMENTS: None
- III. MINUTES: The Minutes of June 2, 2017, were considered as follows:
 - ACTION: Trupe moved, seconded by Ricardo, and carried by a vote of 3-0-1 (Jevremovic absent, Larsen abstained) to approve the Minutes of June 2, 2017 as amended.

IV. CONTINUED ITEMS:

1. 69-AP-50B Investors of America Eligibility Lompoc
No Planner

Consider the ongoing eligibility of agricultural contract 69-AP-050B, owned by Investors of America (James Dierberg) as an agricultural preserve and its consistency with the Uniform Rules and any enforcement actions pursuant to Uniform Rule 6. The property is 136.37 acres identified as Assessor's Parcel Numbers 099-170-017 and 048, zoned AG-II-100 with an AC Comprehensive Plan designation located at 1221 Drum Canyon in the Lompoc area, Fourth Supervisorial District.

Trupe moved, seconded by Ricardo and carried by a vote of 4-0 (Jevremovic absent) to recommend to the Board of Supervisors that parcel numbers 099-170-

Case No. 18AGP-00000-00024 Hearing Date: December 11, 2018

Page 16 of 16

AGRICULTURAL PRESERVE ADVISORY COMMITTEE APPROVED MINUTES Meeting of July 7, 2017 Page 2

017 and 099-170-048, Investors of America, be placed in non-renewal due to failure of the owner to obtain a replacement contract.

76-AP-008

de Bruin Replacement Contract

Lompoc

16AGP-00000-00026

Gwen von Klan, Planner (805) 934-6269

Consider the request of Don Poppe agent for the owner, Johannes & Nadine de Bruin, of Case No. 16AGP-00000-00026 regarding a replacement contract for 76-AP-008 and its consistency with the Uniform Rules and consider ongoing eligibility of the property as an agricultural preserve consistent with the Uniform Rules and any enforcement actions pursuant to Uniform Rule 6. The property is 26.36 acres identified as Assessor's Parcel Number 099-210-060 (portion of), zoned AG-II-100 with an AC Comprehensive Plan designation located at the intersection of Mail Road and Highway 246 in the Lompoc area, Third Supervisorial District (Continued from 1/12/17)

Lackie moved, seconded by Ricardo and carried by a vote of 4-0 (Jevremovic absent) to find the request for the replacement contract for Ag. Contract 76-AP-008 consistent with the Uniform Rules, specifically Uniform Rule 1-2.2.C.2.B1. Contingent upon prior recordation of the non-renewal for Ag. Contract 76-AP-008.

3. 76-AP-008

de Bruin Replacement Contract

Lompoc

16AGP-00000-00027

Gwen von Klan, Planner (805) 934-6269

Consider the request of Don Poppe agent for the owner, Johannes de Bruin, of Case No. 16AGP-00000-00027 regarding 76-AP-008 and its consistency with the Uniform Rules and consider ongoing eligibility of the property as an agricultural preserve consistent with the Uniform Rules and any enforcement actions pursuant to Uniform Rule 6. The property is 20.33 acres identified as Assessor's Parcel Number 099-210-060 (portion of) zoned AG-II-100 with an AC Comprehensive Plan designation located northeast of the intersection of Highway 246 and Mail Road in the Lompoc area, Third Supervisorial District. (Continued from 1/12/17)

Lackie moved, seconded by Ricardo and carried by a vote of 4-0 (Jevremovic absent) to continue the project to the August 11, 2017 APAC. The applicant is to return and provide information regarding commercial agricultural and allow the applicant to demonstrate its ongoing eligibility.

4. 76-AP-008

de Bruin Replacement Contract

Lompoc

16AGP-00000-00028

Gwen von Klan, Planner (805) 934-6269

Consider the request of Don Poppe agent for the owner, Johannes & Nadine de Bruin of Case No. 16AGP-00000-00028 regarding the replacement contract for 76-AP-008 and its consistency with the Uniform Rules and consider ongoing eligibility of the property as an agricultural preserve consistent with the Uniform Rules and any enforcement actions pursuant to Uniform Rule 6. The property is 24.98 acres identified as Assessor's Parcel Number 099-210-051 & 099-170-024, zoned AG-II-100 with an AC Comprehensive Plan designation located approximately 1,874 feet northeast of the intersection of Highway 246 & Drum Canyon Road the Lompoc area, Third Supervisorial District. (Continued from 1/12/17)

Lackie moved, seconded by Ricardo and carried by a vote of 4-0 (Jevremovic absent) to find the request consistent with the Uniform Rules specifically Uniform