## **BEAN BLOSSOM LOT X**

### APPEAL OF PLANNING COMMISSION DENIAL OF RESIDENCE

08APL-00000-00040, 08APL-00000-00041

Board of Supervisors December 1, 2009

## **SUBJECT PARCEL**



### **SUMMARY**

- Residence, Guest House, Driveway 18,944 Sq. Ft. Residence and Guest House 56,000 Cubic Yards Cut/Fill
- Hillside/Watershed and Visual Issues
  Excessive Grading, Alteration of Terrain
  Intrudes into Skyline
- BAR Issues

Excessive Grading Incompatible Landscaping

### **TIME LINE**

BAR Denial: September 12, 2008

P&D Denial: September 17, 2008

PC Denial: November 5, 2008

Facilitation: November 21, 2008

## **HILLSIDE/WATERSHED POLICIES**

### **Coastal Act Policy 30251:**

"... sited and designed to ... minimize the alteration of natural landforms ...."

#### **CLUP Policy 3-13:**

"... minimize cut and fill ..."

### **CLUP Policy 3-14:**

"... designed to fit site topography ... oriented so that grading ... kept to an absolute minimum ... Natural features, landforms ... shall be preserved to the maximum extent feasible ..."

### **VISUAL RESOURCES POLICY**

### **CLUP Policy 4-3:**

"... The height, scale, and design of structures shall be compatible with the character of the surrounding natural environment ... Structures shall be subordinate in subordinate in appearance to natural landforms; shall be designed to follow the natural contours ... and <u>shall be sited so as not to intrude</u> into the skyline as seen from public viewing places."

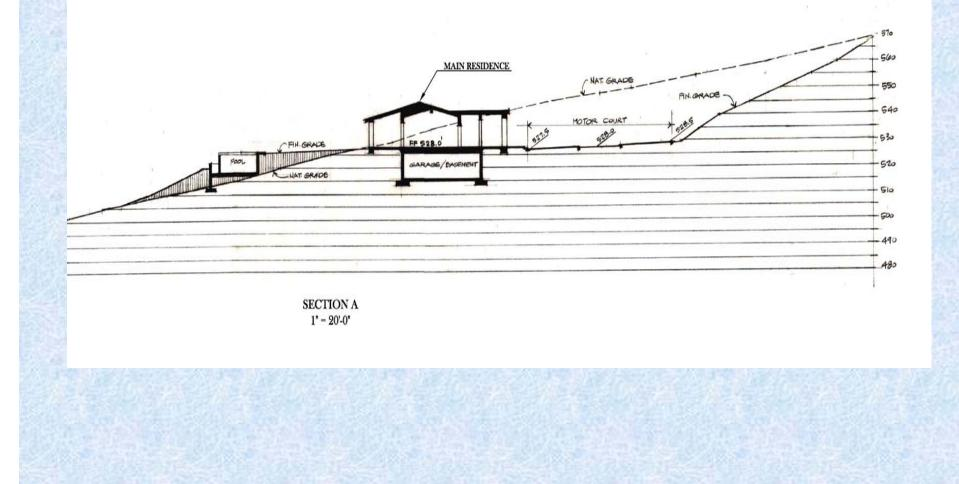
### HILLSIDE/WATERSHED ISSUES SITE PLAN



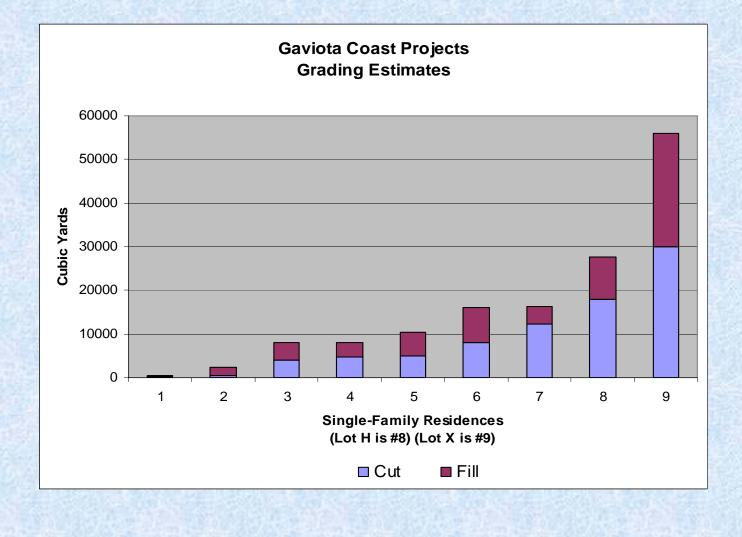
## HILLSIDE/WATERSHED ISSUES BUILDING ELEVATIONS



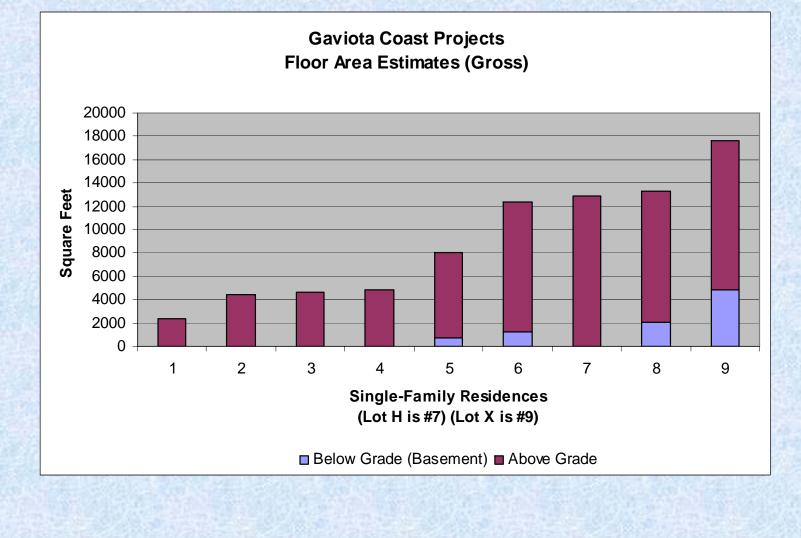
## HILLSIDE/WATERSHED ISSUES SITE SECTIONS



# GRADING ESTIMATES



### GAVIOTA COAST PROJECTS FLOOR AREA ESTIMATES



### **VISUAL RESOURCES ISSUE**

- West Elevation Intrudes into Skyline
- Proposed Berm would Screen Residence
- Berm Inconsistent with Visual and Hillside/Watershed Policies
   Residence must be Sited so as not to intrude into Skyline

**Berm Requires Additional Grading** 

### **BAR REVIEW** GRADING POLICIES

### **Ridgeline Hillside Guideline (g):**

"Grading shall be minimized, in accordance with the Comprehensive Plan . . ."

### **BAR Finding (1):**

"... scale, and design ... shall be compatible with ... surrounding natural environment ... Structures ... shall be designed to follow natural contours ..."

### **BAR Finding (8):**

"Site layout, orientation, and location of structures . . . respecting . . . topography . . ."

### BAR REVIEW LANDSCAPING POLICY

**Ridgeline Hillside Guideline (f):** 

"Landscaping should be used to integrate the structure into the hillside, and shall be compatible with the adjacent vegetation."

### BAR REVIEW FINDINGS AND CONCLUSIONS

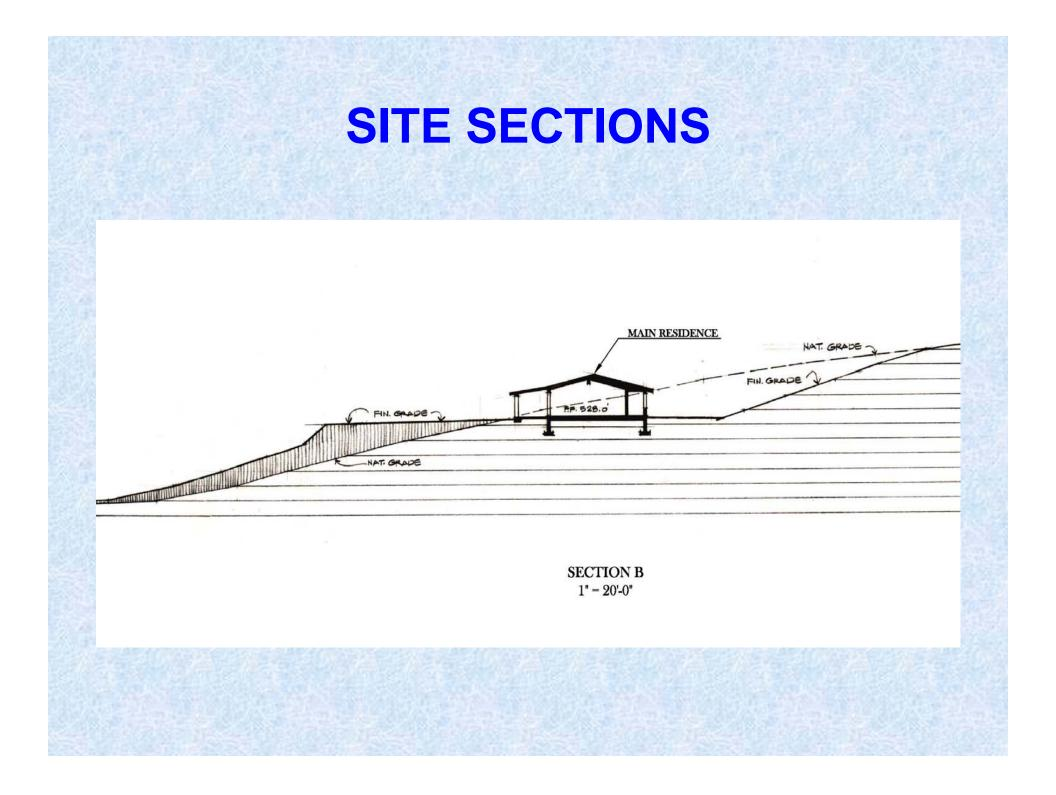
- Height, Scale, Architecture Appropriate
- Project does not Minimize Grading
- Landscaping out of Character

## RECOMMENDATION

- **1. Make Findings for Denial**
- 2. Determine Disapproval is Exempt from CEQA (§15270)
- 3. Deny the Appeals
- 4. Deny the Project

## EXTRA SLIDES





## **LANDSCAPE PLAN**

