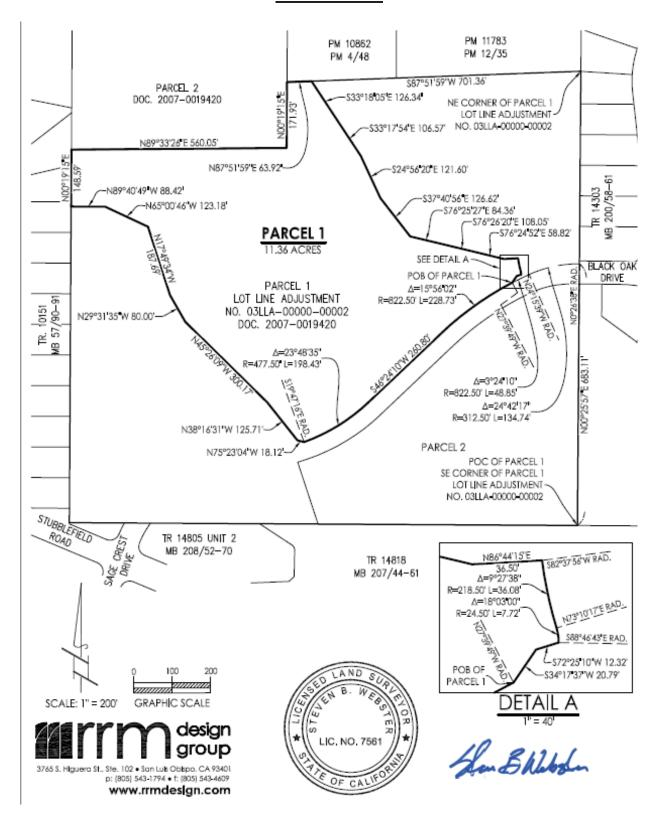
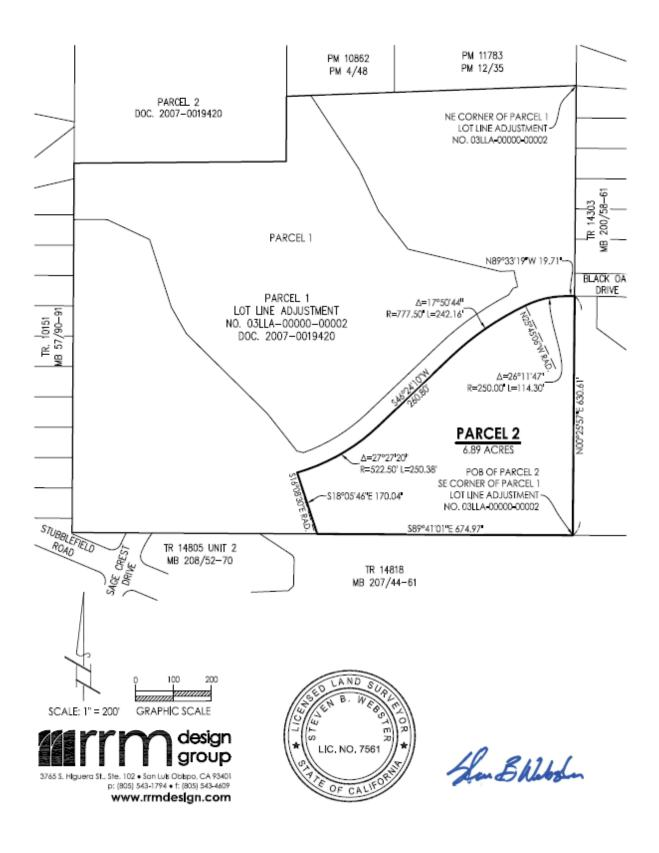
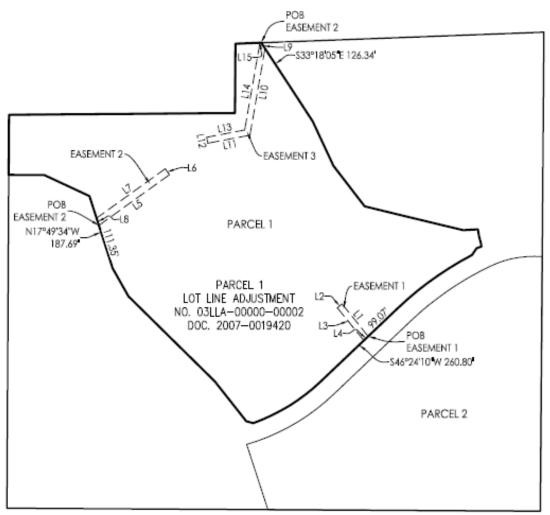
## ATTACHMENT 3: OTD EXHIBIT







LINE DATA			LINE DATA			UNE DATA		
LINE	DIRECTION	LENGTH	EΕ	DIRECTION	LENGTH	LINE	DIRECTION	LENGTH
L1	N38°59'00'W	102.96	L6	N35°41*52'W	18.00	L11	S79°16'28'W	106.10¹
L2	\$51°01'00"W	15.00°	L7	\$54°18'08 <b>"</b> W	209.67	L12	N10°43'32'W	15.00'
L3	\$38°59'00'E	104.17'	L8	\$17°49'34'E	18.91'	L13	N79°16'28"E	95.73
L4	N46°24'10'E	15.05°	L9	\$33°18'05'E	17.53	L14	N09°55'12"E	219.39
L5	N54°18'08'E	215.48'	L10	S09°55'12 <b>'</b> W	217.63	L15	N87°51'59"E	3.06







3765 S. Higuera St., Ste. 102 • San Lub Obbpo, CA 93401 p: (805) 543-1794 • f: (805) 543-4609

www.rrmdesign.com



